SR 1005 SECTION PTC PAOLI TRANSPORTATION CENTER HIGHWAY IMPROVEMENTS



MIRLENE SAINTVAL, PROJECT MANAGER, PENNDOT CHRIS STANFORD, SENIOR PROJECT MANAGER, MICHAEL BAKER INTERNATIONAL MICHAEL METRIK, SENIOR PROJECT MANAGER, ARROW LAND SOLUTIONS JANUARY 17, 2024



QUESTIONS?

Questions can be submitted by clicking on the Q&A feature located at the top of your screen


Please note the slide number in your question



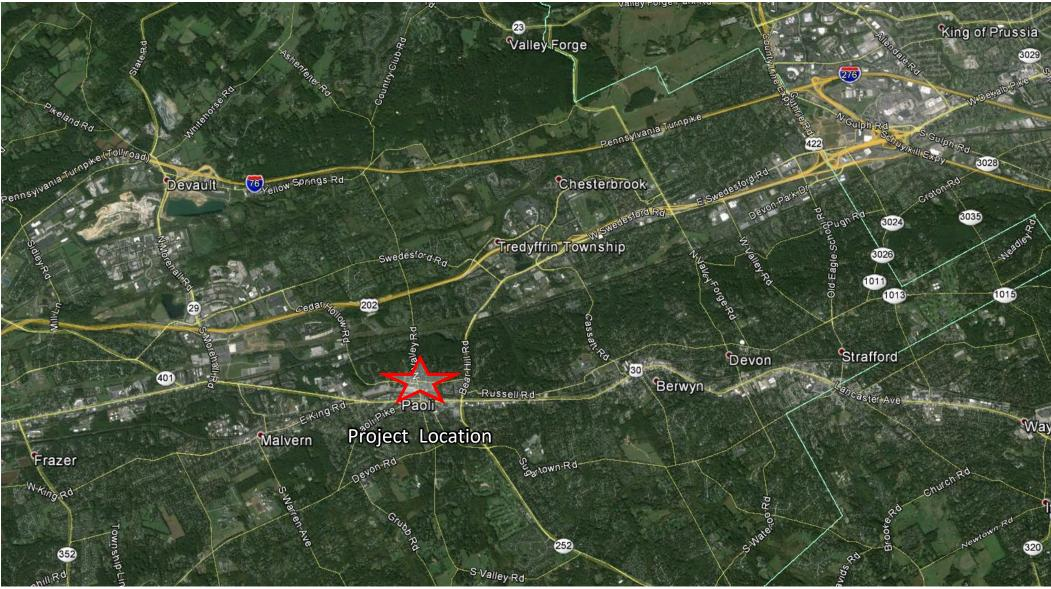
MEETING AGENDA

- Project Overview
- Project Purpose and Need
- Design Improvements
- Traffic Control During Construction
- Utility Coordination Update
- Construction Schedule
- Right-of-Way Update
- Amtrak Project Timeline





PROJECT OVERVIEW





PROJECT OVERVIEW - EXISTING



PROJECT PURPOSE AND NEED

- Improve North Valley Road Geometry
- Replace North Valley Road Bridge over Amtrak Railroad due to poor condition
- Improve alignment of East/West Central Avenue intersection
- Improve access to train station
- Reduce congestion around train station and nearby roadways
- Improve safety for motorists, pedestrians & bicyclists around train station





DESIGN IMPROVEMENTS

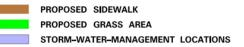
- Relocate North Valley Road to East of Train Station at Darby Road/Lancaster Avenue Int.
- New North Valley Rd. bridge over Railroad
- New Access Road into Amtrak/SEPTA Station from Lancaster Avenue
- Traffic Signal Improvements
- Single Lane Modern Roundabout at Central Avenue / North Valley Road
- Parking Lot improvements at Train Station





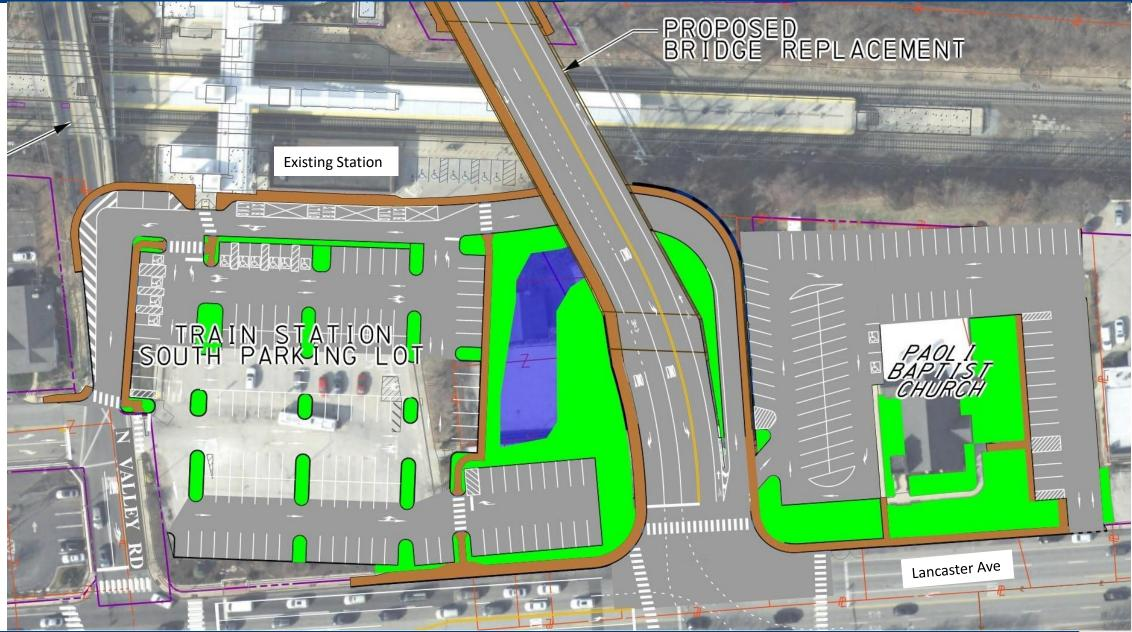
DESIGN IMPROVEMENTS



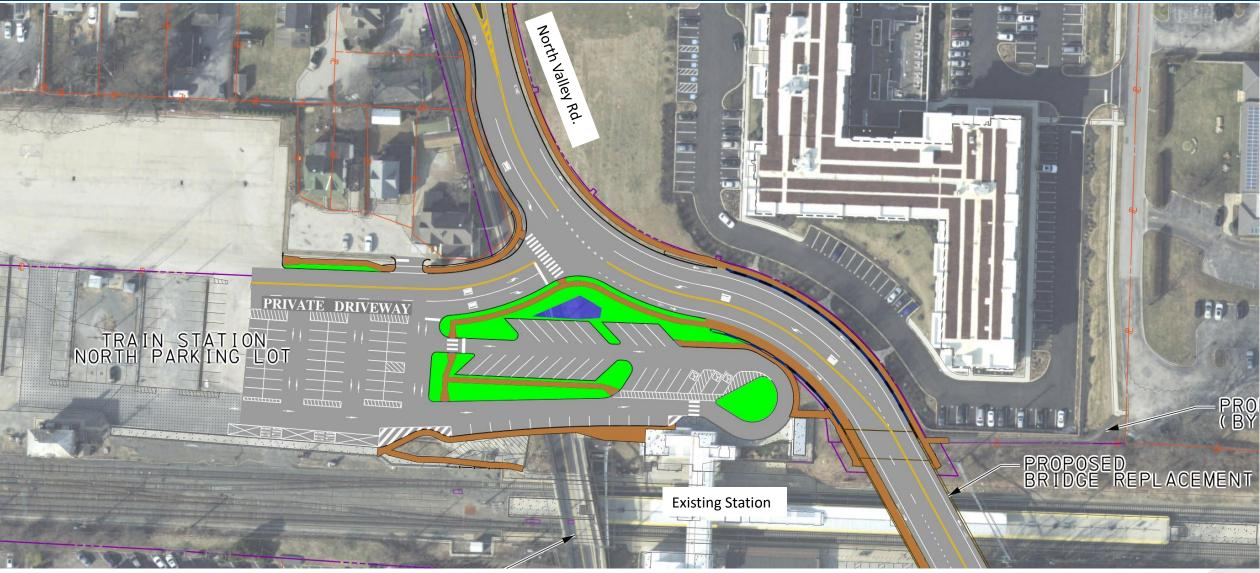




DESIGN IMPROVEMENTS – SOUTH LOT

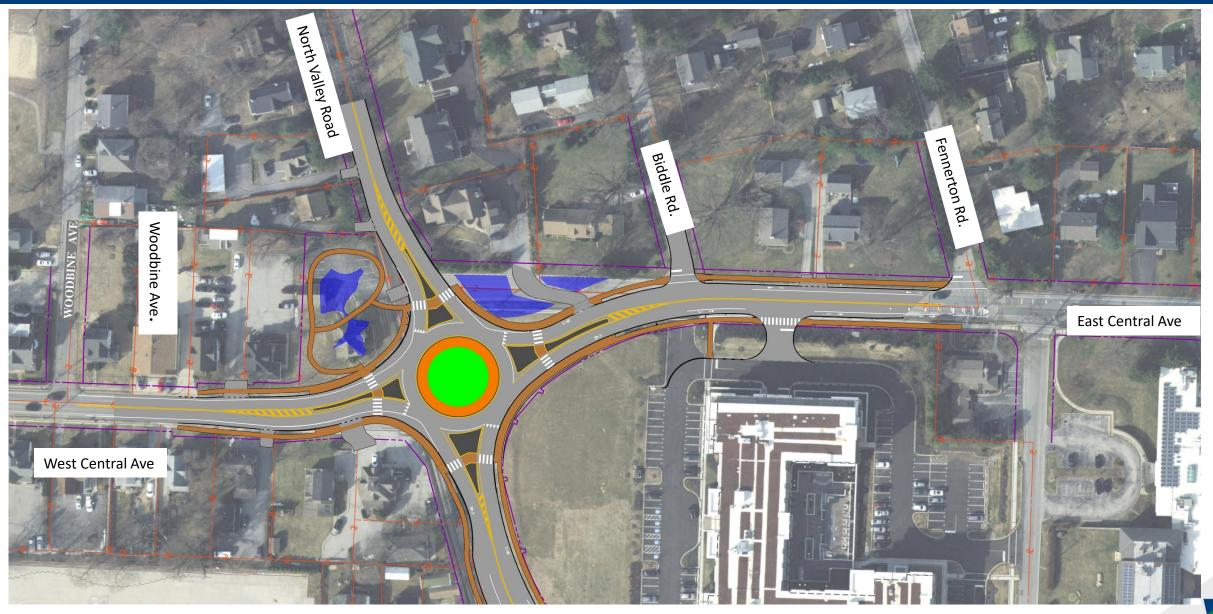


DESIGN IMPROVEMENTS-NORTH LOT





DESIGN IMPROVEMENTS-CENTRAL AVE

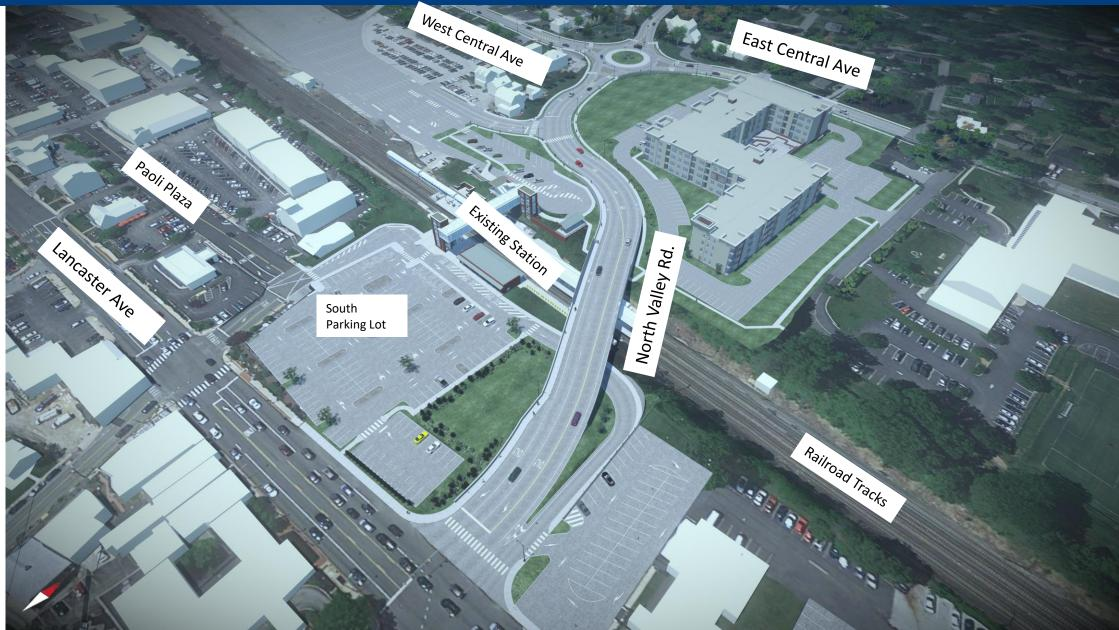


FLYOVER VIDEO





ARTISTIC RENDERING – OVERVIEW



ARTISTIC RENDERING – BRIDGE



ARTISTIC RENDERING – RETAINING WALL



ARTISTIC RENDERING – ROUNDABOUT





ARTISTIC RENDERING – ROUNDABOUT



ARTISTIC RENDERING – STORMWATER AREA



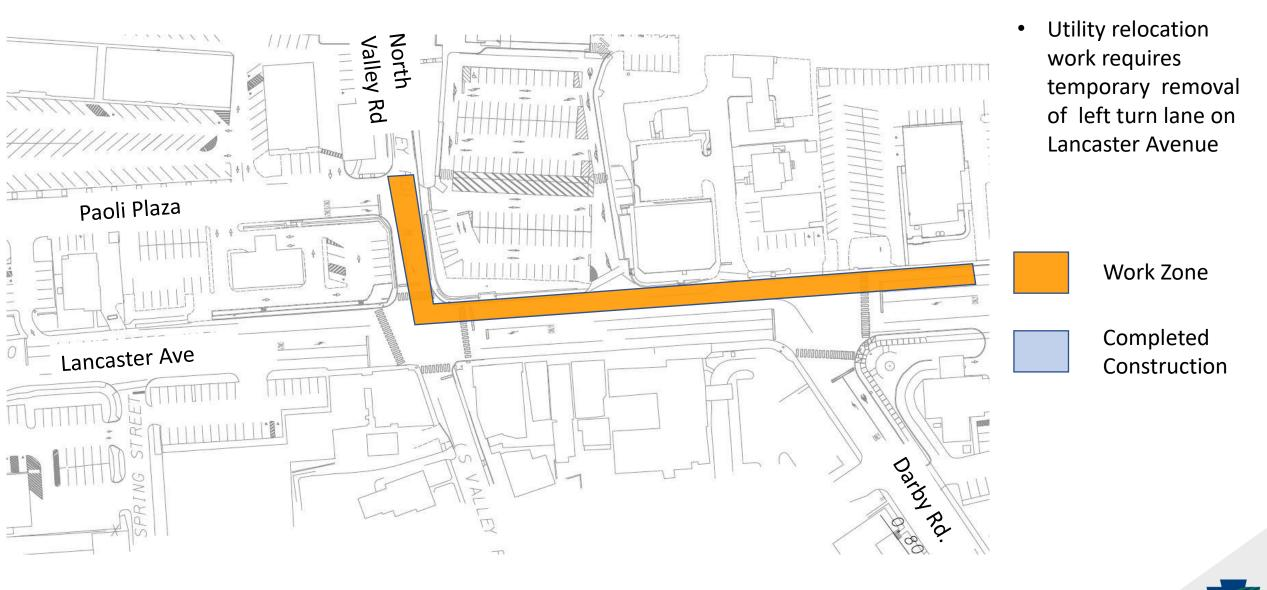
STORMWATER PERMITTING

NPDES Permit & Erosion and Sediment Control

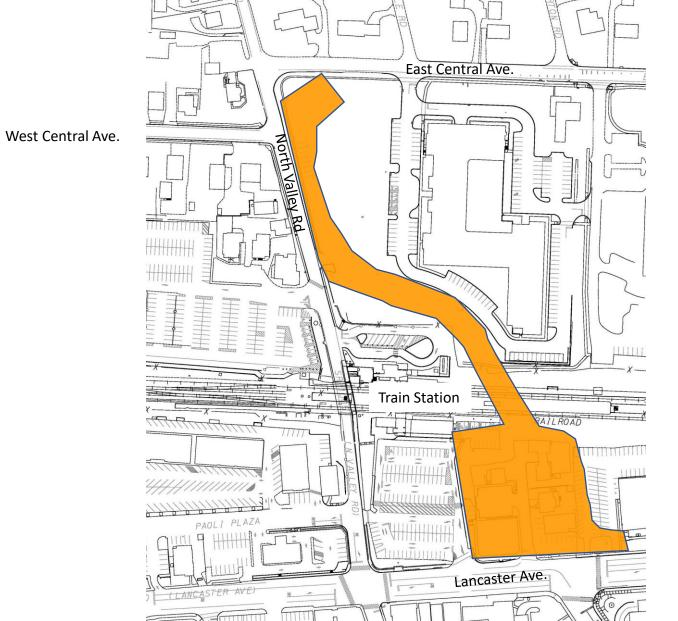
- Approved by CCCD and PADEP 7/15/21
- Stormwater Management coordinated with Township



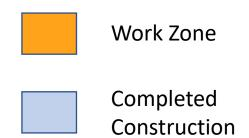
TRAFFIC CONTROL-PRE-STAGE 1



TRAFFIC CONTROL-STAGE 1A

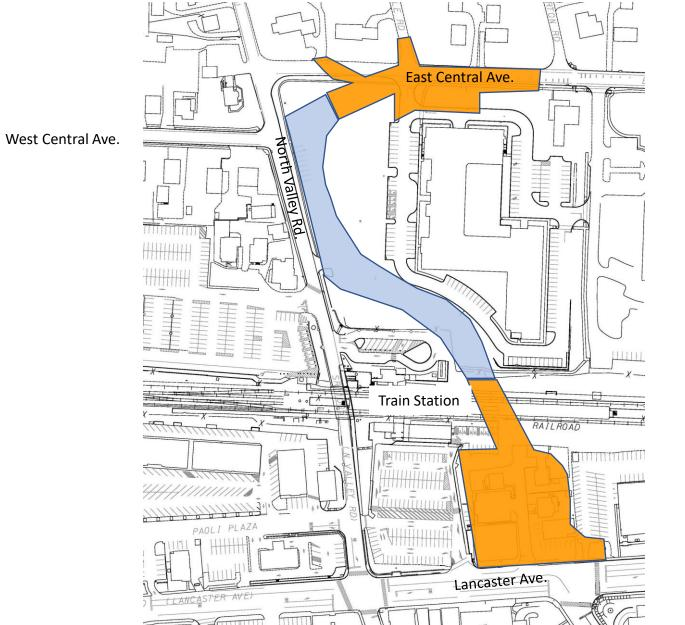


 Access to business and residential driveways to be maintained during construction.

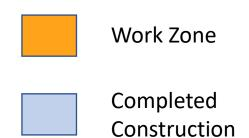




TRAFFIC CONTROL-STAGE 1B&1C

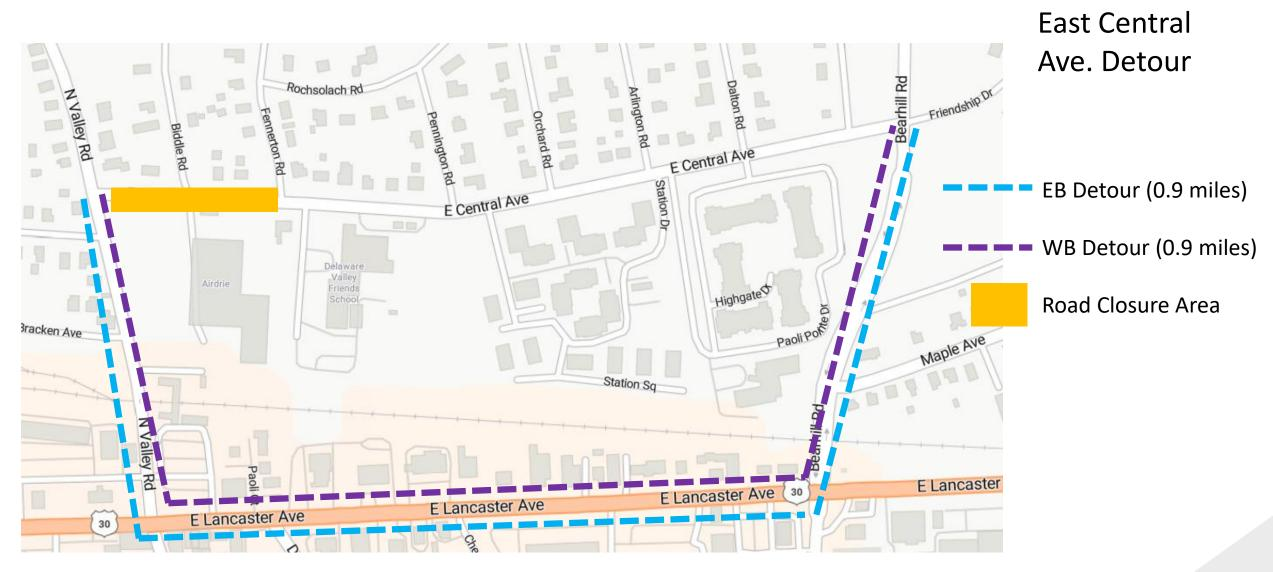


 Access to business and residential driveways to be maintained during construction.



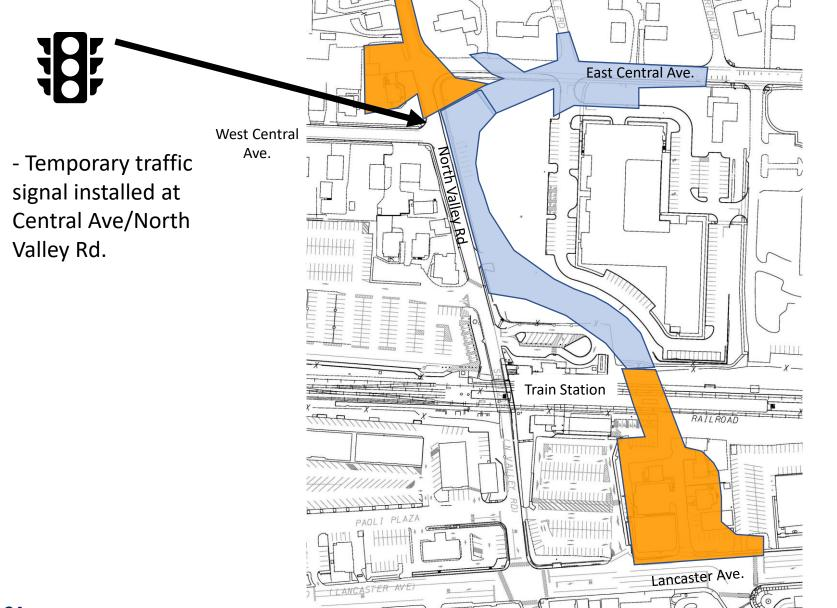


DETOUR





TRAFFIC CONTROL-STAGE 1D



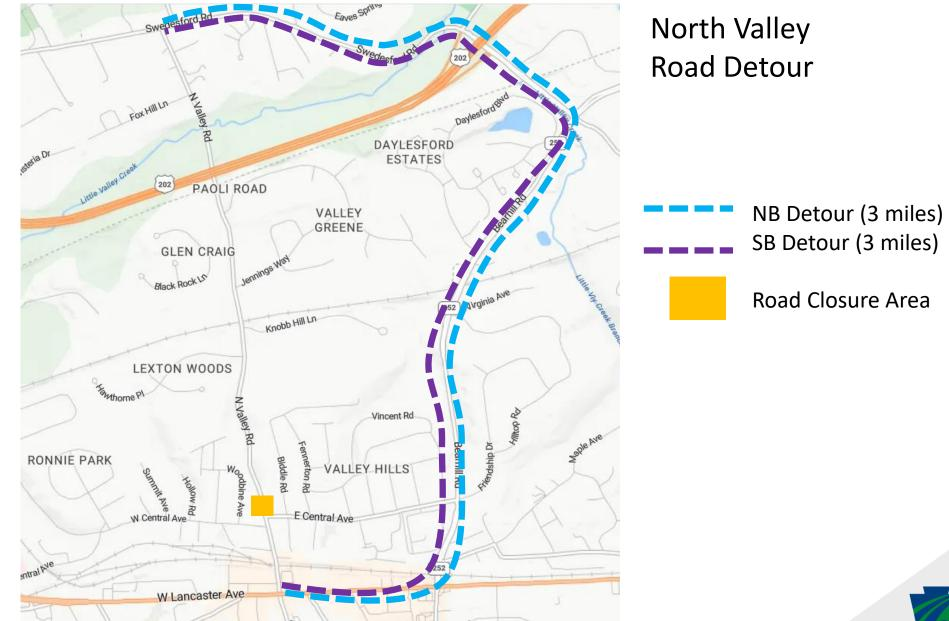
 Access to business and residential driveways to be maintained during construction.



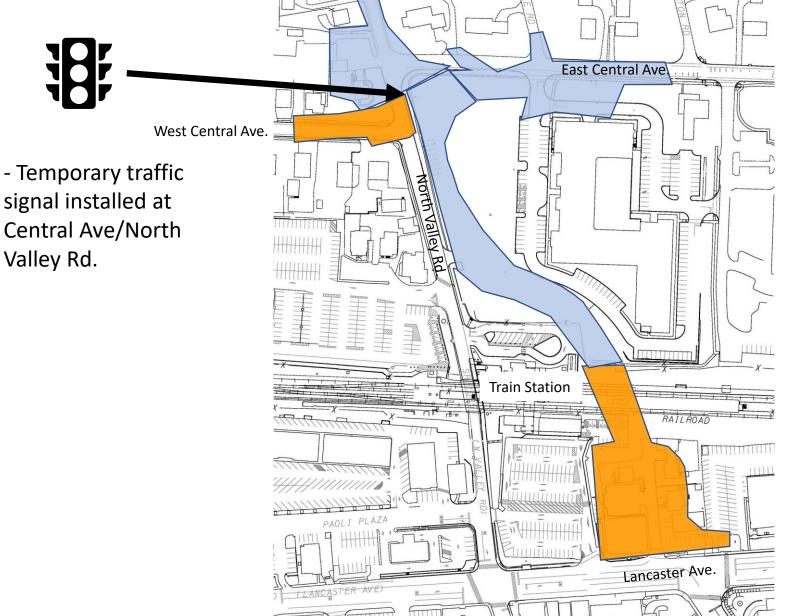




TRAFFIC CONTROL-DETOUR

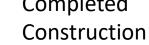


TRAFFIC CONTROL-STAGE 1E&1F



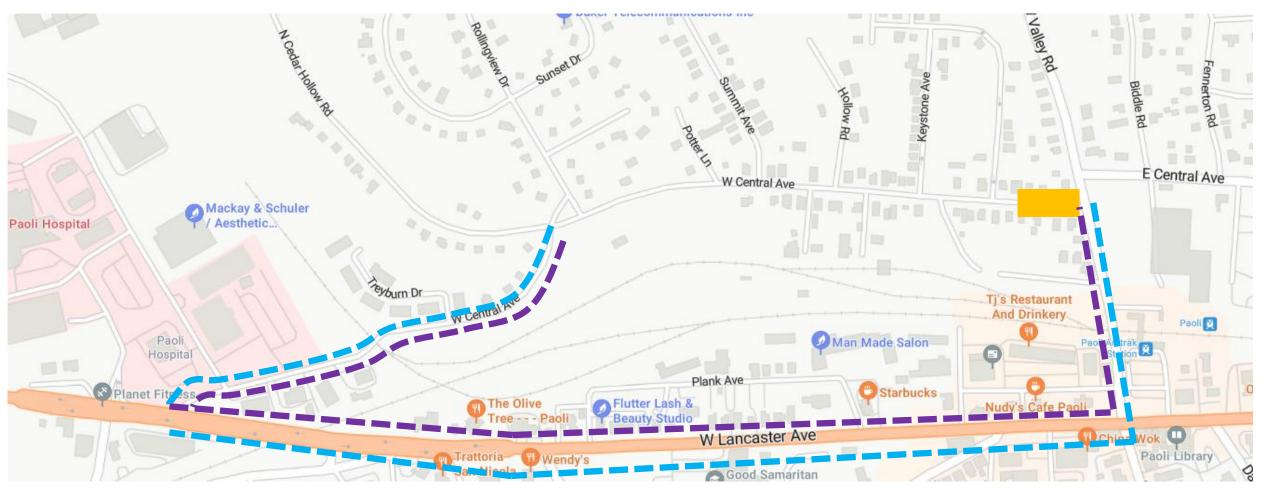
 Access to business and residential driveways to be maintained during construction.







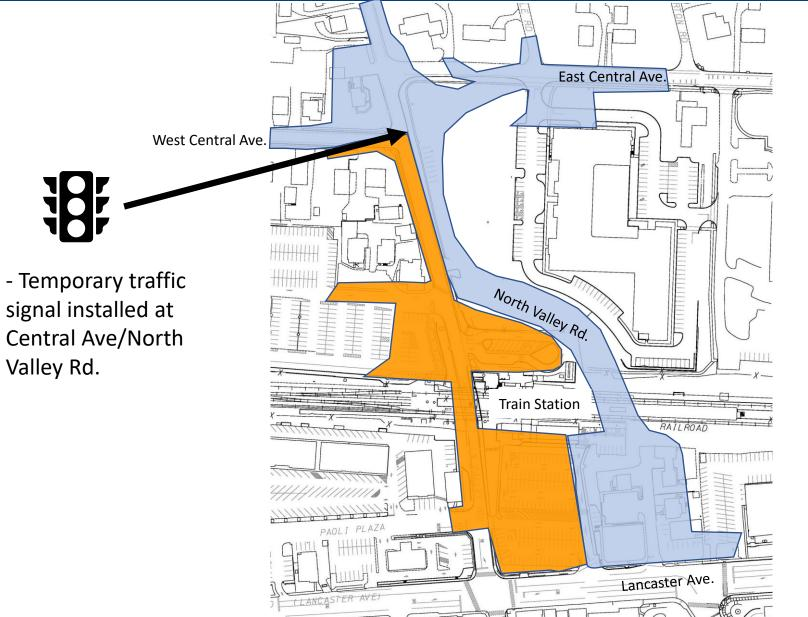
DETOUR



West Central Ave. Detour

EB Detour (1.3 miles)WB Detour (1.3 miles)Road Closure Area

TRAFFIC CONTROL-STAGE 2A&2B

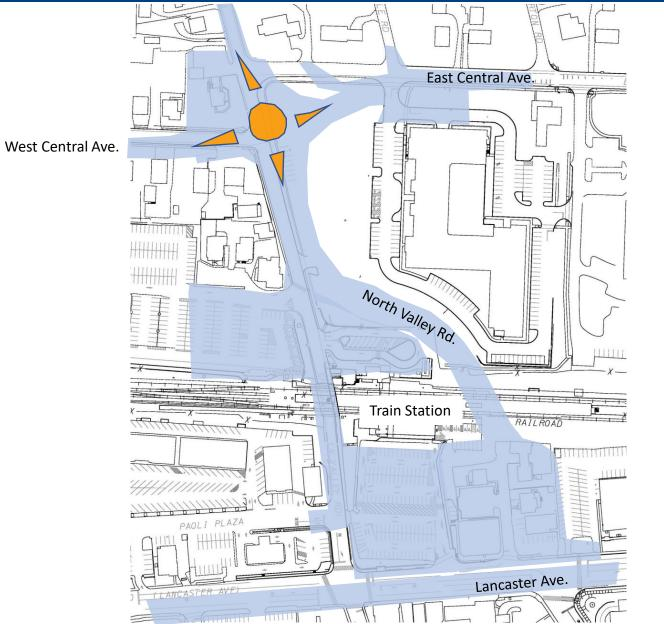


- Traffic switched to new bridge and roadway
- Existing Bridge removed
- Train station and parking remains open.

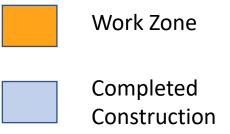




TRAFFIC CONTROL-STAGE 3&4



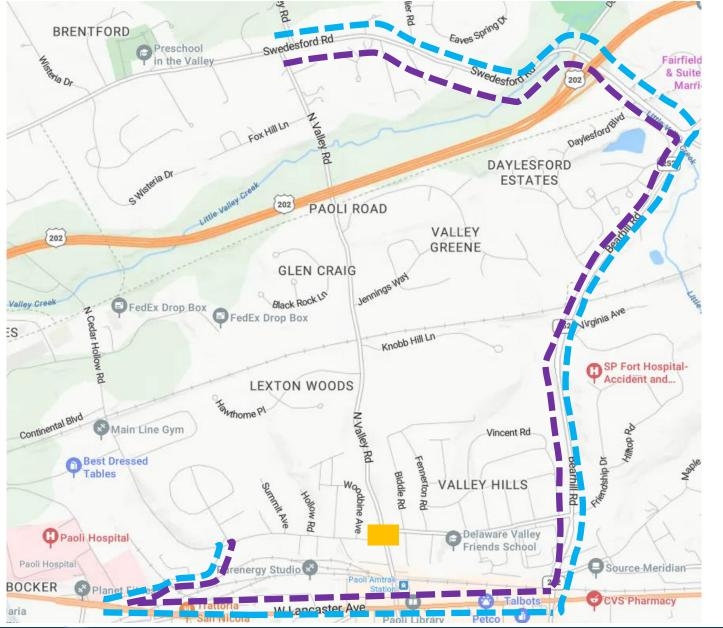
 Access to all residential driveways to be maintained during construction.



Stage 3 – Install islands at roundabout

Stage 4 – Final paving of all project areas

DETOUR



North Valley Rd./Central Ave Int. Detour

> EB Detour (4.1 miles) WB Detour (4.1 miles) Road Closure Area



CONSTRUCTION SCHEDULE

	Year 1			Year 2				Yea	ır 3	Year 4				
Construction Timeline														
Notice to Proceed														
Pre-stage 1														
Stage 1A														
Stage 1B 1C														
Detour														
Stage 1D														
Detour														
Stage 1E 1F														
Detour														
Stage 2A 2B														
Stage 3, 4														
Detour														
Work completion														



UTILITIES

- Utilities will relocate to new road
 location
- All new utilities will be underground
- All utilities to remain active until new ones are in place
- Short term outage possible for switch over
- Utility relocation coordination process on-going





AESTHETICS

Retaining Wall/Bridge Walls: - Ashlar stone pattern/color (example)



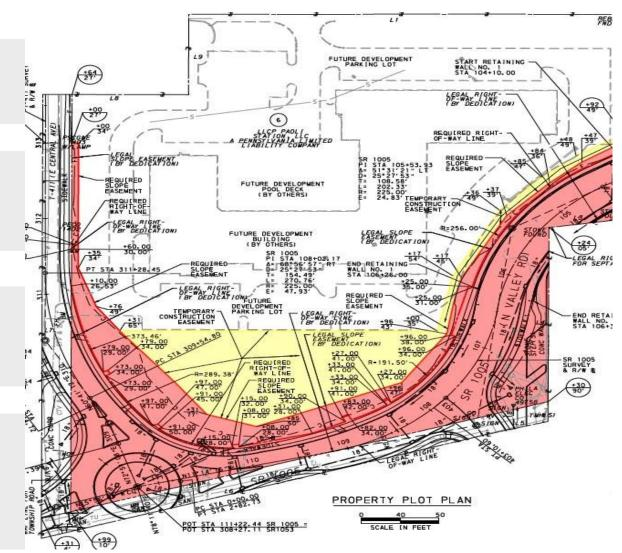


RIGHT-OF-WAY UPDATE

- 20 Parcels Impacted
- As of January 2024, PennDOT has completed acquisition for 19 Parcels

All residential and business relocations completed

 The remaining 1 Parcel is currently in negotiations between PennDOT and Amtrak



BUILDING DEMOLITION UPDATE

- 5 buildings to
 be removed at
 Paoli Court and
 1 removed at
 North Valley
 Rd/W. Central
 Ave as of Dec
 2023
- Demolition to continue in late January and be completed within 2-3 months



Area of demolition



PROJECTS IN NEED OF AMTRAK SUPPORT

- Sellers Ave (Ridley Park) currently in construction
- Boot Road (East Caln Township)
 currently in construction
- I-83 (Dauphin County)
- N Narbeth Ave (Narberth Borough)
- W Bridge Street (Parksburg)
- N. Valley Road Bridge over Amtrak





AMTRAK SUPPORT NEEDED FOR N. VALLEY ROAD BRIDGE REPLACEMENT


AMTRAK Construction Agreement

AMTRAK Right-of-Way Clearance

AMTRAK labor support needed during bridge construction:

- Catenary work
- Railroad protection services-Stagesuch as flagging during construction
- Track outages
- Relocation of Amtrak Fiber Optic communication system

Catenary System





PENNDOT ADMINISTRATIVE TASK

Final Design Process

Task											
Finalize Construction Bid Documents**											
Advertise Construction Bid Documents**											
Open Bids***						***					
Award Construction Contract											
Construction begins											

**Amtrak confirms availability to support construction

***Open Bid duration is 1 day



QUESTIONS?

Questions can be submitted by clicking on the Q&A feature located at the top of your screen

Please note the slide number in your question



THANK YOU FOR PARTICIPATING!

FOR MORE INFORMATION, VISIT THE PENNDOT DISTRICT 6 WEBSITE

WWW.PENNDOT.PA.GOV/REGIONALOFFICES/DISTRICT-6

NORTH VALLEY ROAD BRIDGE RELOCATION PROJECT WEBPAGE

PENNDOT DISTRICT 6-0 / JANUARY 17, 2024

