



I-81 Reconstruction Avoca to Scranton

WELCOME

Please sign in and take a handout.

Visit the displays around the room to view project plans and information on traffic and environmental studies.

A project video is available to view.

There will be a formal presentation and Q&A session with the project team in the gym at 6:00 p.m.

Don't forget to submit a comment form before you leave!

CONTACT

SUSAN WILLIAMS, PENNDOT PROJECT MANAGER NEIL SHEMO, CONSULTANT PROJECT MANAGER 181RECONSTRUCTION@AECOM.COM

I-81 Reconstruction Avoca to Scranton: Purpose and Need

PURPOSE

The purpose of the Interstate 81 (I-81) reconstruction project from Avoca to Moosic is to provide a safe and efficient transportation system for both local and regional traffic by addressing deteriorating roadway and structure components, resolving roadway and structure geometric deficiencies, reducing future congestion in the 2055 design year to operate at level of service (LOS) D or better during peak times, improving safety, and enhancing mobility.

NEEDS

- Expected crashes on I-81 sections within the project area exceed predicted crashes.
 Overall, the crashes and high frequency crash locations present along the I-81 corridor indicate design deficiencies and congestion.
- 2. Elements of the project roadway do not meet the geometric design criteria.
- 3. Multiple structures have poor condition ratings, are beyond their useful service lives, do not provide the required vertical or lateral clearances, or have insufficient width.
- 4. Current and projected future traffic volumes exceed the capacity of sections of the interstate, resulting in congestion and delays.
- 5. Mobility is hindered through a mix of short-range and long-range travel patterns and lane restrictions during maintenance activities.



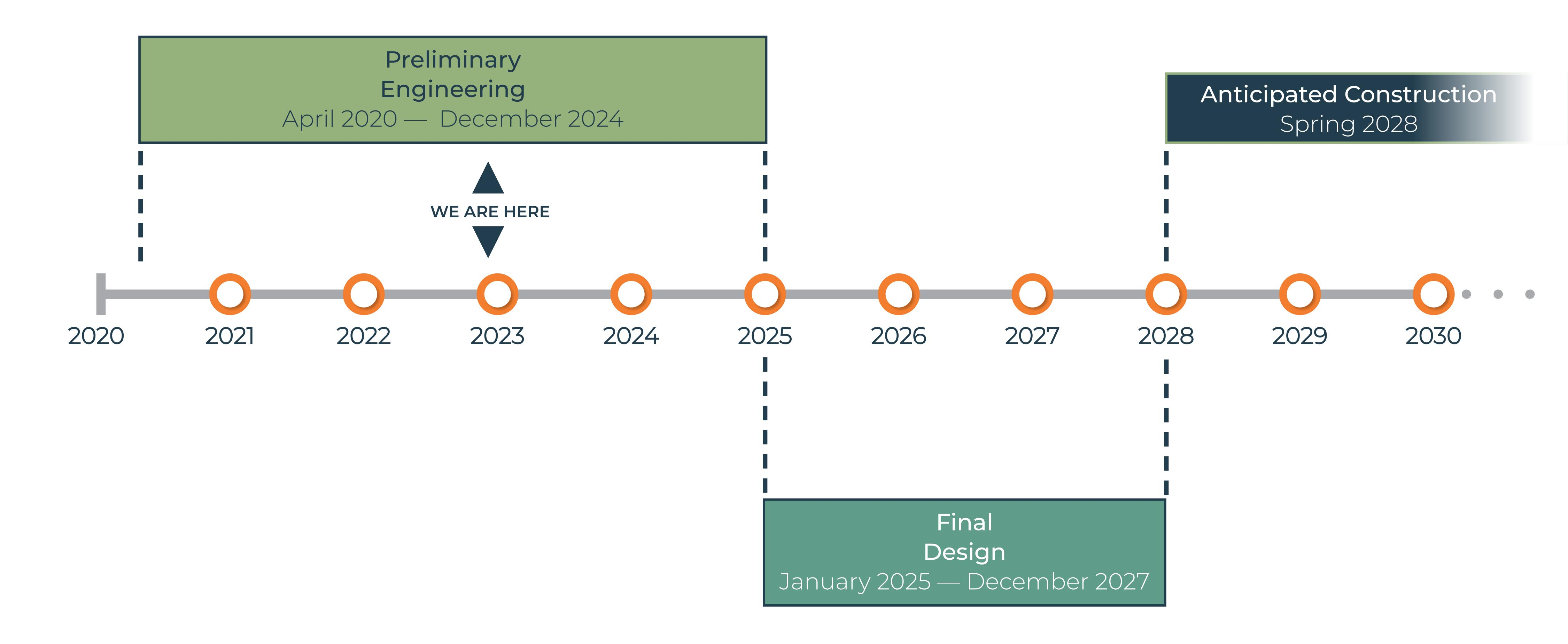
I-81 Reconstruction Avoca to Scranton: Project Area Map



Scranton/Wilkes-Barre Regional Interstate Projects



I-81 Reconstruction Avoca to Scranton: Anticipated Schedule



Current estimated cost: \$500 million to \$600 million

This schedule and budget are preliminary and subject to change.



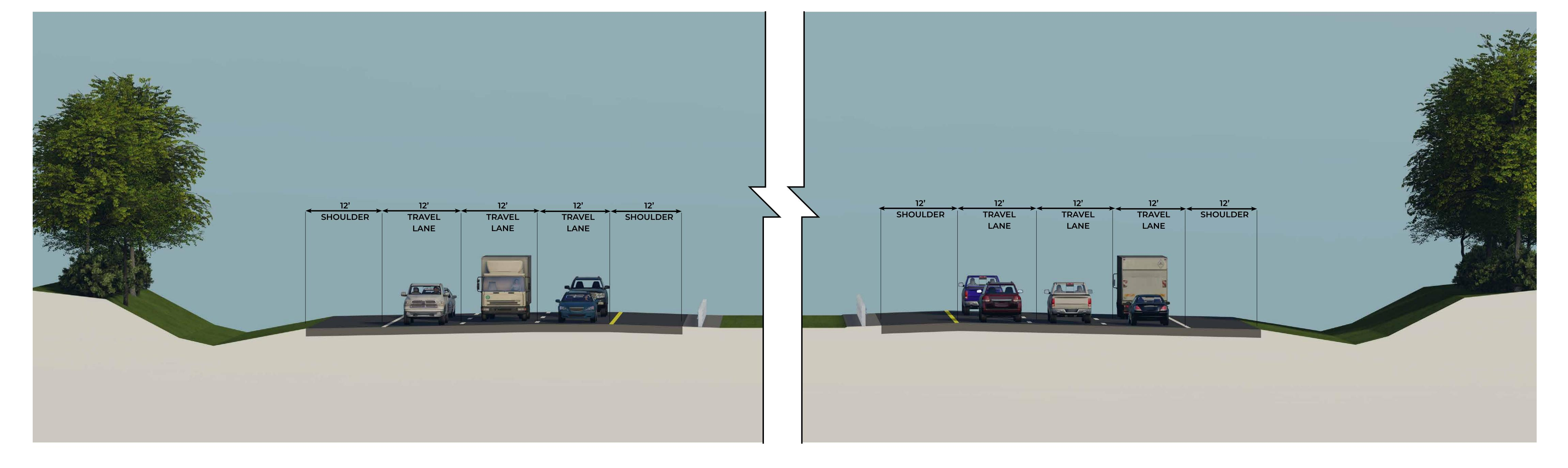


I-81 Reconstruction Avoca to Scranton: Typical Sections

PROPOSED TYPICAL SECTION

I-81 SOUTHBOUND

I-81 NORTHBOUND



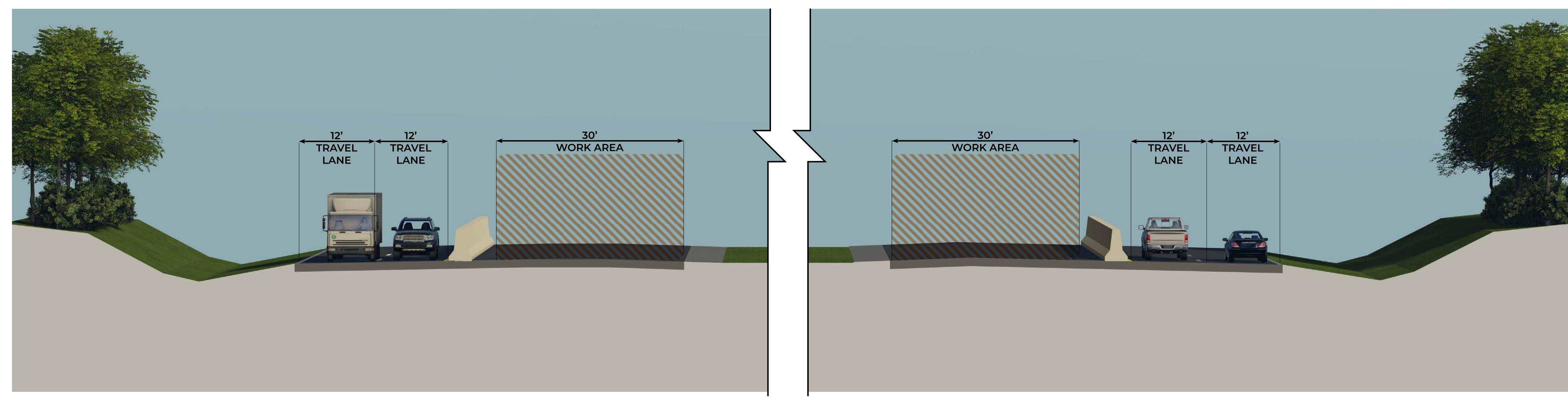




I-81 Reconstruction Avoca to Scranton: Construction Staging

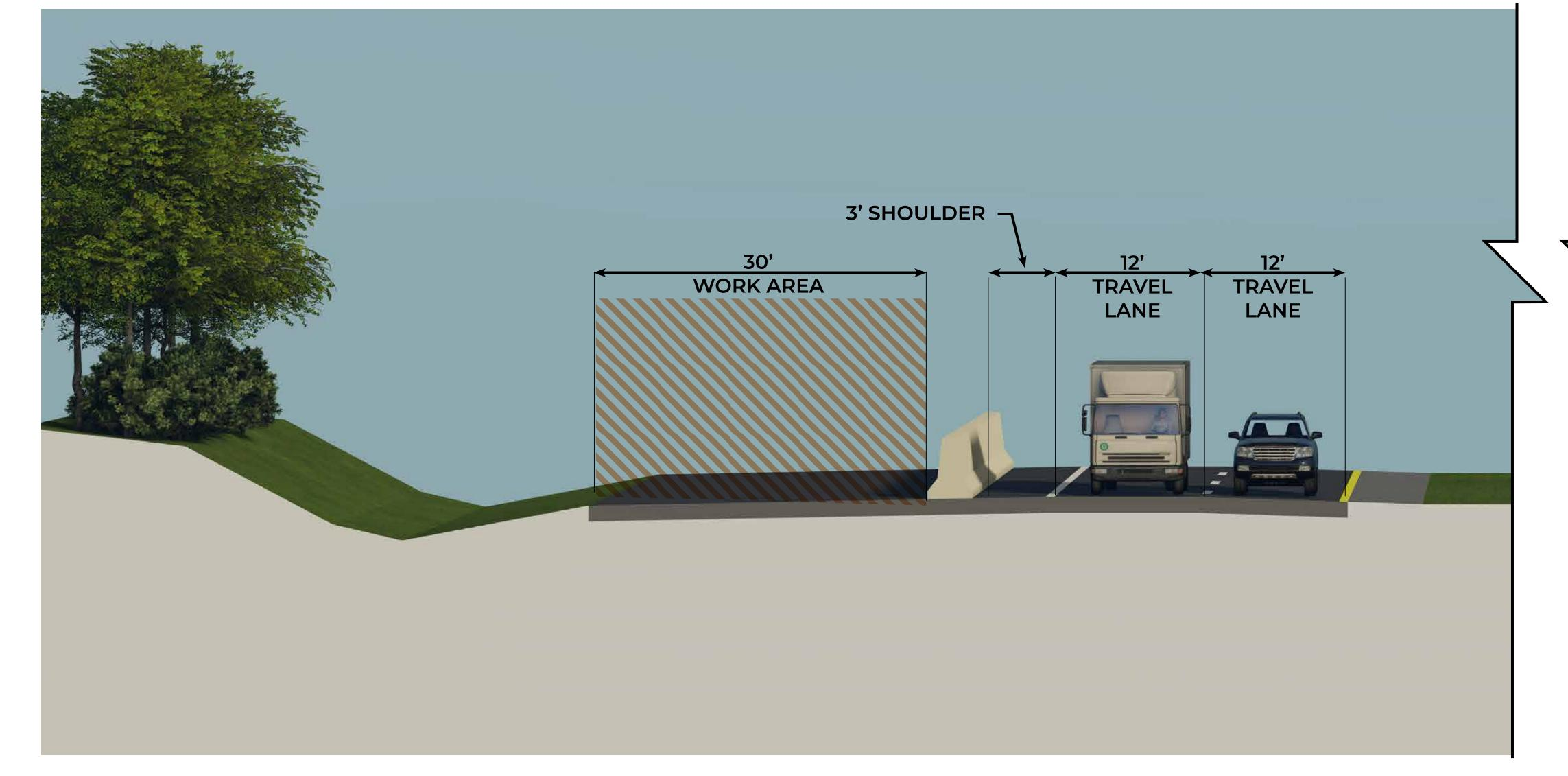
CONSTRUCTION - STAGE 1

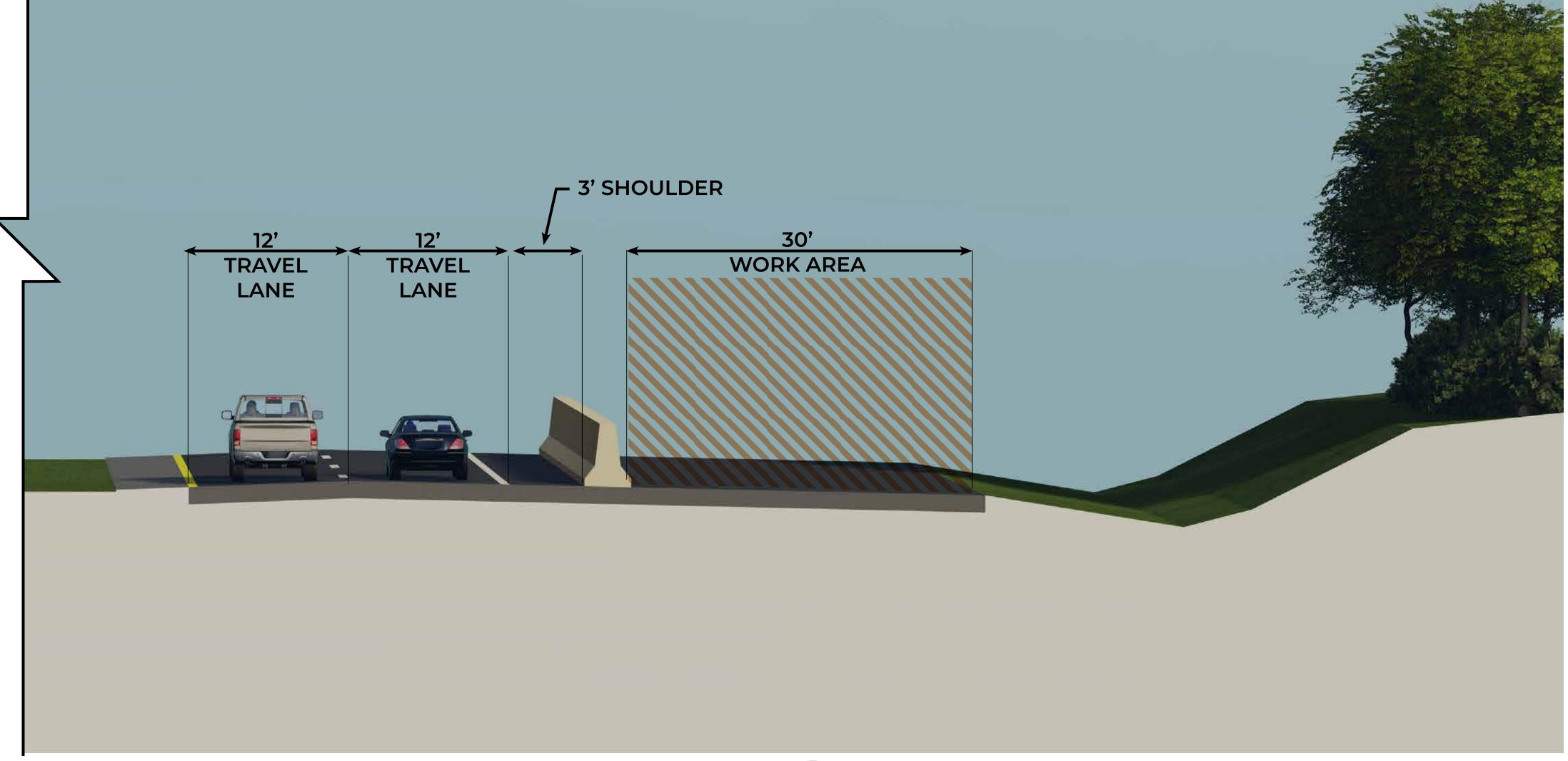
I-81 SOUTHBOUND I-81 NORTHBOUND



CONSTRUCTION - STAGE 2

I-81 SOUTHBOUND I-81 NORTHBOUND



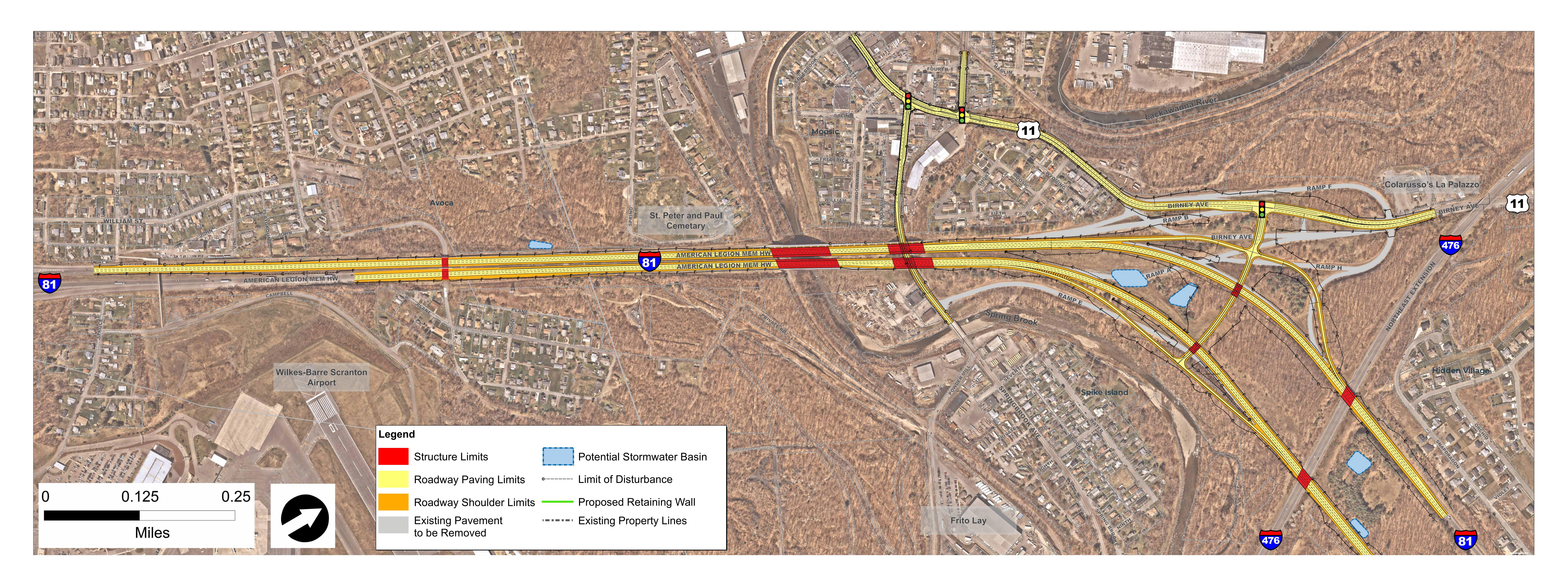




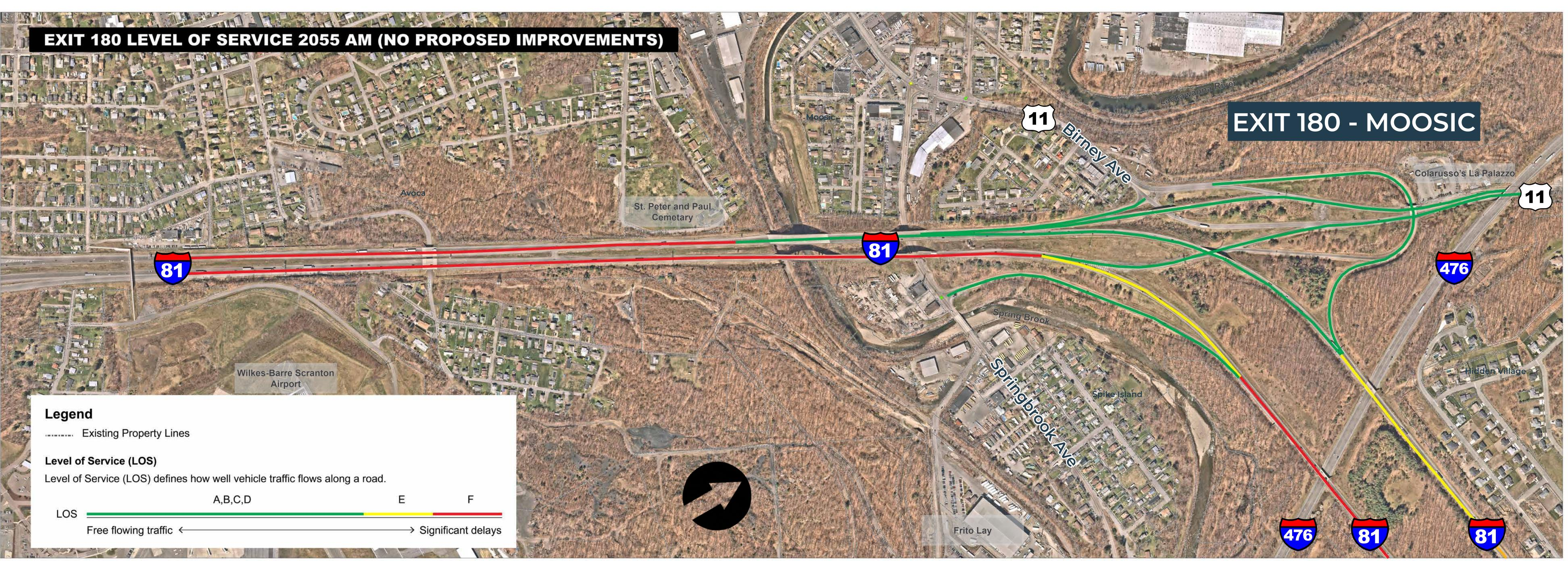


I-81 Reconstruction Avoca to Scranton: Exit 180 - Moosic Interchange



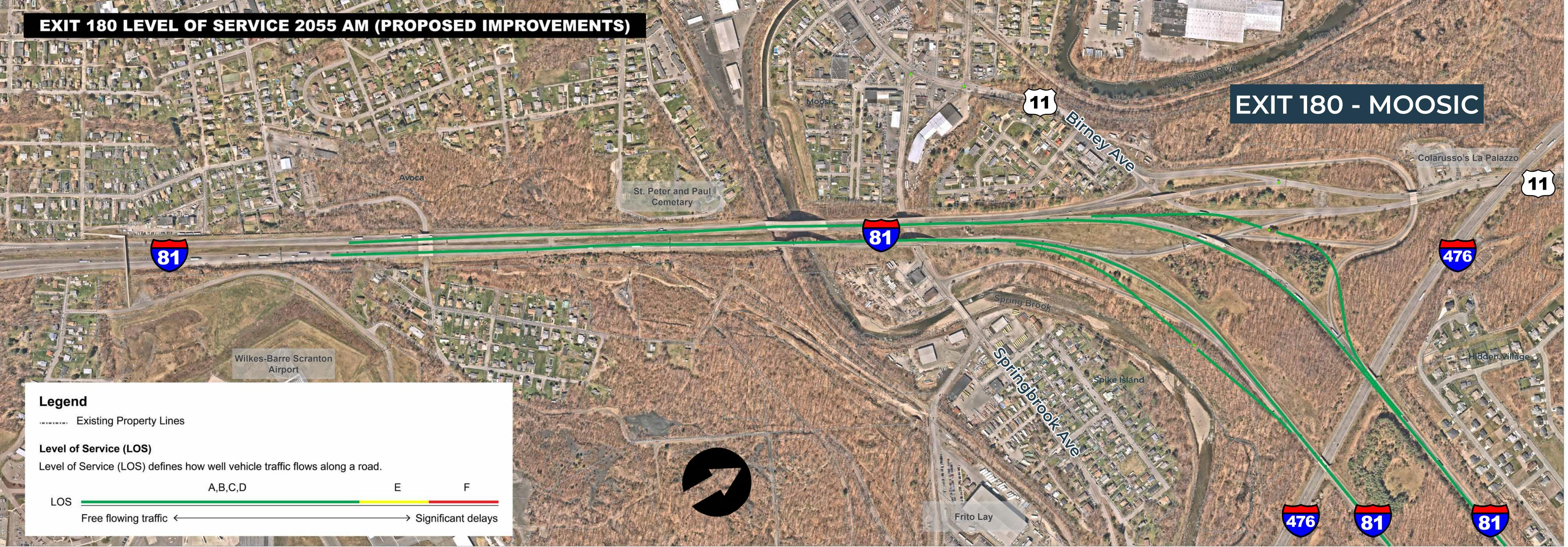


I-81 Reconstruction Avoca to Scranton: Future Traffic (Exit 180 AM)



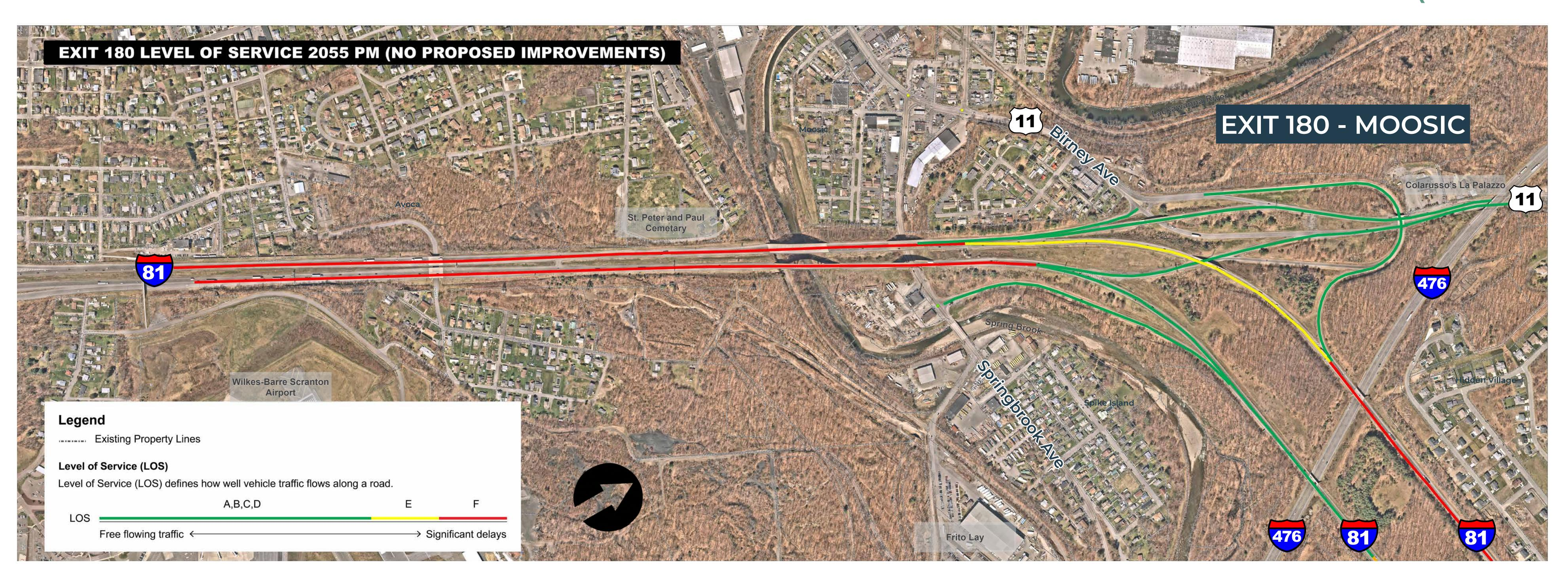


Levels of Service (LOS)





I-81 Reconstruction Avoca to Scranton: Future Traffic (Exit 180 PM)





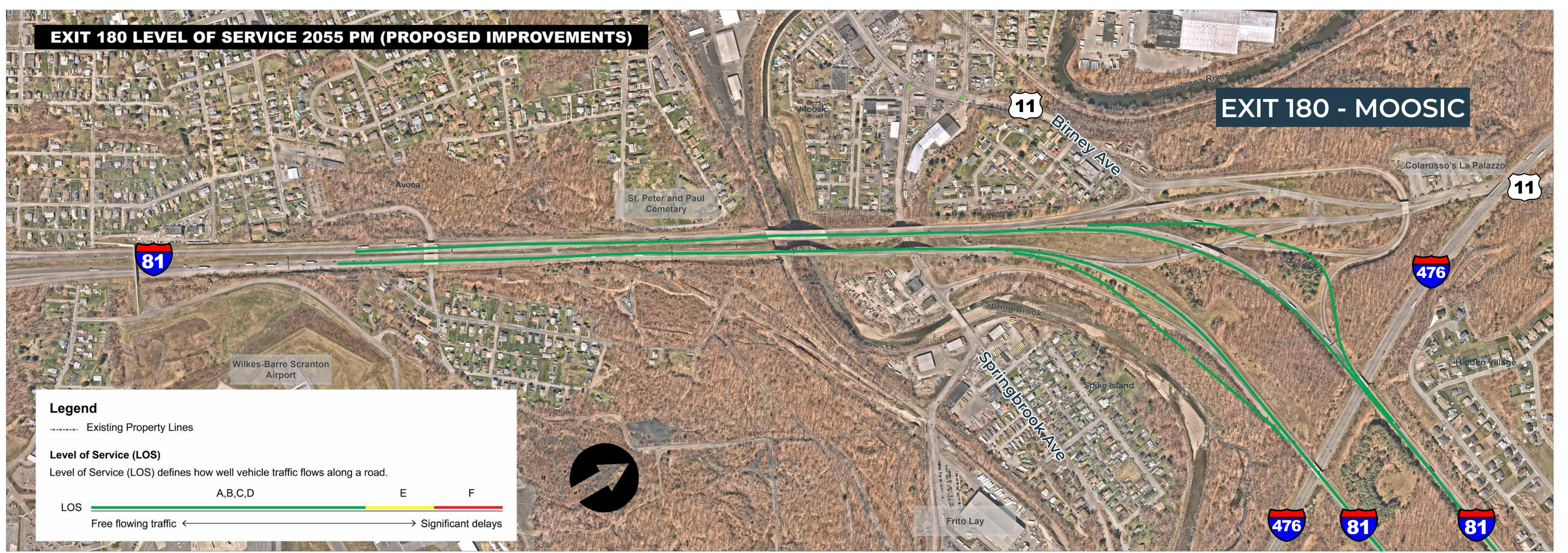






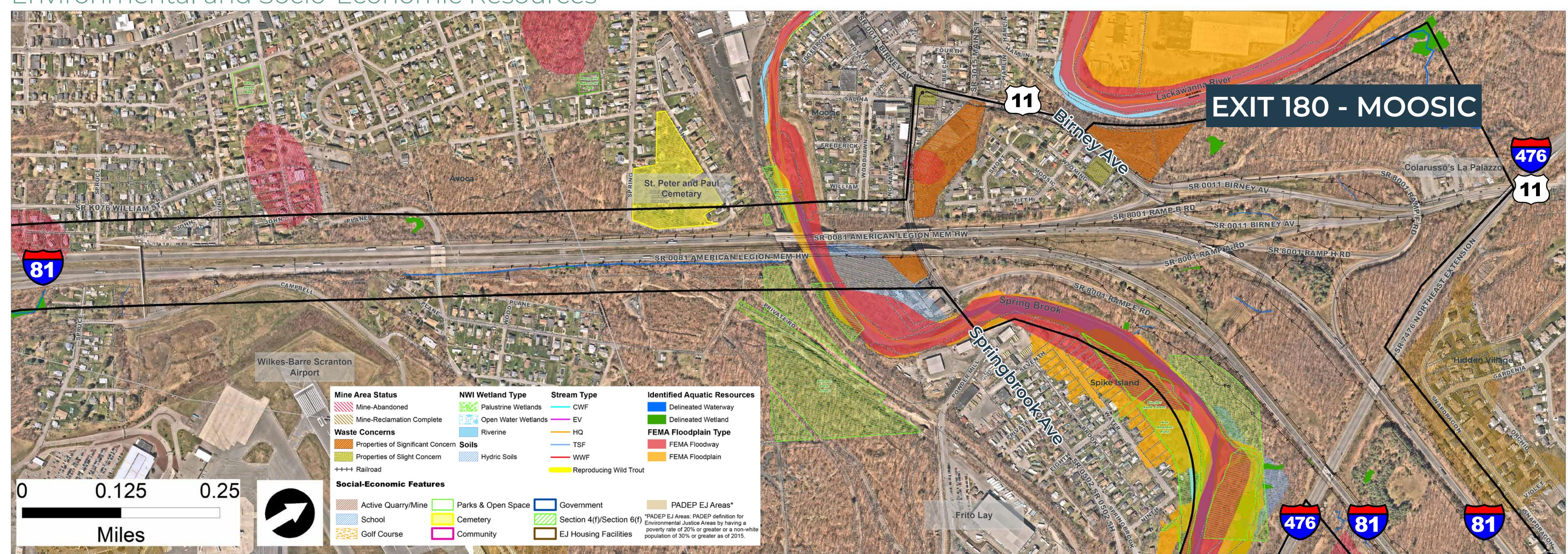




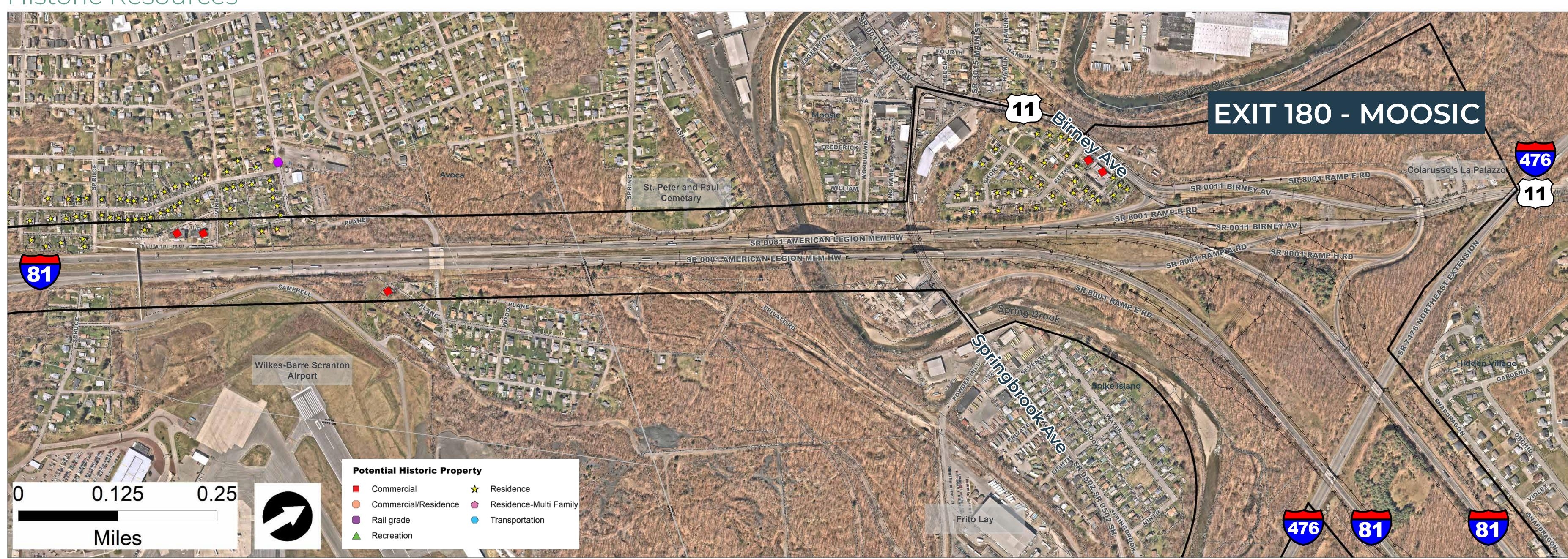


I-81 Reconstruction Avoca to Scranton: Project Area Resources





Historic Resources







I-81 Reconstruction Avoca to Scranton: Exit 182 - Davis Street

