PENNDOT PROJECT INFORMATION

Millers Run Road over Dolphin Run Structure Replacement SR 0978, Section A17 South Fayette Township, Allegheny County





PROJECT TEAM

- Design Division
 - Direct questions to:

Alexander Townsend, P.E. – District Project Manager at 412-429-4922 Engineering District 11-0 45 Thoms Run Road Bridgeville, PA 15017

or <u>aletownsen@pa.gov</u>

- Mark J.Young District Environmental Manager
- Todd Crouch Environmental Supervisor NEPA
- Press Office
 - Steve Cowan District Press Officer





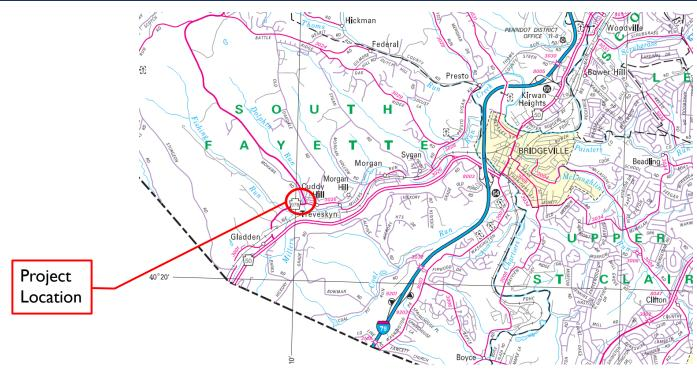
PURPOSE OF PRESENTATION & PROJECT INTRODUCTION

- SR 0978 Section A17 (Millers Run Road) Project
 - The purpose of this presentation is to introduce the project to the public, gather feedback, and present the proposed design.
 - The purpose of the project is to provide a sustainable travel way / crossing on SR 0978 (Millers Run Road) over Dolphin Run which meets current design standards.
 - Bridge replacement over Dolphin Run





PROJECT LOCATION





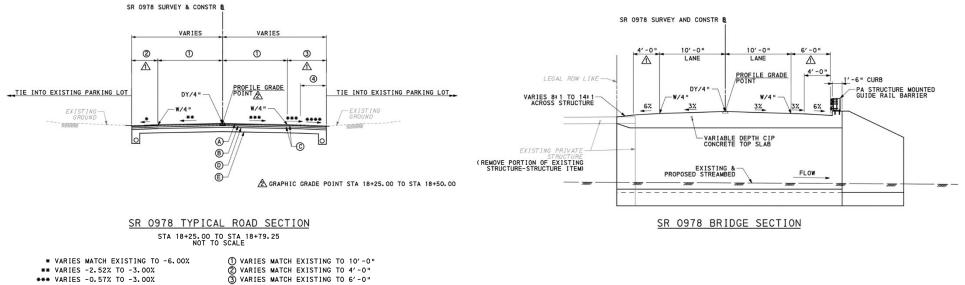
PROPOSED PROJECT IMPROVEMENTS

- Replace structure carrying SR 0978 (Millers Run Road) over Dolphin Run
- Reconstruct approach roadway on both sides of the structure and pavement mill/overlay
- Drainage improvements within project limits
- Acquisition of Right-of-Way required for re-grading around structure replacement and drainage improvements
 - Temporary Construction Easements also needed
- Construction anticipated to begin summer of 2024
 - Road will be closed and detoured during construction
 - Proposed detour is approximately 5.4 miles





UNOFFICIAL



** VARIES -2.52% TO -3.00% *** VARIES -0.57% TO -3.00% **** VARIES MATCH EXISTING TO -6.00%

STA 18+99.25 TO STA 19+40.00 NOT TO SCALE

* VARIES -6.00% TO MATCH EXISTING ** VARIES -3.00% TO -5.44% *** VARIES -3.00% TO -0.70% **** VARIES -6.00% TO -4.39%

() VARIES 10'-0" TO MATCH EXISTING ② VARIES 4'-0" TO MATCH EXISTING 3 VARIES MATCH 6'-O" TO MATCH EXISTING (4) VARIES MATCH 4'-0'

(4) VARIES MATCH EXISTING TO 4'-0"

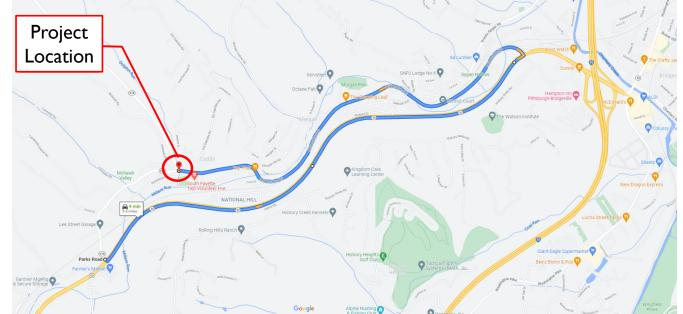




UNOFFICIAL

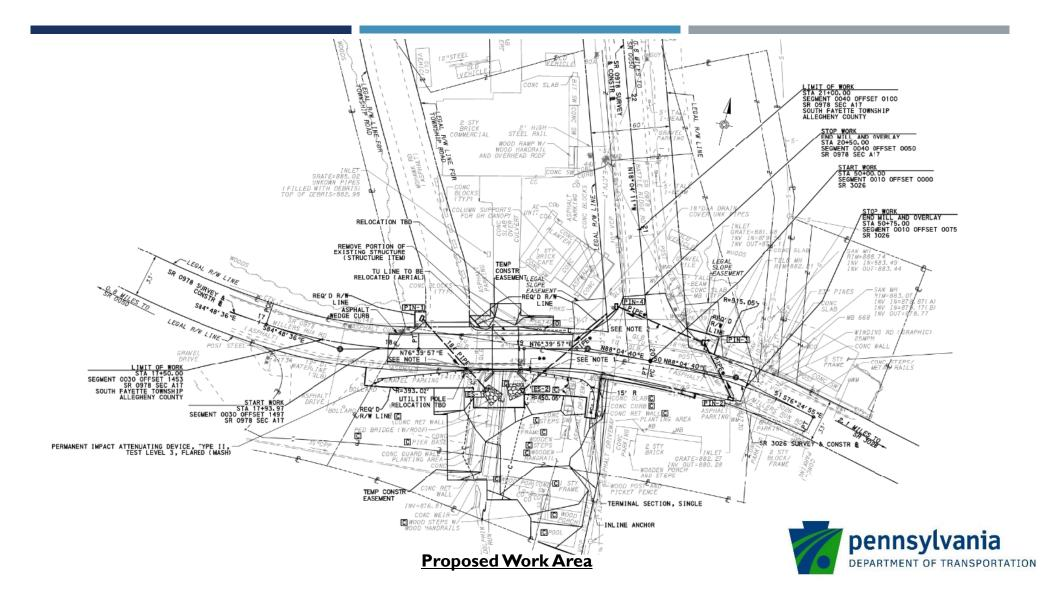
Proposed Detour Route

- SR 0978 (Battle Ridge Road) to
- SR 3026 (Millers Run Road) to
- PA Route 50 to
- SR 0978 (Millers Run Road)



Proposed Detour





NATIONAL ENVIRONMENTAL POLICY ACT (NEPA)

Public outreach begins with PennDOT Connects and extends into the **NEPA** (National Environmental Policy Act) process:

- PennDOT Connects is a project planning and development approach that engages local and planning partners by collaborating with stakeholders before project scopes are developed.
- NEPA requires agencies to integrate environmental values into their decision-making processes by considering the environmental impacts of their proposed actions and reasonable alternatives to those actions
- NEPA also includes public involvement activities and gathering feedback from the public
- This PowerPoint presentation is part of District11-0's coordination with the public to obtain feedback on the project and to meet NEPA requirements.



PROJECT SURVEY

PLEASE COMPLETE THE PROJECT SURVEY

- The project survey can be found on the project website.
- Click the tile under Resources labeled "Submit Comments" on the right side of the screen.



