
Regional Operations Plan

Central RTMC Region | Districts 2-0, 3-0, and 9-0



Contents

Executive Summary	ν
Acronyms and Abbreviations	ix
Chapter 1. Overview of the Region	1
Synopsis of the Region	1
Key Regional Stakeholders	5
Region's ITS and Operations Vision and Planning Proces	s7
Altoona MPO	7
Centre County MPO	8
Johnstown MPO	9
North Central RPO	
Northern Tier RPO	10
SEDA-COG MPO	11
Southern Alleghenies RPO	11
WATS MPO	
Summary of Planning Horizon Times	13
Chapter 2. Existing Regional Demographics	and Transportation Elements14
Existing Key Transportation Elements	14
Roadway Network	14
Transit Service	14
Airports	15
Tourist and Travel Destinations	16
Major Employers	18
Demographics	
TSMO Roadway Tiering System	20
Corridors and Areas of Transportation Significance	21
Regional TSMO Elements	25
Chapter 3. Existing and Future Operations.	28
TSMO Mapping	28
Existing Corridor Performance	28
Mobility	28
Traveler Information and Situational Awareness	33
	34
Organization Issues	38
Recently Completed Projects	38



Planned Infrastructure Changes	40
Potters Mill Gap Transportation Project	40
Route 26 Betterment and I-80/I-99 High Speed and Local Access Interchanges	40
Central Susquehanna Valley Transportation Project	40
US 219 – Somerset to Meyersdale	41
US 30 Traffic Signals – Breezewood	41
Other Projects Under Consideration	42
Future Land Use Changes	42
Natural Gas Drilling	42
Warehouses and Freight	42
Anticipated Development	43
Infrastructure-Related Development	43
Chapter 4. Transportation Needs and Operational Issues	44
Traveler Information	44
ITS Device Gaps	45
Upgrade/Replace Existing Devices	46
Incident and Emergency Management	47
Integrated Corridor Management	47
TIM Teams	49
Weather Forecasting Integration	49
Special Event Use of Portable DMS	49
Transportation System Safety	50
Variable Speed Displays	50
Queue Detection	50
Dynamic Curve Warning	51
Bridge De-Icing	51
Slow Vehicle Warning	52
Automated Truck Enforcement	52
Traffic Signal Enhancements	52
Communications Network	54
Fiber Backbone	54
P3 Fiber Potential	55
Enhanced Asset Management	56
Automated Systems Management	56
Chapter 5. Strategies and Projects	57
Project Prioritization	
Comparative Need	57



	ort-Term Projects	
• •		
Appendix B. Pla	anning Partner Project Maps	
Appendix A. RC	OP Project Rankings	
Chapter 6. RC	OP Coordination and Maintenance	64
Estimated Project	t Costs	63
	ons	
Project Sequencii	ng	60
Overall Project V	Weighting	60
Expected Benefi	t	59
		58

Figures

Figure 1: TSMO Regions within Pennsylvania	2
Figure 2: Central RTMC Region Planning Partners	1
Figure 3: Central RTMC Region Corridors of Significance	
Figure 4: Central RTMC Region ITS Devices	25
Figure 5: State College Congestion Map	
Figure 6: Danville Congestion Map	30
Figure 7: Lewisburg Congestion Map	30
Figure 8: Central Susquehanna Valley Congestion Map	31
Figure 9: Williamsport Congestion Map	31
Figure 10: Altoona Congestion Map	32
Figure 11: Johnstown Congestion Map	33
Figure 12: State College Crash Clusters	35
Figure 13: Altoona Crash Clusters	36
Figure 14: Williamsport Crash Clusters	
Figure 15: Bloomsburg Crash Clusters	38
Figure 16: Seven Mountains ITS Project Location Map	39
Figure 17: I-80/US 11 Phase B ITS Project Location Map	40
Figure 18: CSVT Project Overview	41
Figure 19: Comparative Need Weighting Distribution	58
Figure 20: Overall Project Weighting Distribution	



Tables

Table 1: Key Regional Stakeholders	5
Table 2: Other Regional Stakeholders	
Table 3: Summary of Steering Activities	6
Table 4: Summary of Stakeholder Activities	7
Table 5: LRTP Planning Years	13
Table 6: Central RTMC Region Linear Miles	14
Table 7: Central RTMC Regional Attractions	16
Table 8: Major Employers in Region	19
Table 9: District Populations	19
Table 10: Comparison of Key Demographics	
Table 11: Roadway Tiering System	20
Table 12: Corridors and Areas of Transportation Significance	
Table 13: Central Region ITS Elements	26
Table 14: Possible Infrastructure Changes of Note	42
Table 15: ITS Device Gaps	45
Table 16: Existing Device Needs	47
Table 17: Regional ICM Corridor Needs	48
Table 18: TIM Team Needs	49
Table 19: Variable Speed Display Needs	
Table 20: Queue Detection Needs	50
Table 21: Dynamic Curve Warning Needs	51
Table 22: Bridge De-Icing Needs	51
Table 23: Slow Vehicle Warning Needs	52
Table 24: Automated Truck Enforcement Needs	
Table 25: Traffic Signal Enhancement Needs	54
Table 26: Regional Impact Scoring	
Table 27: Short-Term Project List	61
Table 28: Long-Term Project List	62
Table 29: Estimated Total Project Costs	63

Confidential – Traffic Engineering and Safety Study

The data and information contained herein are part of a traffic engineering and safety study. This safety study is only provided to those official agencies or persons who have responsibility in the highway transportation system and may only be used by such agencies or persons for traffic safety related planning or research. The document and information are confidential pursuant to 75 Pa. C.S. §3754 and 23 U.S.C. §409 and may not be published, reproduced, released or discussed without the written permission of the Pennsylvania Department of Transportation.



Executive Summary

This Regional Operations Plan (ROP) has been developed to cover the Pennsylvania Department of Transportation (PennDOT) Central Region. This region is comprised of PennDOT Engineering Districts 2, 3, and 9. This region is centered around the Regional Traffic Management Center (RTMC) located in Clearfield, PA at the PennDOT District 2-0 office.

The previous ROP process for this region was divided into separate documents for each of the three Districts. These documents were completed between 2007 and 2008.

This ROP has been compiled based on guidance from the *TSMO Guidebook, Part I: Planning*, a PennDOT document developed in 2018 which describes how to implement the statewide approach to Transportation Systems Management and Operations (TSMO). TSMO is a set of integrated strategies used to increase the reliability and mobility of existing roadway infrastructure without adding capacity. The ROP will complement the TSMO Program Plan by identifying the regional approach to traffic operations and sets the stage for regional implementation of TSMO strategies.

This document will help to enable the Central Region of Pennsylvania to:

- Meet federal requirements related to Intelligent Transportation System (ITS) planning (23 CFR 940)
- Incorporate statewide TSMO goals for operations planning at the regional level
- Utilize objectives-driven, performance-based planning processes for operations and congestion management planning
- Integrate/mainstream ITS and operations planning into the overall transportation planning process, per Federal Highway Administration (FHWA) guidance
- Identify and prioritize TSMO capital projects as part of the Transportation Improvement Program (TIP)
- Manage funds for the TSMO operations and maintenance (O&M) in future years

It is anticipated that this ROP will be updated every four or five years. Similar to the Long Range Transportation Plan (LRTP), the ROP should, at a minimum, identify which projects could be undertaken within the first four years, aligning these projects for potential inclusion in the Transportation Improvement Program (TIP).

The planning process was led by a Steering Committee which included PennDOT Bureau of Maintenance and Operations (BOMO), PennDOT District 2-0, 3-0, and 9-0, and the Federal Highway Administration (FHWA) Pennsylvania Division. This Steering Committee met four times through the process and helped review and refine the message and material to be presented to stakeholders. The Stakeholder Groups included each of the region's Metropolitan Planning Organizations (MPO) and Rural Planning Organizations (RPO), as well as PennDOT District Safety Engineers, PennDOT County Maintenance Departments, the Pennsylvania Turnpike Commission (PTC), and local emergency responders. Stakeholder Groups met three times in each District for a total of nine meetings. Stakeholder meetings were used to present information on the ROP process and to receive valuable input from the assembled stakeholders on each phase of the plan's development.

A summary of the LRTP for each of the planning partners is provided in this document, as well as a discussion of the regional demographics and key transportation elements. Significant transportation corridors are



identified, including the region's interstates, as well as most US Routes, and a few of the most important Pennsylvania state routes.

A summary of existing conditions is provided within this document, including the current ITS elements, existing congestion and safety issues, and notable recently completed projects. Looking towards the future, a discussion of planned infrastructure and land use changes is included, as well as a list of major roadway projects under consideration.

The PennDOT One Map website (www.dot7.state.pa.us/OneMap) was heavily utilized in the development of this plan. The availability of extensive data on the region's operations was tremendously helpful in pinpointing existing congestion and safety issues, as well as identifying gaps in current ITS device coverage. These various hotspots were presented to the Steering Committee and Stakeholder Groups throughout the ROP process and refined based on input received at meetings.

Through data analysis and stakeholder input, a list of the region's transportation needs and operation issues was developed. These needs and issues include the following:

- Traveler Information
- Incident and Emergency Management
- Transportation System Safety
- Traffic Signal Improvements
- Communications Network
- Enhanced Asset Management
- Automated Systems Management

Projects were then developed for identified hotspots based on these issues and needs. Of particular focus in this ROP are Integrated Corridor Management (ICM) projects which seek to improve incident management and maximize use of available capacity on important parallel corridors. There are also a number of safety-related TSMO projects, including Dynamic Curve Warning systems, Queue Warning systems, and Variable Speed Displays.

Projects were prioritized and ranked based on three categories: Comparative Need, Regional Impact, and Expected Benefit. Need was based on congestion and crash cluster data available on the PennDOT One Map website. Regional Impact utilized the TSMO Roadway Tiering System to quantify regional importance and impact of each project roadway. Finally, the benefit was developed as a qualitative measurement, based on a review of available TSMO benefit guidance, such as the Crash Modification Factor (CMF) Clearinghouse.

The ROP Projects were then divided into short-term and long-term categories. Short-term projects were identified as those which could be implemented in less than four years. Long-term projects are those that would take four or more years. The following tables show the complete list of recommended projects for the Central RTMC Region.



SHORT-TERM PROJECT LIST

Project Number	Project Name	Location	Capital Cost	Annual O&M
ST-01	CSVT Integrated Corridor Management and TIM Team	US 11/US 15/PA-61/PA-147	\$5,442,000	\$62,000
ST-02	I-80/I-99 Existing CCTV Replacements	Various	\$110,000	\$6,000
ST-03	Breezewood Integrated Corridor Management	I-70/I-76 (PA Turnpike)/US 30	\$155,000	\$950
ST-04	I-80 ICM (147 to 158)	I-80/PA-144/PA-150	\$3,679,000	\$33,000
ST-05	US 22 Queue Detection	Eastbound US 22, near US 219	\$66,000	\$700
ST-06	I-80 CCTV Gaps	Various	\$245,000	\$2,000
ST-07	I-80 TIM Team	I-80 Corridor	\$20,000	N/A
ST-08	US 219/Elton Road Queue Preemption	Southbound US 219 Off-Ramp at Elton Road	\$60,000	\$500
ST-09	Philipsburg Traffic Signal Improvements	Philipsburg Borough	\$325,000	\$1,800
ST-10	I-80 Existing HAR Replacements	Various	\$1,100,000	\$4,000
ST-11	Existing DMS Retrofit – Centre County	I-99/US 322, Port Matilda	\$105,000	\$3,800
ST-12	US 322, Philipsburg to I-99 ITS	US 322, west of I-99	\$2,300,000	\$19,500
ST-13	I-80 Slow Vehicle Warning	I-80, MM 111 to 120	\$1,010,000	\$11,500
ST-14	I-99 TIM Team	I-99 Corridor	\$20,000	N/A
ST-15	US 322 Slow Vehicle Warning	US 322, Seven Mountains	\$342,000	\$3,000
ST-16	I-99 CCTV Gaps	Various	\$700,000	\$13,000
ST-17	Existing Bridge De-Icing Retrofit	Various	\$610,000	\$5,000
ST-18	I-99 RWIS	I-99 at Skytop	\$245,000	\$1,900
ST-19	US 15 to I-180 Dynamic Curve Warning	Southbound US 15, prior to I-180	\$262,000	\$2,100
ST-20	Central Region CCTV Gaps	Various	\$462,000	\$4,000
ST-21	Existing DMS Retrofit – District 9-0	Various	\$352,000	\$15,500
ST-22	Existing DMS Retrofit – McKean County	US 219, near Bradford	\$105,000	\$3,800
ST-23	US 22/322 RWIS	US 22/322, near Thompsontown	\$135,000	\$950
ST-24	PA-350 RWIS	PA-350, west of Bald Eagle	\$135,000	\$950
ST-25	Special Event Use of Portable DMS	Various	\$250,000	\$2,000



LONG-TERM PROJECT LIST

Project Number	Project Name	Location	Capital Cost	Annual O&M
LT-01	I-80 ICM (Exit 232 to 241) + Parallel Corridor Improvements	I-80/US 11/PA-42, Bloomsburg	\$4,402,000	\$10,500
LT-02	I-80/I-99 Fiber Backbone	Various	\$41,600,000	\$70,000
LT-03	I-80 ICM (Exit 97 to 101) + Parallel Corridor Improvements	I-80/US 219/PA-255, DuBois	\$604,000	\$6,500
LT-04	I-180 Interchange Improvements	I-180, Williamsport	\$76,000	\$900
LT-05	I-99/US 322 ICM (Atherton Street)	I-99/US 322/SR 3014	\$1,536,000	\$15,000
LT-06	I-80 ICM (Exit 111 to 123)	I-80/PA-153/US 322/PA- 879/PA-970		\$4,500
LT-07	I-80 ICM (Exit 173 to 185)	I-80/PA-64/PA-477	\$1,169,000	\$11,000
LT-08	PA-56 Traffic Signal Improvements	PA-56, near US 219	\$755,000	\$5,700
LT-09	US 220-Business Traffic Signal Improvements	US 220-Business/Plank Road	\$3,100,000	\$16,000
LT-10	Central Region Dynamic Curve Warning	Various	\$1,775,000	\$17,000
LT-11	PA-54 Traffic Signal Improvements	PA-54, Danville	\$2,795,000	\$7,000
LT-12	Central Region DMS Gaps	Various	\$3,774,000	\$45,000
LT-13	PA-36 Traffic Signal Improvements	PA-36, Roaring Spring	\$185,000	\$1,000
LT-14	US 6 Corridor ITS	Various	\$2,581,000	\$24,000
LT-15	PA-150 Traffic Signal Improvements	PA-150 (Hogan Blvd), near Mill Hall	\$175,000	\$1,500
LT-16	Sayre Traffic Signal Improvements	US 220 Ramps/SR 1069, Sayre	\$210,000	\$1,300
LT-17	PA-144 Truck Enforcement	PA-144, west of Centre Hall	\$730,000	\$6,000



Acronyms and Abbreviations

Abbreviation/Acronym	Term	
511PA	511 Pennsylvania Traveler Information System	
AADT	Average Annual Daily Traffic	
ADA	Americans with Disabilities Act	
AFLADS	Automated Fixed Location Anti-Icing System	
ATA	Area Transit Authority of Central Pennsylvania	
вомо	Bureau of Maintenance and Operations	
CATA	Centre Area Transportation Authority	
ССТУ	Closed-Circuit Television	
CDART	Crash Data Analysis and Retrieval Tool	
DMS	Dynamic Message Sign	
DVMT	Daily Vehicle Miles Traveled	
FHWA	Federal Highway Administration	
HAR	Highway Advisory Radio	
HD	High-Definition	
ITS	Intelligent Transportation System	
LRTP	Long Range Transportation Plan	
MJAAA	Mifflin-Juniata Area Agency on Aging	
MPO	Metropolitan Planning Organization	
NWS	National Weather Service	
O&M	Operations and Maintenance	
Р3	Public-Private Partnership	
PDA	Probe Data Analytics Suite (part of RITIS)	
PennDOT	Pennsylvania Department of Transportation	
PSP	Pennsylvania State Police	
RITIS	Regional Integrated Transportation Information System	
ROP	Regional Operations Plan	
RPO	Rural Planning Organization	
RTMC	Regional Traffic Management Center	
RWIS	Roadway Weather Information System	
SEDA-COG	SEDA-Council of Governments	
TIM	Traffic Incident Management	
TIP	Transportation Improvement Program	
TSAMS	Traffic Signal Asset Management System	
тѕмо	Transportation Systems Management and Operations	
WATS	Williamsport Area Transportation Study	



Chapter 1. Overview of the Region

This ROP has been compiled based on guidance from the *TSMO Guidebook, Part I: Planning*, a PennDOT document developed in 2018 which describes how to implement the statewide approach to Transportation Systems Management and Operations (TSMO). TSMO is a set of integrated strategies used to increase the reliability and mobility of existing roadway infrastructure without adding capacity. The ROP will complement the TSMO Program Plan by identifying the regional approach to traffic operations and sets the stage for regional implementation of TSMO strategies.

This document will help to enable the Central Region of Pennsylvania to:

- Meet federal requirements related to Intelligent Transportation System (ITS) planning (23 CFR 940)
- Incorporate statewide TSMO goals for operations planning at the regional level
- Utilize objectives-driven, performance-based planning processes for operations and congestion management planning
- Integrate/mainstream ITS and operations planning into the overall transportation planning process, per Federal Highway Administration (FHWA) guidance
- Identify and prioritize TSMO capital projects as part of the Transportation Improvement Program (TIP)
- Manage funds for the TSMO operations and maintenance (O&M) in future years

It is anticipated that this ROP will be updated every four or five years. Similar to the Long Range Transportation Plan (LRTP), the ROP should, at a minimum, identify which projects could be undertaken within the first four years, aligning these projects for potential inclusion in the TIP.

Synopsis of the Region

For Transportation Systems Management and Operations (TSMO) planning, Pennsylvania is broken into four regions whose borders coincide with Pennsylvania Department of Transportation's (PennDOT) Regional Traffic Management Center (RTMC) operational areas. These regions can be seen in **Figure 1** below. The Central Region comprises PennDOT Engineering Districts 2, 3, and 9, including 24 counties. The Region spans from the Maryland state line in the south to the New York state line in the north and from Somerset, PA in the west to Berwick, PA in the east. The RTMC for the Central Region is located in the District 2-0 Office in Clearfield, PA.

The previous ROP process for this region was divided into separate documents for each of the three Districts. These documents were completed as follows:

- District 2-0 November 2007
- District 3-0 July 2007
- District 9-0 January 2008



One of the most successful outcomes of the District 2-0 ROP was the opening of the Central RTMC. With this important facility now open, it was decided this ROP would cover the entire Central Region, mirroring the geographic limits of the RTMC. This regionalization reflects how the RTMC, and operations as a whole, now functions.



FIGURE 1: TSMO REGIONS WITHIN PENNSYLVANIA

The region experiences great diversity in topography and weather which creates challenges for the transportation system. In particular, whiteouts, flash floods, and ice storms are recurring challenges in the region due to the northeastern location and confluence of mountains, rivers, and creeks. The region links the major metropolitan areas of the state as well as providing a connection between the Northeast and the Midwest. The Central Region is predominantly rural in nature, with urbanized population centers in State College, Williamsport, Altoona, and Johnstown. It has a variety of freight-dependent industries, as well as agriculture, and regional attractions with infrequent travelers such as universities and hospitals.

State College is home to the Pennsylvania State University (PSU) Main Campus that includes over 40,000 students during the school year and football games can draw tens of thousands of additional visitors to the area during fall weekends. The influx of students and visitors for special events creates unique challenges for transportation management.

Williamsport is the largest city in District 3-0, located in Lycoming County. Altoona and Johnstown represent the two largest population centers in District 9 and are located in Blair and Cambria Counties, respectively.

The planning partners within the Central Region include:

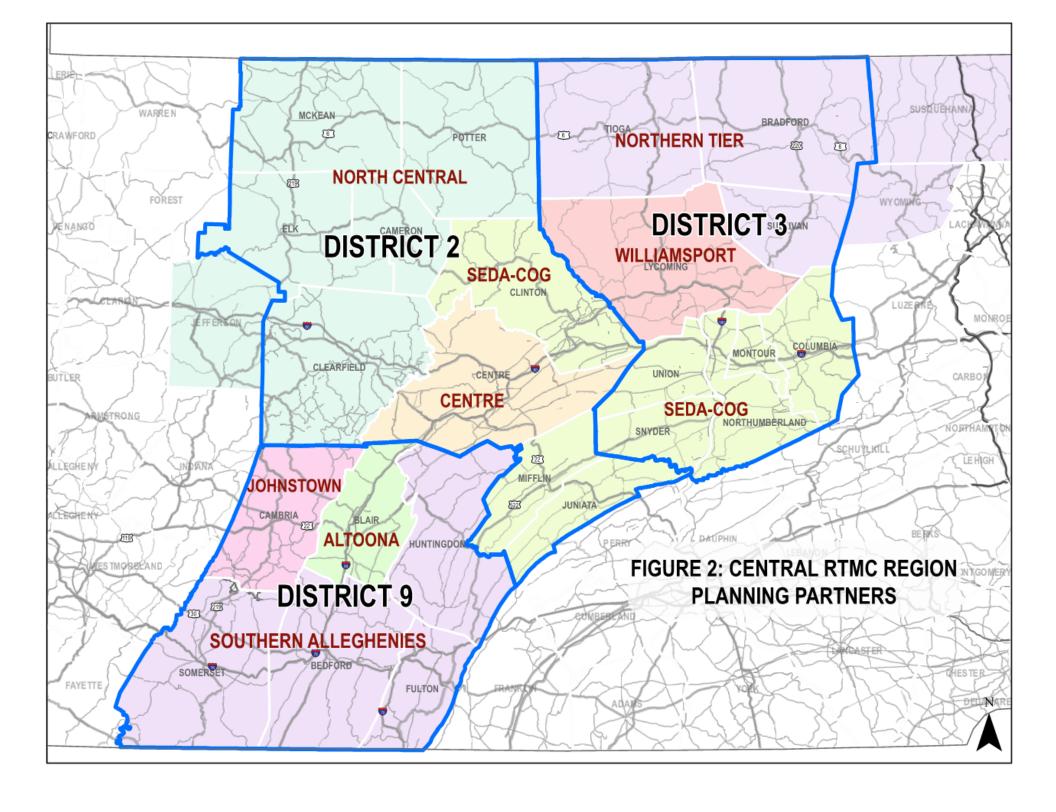
- Centre County Metropolitan Planning Organization (Centre County MPO)
- North Central Rural Planning Organization (North Central RPO)
- SEDA-Council of Governments (SEDA-COG MPO)



- Northern Tier Regional Planning and Development Corporation (Northern Tier RPO)
- Williamsport Area Transportation Study (WATS MPO)
- Southern Alleghenies Planning & Development Commission RPO (Southern Alleghenies RPO)
- Cambria County Metropolitan Planning Organization (Johnstown MPO)
- Metropolitan Planning Organization for Blair County (Altoona MPO)

Figure 2 shows a map of the various planning partner areas within the region.





Key Regional Stakeholders

TABLE 1: KEY REGIONAL STAKEHOLDERS

Organization Name	Organization Contact	Geographical Coverage	Roles/Responsibilities
Altoona MPO	Wes Burket wburket@blairplanning.org	Blair County	Transportation planning and development
Centre County MPO	Tom Zilla tzilla@crcog.net	Centre County	Transportation planning and development
FHWA PA Division	Phil Bobitz phillip.bobitz@dot.gov	Pennsylvania	Oversight of transportation engineering within the state
Johnstown MPO	Chris Allison callison@co.cambria.pa.us	Cambria County	Transportation planning and development
North Central RPO	Amy Kessler amy@ncentral.com	Cameron, Clearfield, Elk, Jefferson, McKean, and Potter Counties	Transportation planning and development
Northern Tier RPO	Brian Baker baker@northerntier.org	Bradford, Sullivan, Susquehanna, Tioga, and Wyoming Counties	Transportation planning and development
PennDOT Bureau of Maintenance and Operations	Doug Tomlinson (dtomlinson@pa.gov) Frank Cavataio (fcavataio@pa.gov) Pierce Sube (piercsube@pa.gov)	Statewide	Managing statewide transportation management and operations
PennDOT Center for Program Development and Management	Frank Hampton (fhampton@pa.gov) Carey Mullins (cmullins@pa.gov) Dean Roberts (deroberts@pa.gov)	Statewide	Liaisons between MPO/RPOs and PennDOT in transportation planning process
PennDOT District 2-0/ Central RTMC	Dennis Prestash dprestash@pa.gov	9 counties in central Pennsylvania	RTMC Manager/ROP regional champion
PennDOT District 3-0	Alan Keller alakeller@pa.gov	9 counties in north central Pennsylvania	District Traffic Engineer/ROP District champion
PennDOT District 9-0	John Ambrosini jambrosini@pa.gov	6 counties in south central Pennsylvania	District Traffic Engineer/ROP District champion
SEDA-COG MPO	Jim Saylor jsaylor@seda-cog.org	8 Central Pennsylvania counties covering parts of Districts 2 and 3	Transportation planning and development
Southern Alleghenies RPO	Brandon Peters bpeters@sapdc.org	Bedford, Fulton, Huntingdon, and Somerset Counties	Transportation planning and development
WATS MPO	Mark Murawski mmurawski@lyco.org	Lycoming County	Transportation planning and development

Beyond these key stakeholders, input was also provided by the following organizations and individuals:



TABLE 2: OTHER REGIONAL STAKEHOLDERS

Organization Name	Organization Contact	Geographical Coverage	Roles/Responsibilities
Area Transit Authority of Central Pennsylvania (ATA)	Dessa Chittester (dchittester@rideata.com) Rick Viglione (rviglione@rideata.com)	7 Central Pennsylvania counties covering parts of District 2-0	Regional transit organization
Centre Area Transportation Authority (CATA)	Greg Kausch gkausch@crcog.net	Centre County	Regional transit organization
Centre County	Jeff Wharran jawharran@centrecountypa.gov	Centre County	Director of Emergency Management
Juniata County	Brad Kerstetter bkerstetter@juniataco.org	Juniata County	Planning Director
Mifflin County	Brian Fleegal Mifflin County bfleegal@mifflinco.org		Supervisor, County 9-1-1
National Weather Service, State College	Barbara Watson barbara.watson@noaa.gov	Central Pennsylvania	Meteorologist-in-Charge for Central Pennsylvania forecast office
Pennsylvania Turnpike Commission	Todd Leiss tleiss@paturnpike.com	Statewide	Traffic Incident Management Coordinator
Penn State University	Penn State University Vikash Gayah gayah@engr.psu.edu State College		Assistant Professor of Transportation Engineering
Snyder County	Derick Shambach dshambach@snydercounty.org	Snyder County	Director of Emergency Management

Outreach for the ROP process consisted of both a steering committee and a stakeholder committee which met throughout the development of this document. The steering committee consisted of representatives from PennDOT Central Office, PennDOT Districts 2, 3, and 9, and FHWA. This group met prior to each round of stakeholder meetings to review and refine the message and material to be presented to the stakeholders. **Table 3** shows the list of steering committee activities.

TABLE 3: SUMMARY OF STEERING ACTIVITIES

Steering Round	Summary of Activities	Location	Date
1	 Overview of material to be presented at stakeholder meetings Discussion of needs identified in previous ROPs Discussion of PennDOT One Map 	PennDOT District 2-0	March 1, 2018
2	 Overview of material to be presented at stakeholder meetings Discussion of identified regional issues and needs Update on emerging technologies 	PennDOT District 2-0	May 11, 2018



Steering Round	Summary of Activities	Location	Date
3	 Overview of material to be presented at stakeholder meetings Discussed initial list of projects and the prioritization criteria for project ranking 	PennDOT District 2-0	August 2, 2018
4	 Refined final list of projects Discussed future ROP coordination and maintenance of document Discussed lessons learned 	PennDOT District 2-0	October 9, 2018

Stakeholder meetings were held in each of the three PennDOT Districts within the region. Each meeting was comprised of a presentation of information by the project team, followed by breakout sessions to receive input from the assembled stakeholders on each phase of the ROP development. **Table 4** shows the list of stakeholder activities.

TABLE 4: SUMMARY OF STAKEHOLDER ACTIVITIES

Stakeholder Round	Summary of Activities	Location	Date
	 Overview of TSMO, the previous District ROP, and process for the current ROP 	PennDOT District 9-0	March 13, 2018
1	Introduction to PennDOT One MapBreakout sessions discussing initial maps of One Map	PennDOT District 2-0	March 14, 2018
	data including bottlenecks, crash clusters, and notable special events	PennDOT District 3-0	April 18, 2018
	 Discussion of tools and strategies from the TSMO Guidebook 	PennDOT District 9-0	May 23, 2018
2	 Discussion of the role of traffic signal improvements and connected vehicle technologies in the ROP process 	PennDOT District 2-0	May 24, 2018
	 Breakout sessions discussing regional issues and needs which were developed based on One Map data and stakeholder input 	PennDOT District 3-0	June 14, 2018
	Discussion of potential ROP projects	PennDOT District 9-0	August 28, 2018
3	Discussion of prioritization and ranking of projects	PennDOT District 2-0	August 29, 2018
	 Discussion of how ROP will be incorporated into planning cycle in the future 	PennDOT District 3-0	August 30, 2018

Region's ITS and Operations Vision and Planning Process

The following sections provide an overview of the most recent LRTP for each of the Central RTMC Region's planning partners. For planning partner's that adopted the previous ROP for their particular PennDOT District, any completed ROP projects are noted within the planning partner boundaries.



Altoona MPO

The Blair County MPO adopted their latest LRTP in 2016. The plan was developed with the following transportation goals in mind:

- Improve the coordination of land use, infrastructure, and transportation planning throughout the County.
- Participate in local planning to improve the design and visual impact of high profile gateways and corridors.
- Pursue state and local funding for implementing the Blair County Greenways Plan, which integrates key destinations into a countywide greenway and trail network.

Safety recommendations in the Southern Alleghenies (PennDOT District 9) Regional Intelligent Transportation Systems (ITS) Architecture Plan have resulted in installation of dynamic message signs (DMS) along I-99, US 22, PA-764, and US 220.

To improve roadway system management and operations, the MPO adopted the Southern Alleghenies Regional Operations Plan (ROP) which covered PennDOT District 9 and was published in January 2008. This included installation of closed circuit television cameras (CCTV) to provide coverage of the following sections of highway:

- I-99 from US 22 to 17th Street
- Plank Road from the Meadows Intersection north
- 17th Street bridge over 10th Avenue to I-99
- Chestnut Avenue Juniata Gap Road to 8th Street Bridge
- 7th Street Bridge City of Altoona

The current LRTP included ITS improvements at the signalized intersection of Route 764 and Carson Valley Road which have since been installed.

Centre County MPO

The Centre County LRTP 2044 was adopted in 2015. The primary goals and objectives of the Centre County LRTP 2044 included:

- Economic Vitality—improves access and/or enhances freight movement to regional and national economic centers, encourages tourism, and encourages infill development.
- Safety and Security—reduces crash rates, reduces conflicts between motorized and non-motorized transportation modes, improves safety of intersections and roadway alignments, and improves the security of traveling public
- Preservation of the Existing Transportation System—prolongs useful life of the existing transportation system and infrastructure through reconstruction, rehabilitation, and preventative maintenance, rehabilitates and modernizes public transportation facility/fleet, and improves ride quality



- Integration and Connectivity of Transportation System—eliminates/overcomes barriers in key corridors, establishes/maintains intermodal connections, introduces new connections between existing travel patterns, and aligns residents with their destinations
- Efficient System Management and Operation—reduces congestions, improves Levels of Service, reduces travel times, increases public transportation service and capacity, and improves system functionality
- Consistency with Planned Growth and Development Areas—consistent with County, Regional and Municipal Comprehensive plans and associated documents, improves/supports the existing transportation infrastructure in existing and planned growth areas, promotes Smart Growth Principles, avoids negative impacts on communities

To improve roadway system management and operations, the MPO adopted the District 2-0 Regional Operations Plan (ROP) as published in January 2008. This included installation of closed circuit television cameras (CCTV) to provide coverage of the following sections of highway:

- I-80 @ Exit 158 Milesburg
- I-80 @ Exit 161 Bellefonte

Highway Advisory Radios (HAR) were deployed to disseminate Traveler Information at key locations and junctions to close ITS equipment gaps at the following locations:

- PA-26 & Zion Road
- US 220

Johnstown MPO

The Cambria County LRTP was adopted in 2016. The primary needs addressed in the Cambria County LRTP 2015-2040:

- Need for better transit connections between major community hubs
- Need for better sidewalks, crosswalks, and pedestrian signals.
- Interest in more bicycle and pedestrian trails and interconnection of existing trials as a regional system.
- Declining air passenger services at John Murtha Johnstown-Cambria County Airport.
- Lack of commuter (one-day roundtrip) passenger rail service to Pittsburgh.
- Poor highway access north to I-80 US 219 from Carrolltown north to DuBois and Interstate 80 is a 60-mile, two-lane rural highway.
- Desired interstate status for US 219.
- Poor east-west highway access for the Johnstown area

To further improve the roadway system management and operations, Cambria County implemented the recommendations of the Southern Alleghenies ROP plan for traffic management of PennDOT District 9-0:

• Install DMS, closed-loop traffic signal systems, and CCTV along Scalp Avenue



- Install DMS, CCTV, and closed-loop traffic signals along US 22
- Install DMS and CCTV along PA-56 and PA-403 at Conemaugh Gap
- Install DMS, HAR, and CCTV along US 22
- Install DMS, HAR, CCTV along PA-56 in Johnstown

Since publication of the LRTP, the Scalp Avenue and US 22 ITS improvements have been completed and the US 22 signal improvements are in construction.

North Central RPO

The North Central PA Commission adopted its current LRTP in July 2017 with a planning horizon year of 2045. Under the goal of "promoting efficient system management and operation" the North Central LRTP set the objective to leverage innovations in technology and procurement for improved traffic management, congestion reduction, and safety enhancements. To do this, the North Central LRTP proposes:

- Update the region's roadway functional classification network and National Highway System routes.
- Evaluate potential for alternative intersection improvements during design phases.
- Promote public-private partnerships to distribute traveler information.
- Remain abreast of developments regarding connected and autonomous vehicles and other developing technologies affecting transportation.
- Improve signal timing by adding protective left-turn phases, improving clearance intervals, and coordinating signals.
- Develop a clearly-defined process for the bonding of local roads.
- Access management standards for major collector and arterial streets should be implemented to
 preserve the capability of a roadway to enhance traffic flows, minimize vehicle conflicts, and
 improve pedestrian safety.
- Encourage multi-municipal collaboration and resource sharing.
- Support the development and execution of Maintenance and Operations agreements between municipalities and PennDOT for traffic signals.
- Upgrade existing traffic signals with audible pedestrian signals and countdown pedestrian signals and Americans with Disabilities Act (ADA) features where feasible.
- Develop a signal retiming and optimization program to improve arterial corridor operations.

Northern Tier RPO

The Northern Tier Regional Planning & Development Commission (NTRPDC) LRTP was adopted in 2015. The plan was developed focusing on the following goals:

- Improve driver navigation.
- Reduce crashes and crash severity.



- Reduce road and bridge infrastructure impacts on waterways, floodplains, and wildlife.
- Reduce maintenance costs.
- Improve infrastructure to serve businesses.
- Improve safety.
- Improve design to current standards for modern vehicles, modern speeds.
- Improve asset management.
- Reduce congestion at known bottlenecks.
- Evaluate transportation improvements periodically after completion to ensure that they are achieving the intended results.
- Improve mobility for all modes.
- Enhance communities.
- Increase the number of highways that receive priority maintenance, especially with regard to winter travel reliability.
- Increase Interstate system access, particularly in support of economic development.
- Improve highway access and access management.
- · Expand mobility choices.
- Increase access to fuel choices and efficiency.

SEDA-COG MPO

The SEDA-COG Metropolitan Planning Organization's LRTP was adopted in 2016, focusing on the eight-county SEDA-COG region. In many significant ways, the SEDA-COG MPO region finds itself in a transitional period, starting with the designation of the MPO in 2013 and continuing reactivation of the Central Susquehanna Valley Transportation (CSVT) project, new transportation funding through Act 89, and more prescriptive project programming philosophies, among other emerging economic and demographic trends.

The SEDA-COG LRTP proposes corridor modernization—focusing on corridors that cross jurisdictional centers and modernizing them to better serve communities, region, and economic development centers. This corridor modernization specifically focuses on the implementation of traffic signals and ITS devices. Specific strategies proposed include:

- Investigation of a TIP line item for traffic signals, funded by state and federal sources.
- An inventory of both traffic signal operation needs and ITS-related needs.

Southern Alleghenies RPO

The Southern Alleghenies Rural Planning Organization LRTP was adopted in 2017.



The Southern Alleghenies RPO LRTP references the Southern Alleghenies ROP—outlining transportation operations projects, programs, and policies to be implemented in the six-county Southern Alleghenies region over a twelve-year time frame. The following CCTVs were deployed throughout Southern Alleghenies.

- Three (3) CCTV cameras on US 30 in Bedford
- One (1) CCTV camera on US 30 in Fulton
- One (1) CCTV camera on US 22 in Huntingdon
- One (1) CCTV camera on PA-453 in Huntingdon

DMS were placed on US 30, I-70, PA-56, I-99, SR 8007, US 22, and PA-453 in Bedford, Fulton, and Huntingdon Counties.

The 2008 Southern Alleghenies ROP recommended that the Southern Alleghenies region:

- Establish dedicated funding for ITS
- Maximize the benefits of the TMCs
- Better maintain and manage existing equipment
- Expedite the communication line request process
- Permit the use of wireless communication systems
- Improve guidance on incident management protocols
- Integrate reporting systems.

The Southern Alleghenies region is currently funding the traffic signal system through two programs providing funds to local government agencies for traffic signal improvements; Automated Red Light Enforcement (ARLE) and Green Light-Go.

WATS MPO

The WATS Long Range Transportation Plan issued a draft update in 2018 which is anticipated to be adopted in December 2018. It encompasses the entire geographic area of Lycoming County. The primary vision and goals of the WATS LRTP 2018-2038 are to:

- Ensure adequate maintenance and preservation of existing transportation system
- Promote efficient transportation system management and operations
- Enhance integration and connectivity of the transportation system
- Ensure transportation investments protect and enhance the environment, promote energy conservation, promote consistency with the state and local planned growth and improve quality of life.
- Increase accessibility and mobility options for people and freight



- Increase transportation system safety and security for all users
- Ensure transportation investments support overall economic development that enables global competitiveness, productivity and efficiency.

Through the goal of "promote efficient transportation system management and operations" the WATS LRTP set out to implement the enhancements laid out in the 2007 Regional Operations Plan, through the deployment of ITS equipment and related projects to improve incident management, response and provide up to date information for motorists. This includes:

- · Properly maintaining and improving traffic signal systems
- Maximizing the use of public transportation, shared ride, park-and-ride, carpool/vanpool and rail
 freight modal alternatives to reduce traffic congestion and travel times, improving levels of service
- Implement corridor access management recommendations along US 220 between Jersey Shore
 and Williamsport and along PA-405, SR 2014 (John Brady Drive) and US 220 in the MuncyHughesville growth area to reduce/consolidate private drive access resulting from new significant
 development patterns to preserve the operational integrity of these high growth corridors
- Assessing the impact of the Marcellus gas exploration activity through traffic count monitoring, data collection, and analysis

Summary of Planning Horizon Times

Each planning organization works on its own schedule for releasing their LRTPs, with each group releasing an updated document approximately every five years. **Table 5** shows the current LRTP planning years and the anticipated year for their next update.

TABLE 5: LRTP PLANNING YEARS

Organization Name	Current LRTP Planning Years	Anticipated Year for Next Update
Altoona MPO	2015-2040	2020
Centre County MPO	2015-2044	2020
Johnstown MPO	2015-2040	2020
North Central RPO	2017-2045	2022
Northern Tier RPO	2015-2040	2020
SEDA-COG MPO	2016-2040	2021
Southern Alleghenies RPO	2017-2041	2022
WATS MPO	2018-2038	2023



Chapter 2. Existing Regional Demographics and Transportation Elements

Existing Key Transportation Elements

Roadway Network

The roadway network in the Central RTMC Region includes interstates, freeways, arterials, collectors, local, municipal, and other agency roads. The Region has approximately 11,500 PennDOT-owned roadway miles under its jurisdiction, which carry over 30,000,000 daily vehicle miles traveled (DVMT). The lineal miles to DMVT ratio of 2,627 DMVT/lineal miles is lower than the statewide average ratio of 5,262 DVMT/lineal miles, which reflects the rural nature of the region.

As reported in PennDOT's 2016 Highway Statistics, the Central RTMC Region contains 29,211 linear miles of roadway, signifying 24.3% of the Commonwealth's total linear mileage.

DVMT/Lineal Linear Miles District DVMT Miles Ratio District 2-0 Total 3,484.02 10,138,218 2,910 **District 3-0 Total** 4,244.31 11.192.811 2.637 **District 9-0 Total** 3,747.87 8,817,504 2,353 **Central RTMC** 11,476.20 30,148,533 2,627 **Region Total Statewide Total** 39,743.32 209,129,170 5,262

TABLE 6: CENTRAL RTMC REGION LINEAR MILES

Transit Service

The region is served by multiple transit systems offering fixed route service and demand responsive service. The following agencies provide fixed route and demand responsive transit service in the region:

- Altoona Metro Transit (AMTRAN)
- Area Transportation Authority of North Central Pennsylvania (ATA)
- Cambria County Transit Authority (CamTRAN)
- Centre Area Transportation Authority (CATA)
- Centre County Office of Transportation Services
- Fullington Trailways
- Huntingdon, Bedford, Fulton Area Agency on Aging
- Lower Anthracite Transportation System
- Mifflin-Juniata Area Agency on Aging (MJAAA)
- rabbittransit
- River Valley Transit



- Somerset County Transportation System
- STEP, Inc.

Airports

There are 27 public airports operating in the region:

- Albert Airport in Clearfield County
- Altoona Blair County Airport (limited passenger service)
- Bedford County Airport
- Bellefonte Airport in Centre County
- Bloomsburg Municipal Airport
- Bradford Regional Airport in McKean County (limited passenger service)
- Cambria County Airport (limited passenger service)
- Centre Airpark in Centre County
- Clearfield Lawrence Airport in Clearfield County
- Danville Airport
- DuBois Regional Airport in Jefferson County (limited passenger service)
- Ebensburg Airport in Cambria County
- Mid-State Airport in Centre County
- Mifflin County Airport in Mifflin County
- Mifflintown Airport in Juniata County
- Northumberland County Airport
- Penn's Cave Airport in Centre County
- Penn Valley Airport
- Ridge Soaring Gliderport in Centre County
- Somerset County Airport
- St. Mary's Municipal Airport in Elk County
- Stottle Memorial in Juniata County
- Sunbury Airport
- Sunbury Seaplane Airport
- University Park Airport in Centre County (regular passenger service)
- William T. Piper Memorial Airport in Clinton County



• Williamsport Regional Airport (regular passenger service)

Tourist and Travel Destinations

The Central RTMC region is also home to tourist and travel destinations including:

TABLE 7: CENTRAL RTMC REGIONAL ATTRACTIONS

Destination	
Туре	Name
	Clyde Peeling's Reptiland
Amusement	DelGrosso's Amusement Park
Parks	Knoebels Amusement Resort
	Lakemont Park
	Treasure Castle Playland
Cause and	Coudersport Ice Mine
Caves and	Lincoln Caverns & Whisper Rocks
Mines	Penn's Cave & Wildlife Park
	Woodward Cave
	1 st Summit Arena
	BB&T Ballpark
	Beard Field – Nittany Lion Softball Park
	Beaver Stadium
	Bryce Jordan Center
	Galactic Ice Rink
	Heindl Memorial Field
Sporting	Little League World Series
Events/Facilities	Medlar Field at Lubrano Park
Events, ruenties	North Central Recreation Center Ice Skating Rink
	Pegula Ice Arena
	Penn State Recreation Hall
	Peoples Natural Gas Field Point Stadium
	Port Royal Speedway
	Selinsgrove Speedway Showers Field
	Veterans Memorial Field
	Bloomsburg University
	Bucknell University
	Juniata College
	Lock Haven University
	Lycoming College
	Mansfield University
Universities and	Mt Aloysius College
Colleges	Pennsylvania College of Technology
_	PSU-University Park (main campus)
	PSU-Altoona
	St Francis University
	Susquehanna University
	University of Pittsburgh-Bradford
	University of Pittsburgh-Johnstown
	January of Fictoral gri John Stown



Destination	
Type	Name
туре	Name
Entertainment and Special Events	Altoona Mirror Keystone Country Festival Bedford County Fair Bedford Fall Foliage Festival Benezette Elk Viewing Bloomsburg Fair Cambria County Fair Centre County Grange and Encampment Fair Central Pennsylvania Festival of the Arts Downtown DuBois Farmers Market Downtown State College Farmers Market Discovery Space Elk Expo Elysburg Haunted House People's Choice Festival of Pennsylvania Punxsutawney Phil Ridgway Chainsaw Carving Rendezvous Thunder in the Valley
Parks and Recreation	Zippo/Case Museum Austin Dam Bald Eagle State Park Black Moshannon State Park Blue Knob All Seasons Resort Bodine Park Canoe Creek State Park Centralia Cherry Springs State Park Clearfield County Fair & Park Columbia Creek Farms Cowans Gap State Park Curwensville Lake Elk Country Visitors Center Evansville Motocross Park Fisherman's Paradise Flight 93 Memorial Greater Renovo Area Heritage Park Greenwood Furnace State Park Hiawatha Paddlewheeler Hidden Valley Resort Hyner Run State Park Kettle Creek State Park Kiess Memorial Park Kinzua Dam Kinzua State Park and Skywalk Little Buffalo State Park Little Pine State Park Millbrook Marsh Nature Center Montour Preserve Morrison Cove Memorial Park



Destination Type	Name			
Ole Bull State Park Prince Gallitzin Park Raymond B. Winter State Park Raystown Lake Ricketts Glen State Park Seven Springs Mountain Resort Shaver's Creek Environmental Center Shawnee State Park Shikellamy State Park Susquehanna State Park Treasure Lake Trough Creek State Park Sinnemahoning State Park Whipple Dam State Park Worlds End State Park				
Others	Allegheny Portage Railroad National Historic Site Altoona Railroaders Memorial Museum Birdsong Winery & Vineyards Blair County Convention Center Eisenhower Auditorium Endless Mountains War Memorial Museum Frank J. Pasquerilla Conference Center Freas Farm Winery Horseshoe Curve National Historical Landmark Jaffa Shrine Center Johnstown Convention and Visitors Bureau Johnstown War Memorial Logan Town Center Logan Valley Mall Lycoming County Historical Society & Taber Museum Mishler Theatre Mount Nittany Vineyard & Winery Penn State Palmer Museum of Art The Pioneer Tunnel Pennsylvania Lumber Museum World of Little League Museum			

Major Employers

Penn State University is the overwhelmingly largest employer in Centre County and one of the largest in the whole region. The other top employers are medical centers with multiple locations throughout the region. These top employers can be found in **Table 8**.



TABLE 8: MAJOR EMPLOYERS IN REGION

Employer	Location	Number of Employees
Conemaugh Health System	Johnstown and other locations in west central PA	4,500
Geisinger Health System	Danville (headquarters), plus other locations throughout central and northeastern PA	30,000
Penn Highlands Health Network	DuBois, Clearfield, and St Marys	3,500
Penn State University	University Park	17,000
Susquehanna Health System	6 locations, including Williamsport, Muncy, and Lock Haven	5,100

In addition to the top employers listed above, the following comprise some of the other important employers in the region:

- Other medical centers
- Other educational institutions
- Walmart
- Sheetz
- Wise Foods
- Local, State, and Federal Government
- Various agriculture, manufacturing, lumber, and shale gas businesses

Demographics

The following tables display the demographic comparisons of Central RTMC Region in comparison to Pennsylvania and the United States.

TABLE 9: DISTRICT POPULATIONS

District	Population	Percent of Regional Total
District 2-0	447,046	32.2%
District 3-0	490,644	35.4%
District 9-0	449,229	32.4%
Total Population in the Region	1,386,919	

(SOURCE: US CENSUS BUREAU, 2012-2016 AMERICAN COMMUNITY SURVEY 5-YEAR ESTIMATES)



TABLE 10: COMPARISON OF KEY DEMOGRAPHICS

Demographic Factor	District 2-0	District 3-0	District 9-0	Pennsylvania	United States
Total Population	447,046	490,644	449,229	12,783,977	318,558,162
% Minority Population	4.5%	5.1%	2.5%	18.7%	26.7%
Median Age (In Years)	42.8	43.0	44.2	40.6	37.7
Mean Family Size	2.96	2.94	2.92	3.10	3.24
Per Capita Income	\$23,905	\$25,619	\$23,673	\$30,137	\$29,829
Commuting Pattern	District 2-0	District 3-0	District 9-0	Pennsylvania	United States
Total Workers 16 & Over	197,232	215,634	190,579	5,922,289	145,861,221
% Commuters Driving Alone	78.7%	79.5%	81.0%	76.5%	76.4%
% Commuters Carpooling	11.0%	9.2%	10.4%	8.5%	9.3%
% Commuters Using Public Transportation	0.7%	0.5%	0.4%	5.6%	5.1%
Mean Travel Time to Work (Minutes)	22.7	23.2	25.9	26.5	26.1

(SOURCE: US CENSUS BUREAU, 2012-2016 AMERICAN COMMUNITY SURVEY 5-YEAR ESTIMATES)

TSMO Roadway Tiering System

As with any planning effort, it is important to define the scope of the roadway network. With input from statewide and District-level PennDOT representatives, as well as from planning partners, a roadway tiering system was developed to facilitate TSMO planning efforts, shown in the following table.

TABLE 11: ROADWAY TIERING SYSTEM

Road Type	Tier	Criteria		
Limited	1A	AADT > 75,000		
Access	1B	AADT between 50,000 and 75,000		
(NHS)	1C	AADT < 50,000		
Non-Limited	2A	AADT > 25,000		
Access	2B	AADT between 10,000 and 25,000		
(NHS)	2C	AADT < 10,000		
	3A	AADT > 10,000		
Non-NHS	3B	AADT between 2,000 and 10,000		
	3C	AADT < 2,000		

The intent of the tiering system is to organize the roadway network into groups with similar characteristics and operational needs. This helps to consistently define expectation for management and operations across the state. While the National Highway System (NHS) roadway types are higher-order roadways with



generally higher traffic volumes, the tiering classifications are not intended to dictate specific solutions or levels of funding.

Corridors and Areas of Transportation Significance

As noted earlier, the region has a predominately rural character. Major highway corridors serve to connect urbanized areas and industries within the region to population centers and markets in much wider areas. The following corridors were identified as serving these purposes for the Central RTMC Region.

TABLE 12: CORRIDORS AND AREAS OF TRANSPORTATION SIGNIFICANCE

Class	Route	County	Average Daily Traffic	TSMO Tier	511 Network	Notes and Considerations
Interstates	TURN PIKE	Bedford Fulton Huntingdon Somerset	33-37K 23-25K 24-25K 33-36K	1C	Yes	 East-west toll facility connecting Philadelphia and Ohio Significant commerce activity
	TO INTERSTATE	Bedford Fulton	7-8K 7-9K	1C	Yes	 Generally east-west interstate which runs from Baltimore to Utah Overlaps with I-76 (Pennsylvania Turnpike) from Breezewood to New Stanton Significant commerce activity
	INTERSTATE 80	Centre Clearfield Clinton Columbia Montour Northumberland Union	10-13K 10-15K 10-13K 16-24K 15-25K 14-16K 10-15K	1C 1C 1C 1B,1C 1B,1C 1C	Yes	 East-west interstate connecting Northeast (NYC) and Midwest High percentage of interstate and inter-regional travelers Significant commerce activity
	INTERSTATE 99	Bedford Blair Centre	6-9K 6-21K 8-20K	1C 1C 1C,2A	Yes	 North-south interstate which currently runs from Bedford to I-80 Provides access from I-76 (Pennsylvania Turnpike) to Altoona and State College
	INTERSTATE 180	Lycoming Northumberland	8-24K 7-9K	1B,1C 1C	Yes	 Connects I-80 with Lycoming County and Williamsport Provides connection from I-80 to US 15 and US 220
U.S. Routes	(<u>11</u>)	Columbia Juniata Montour Northumberland Snyder Union	10-17K 13K 11-19K 11-18K 13K-40K 18K	1C,2B 2B 2B 2B 1C,2A,2B 2B	Partial	 North-south highway which runs from Louisiana to Quebec, Canada Connects many population centers through central Pennsylvania



Class	Route	County	Average Daily Traffic	TSMO Tier	511 Network	Notes and Considerations
U.S. Routes	15)	Juniata Lycoming Snyder Tioga Union	12-13K 6-15K 9K 2-6K 7-14K	2B 1C,2A 2B 1C 1C,2A	Yes	 Facility type varies Connects south central PA with New York state Seasonal RV and camper traffic Part of Strategic Highway Network (STRAHNET) which allows for emergency mobilization and peacetime movement of military personnel, equipment, and commodities
	22	Blair Cambria Huntingdon Juniata Mifflin	2-13K 6-12K 4-13K 7-11K 3-13K	1C,2B,2C 1C,2A,2B 2B,2C 1C 1C 1C,2C	Partial	 East-west highway which runs from New Jersey to Ohio One of the original US highways Mix of limited access and arterial highway Primary route between Pittsburgh and major population centers in central Pennsylvania
	30	Bedford Fulton Somerset	1K-17K 2K-5K 2K-5K	2C,3A,3B 2C 2C	No	 US route that spans the country from New Jersey to Oregon Locally, it generally parallels the Pennsylvania Turnpike through most of the region
	219	Cambria Clearfield Elk McKean Somerset	2-15K 1-14K 3-10K 3-12K 1-9K	1C,2C 2B,2C 2B,2C 1C,2B,2C 1C,2B,2C	Partial	 Spur of US 19 which runs north-south from Virginia to New York state Varies from 4-lane limited access to 2-lane highway New section of limited access will be completed in 2018 between Somerset and Meyersdale
	220	Bedford Bradford Clinton Lycoming Sullivan	2-7K 1-13K 5-10K 10-14K 2-4K	1C,2C 1C,2B,2C,3A, 3B 1C,2C 1C,2A,3B 3B	Partial	 Facility varies from limited access to two-lane Connects to Lock Haven and State College to the west from Williamsport Connects to New York state from Williamsport to the northeast and through the Northern Tier region
	322	Centre Clearfield Juniata Mifflin	4-17K 1-17K 7-11K 8-13K	1C,2B,2C 2B,2C,3B,3C 1C 1C,2B	Partial	East-west highway running from Cleveland to New Jersey Regionally, it connects Harrisburg to State College and Clearfield



Class	Route	County	Average Daily Traffic	TSMO Tier	511 Network	Notes and Considerations
U.S. Routes	BUSINESS 322	Centre	5-21K	2A.2B,2C	No	 Business loop of US 322 which connects to I-99 Major route through State College Known as Atherton Street and Boal Avenue
PA State Routes	26	Centre	10-23K	2A,2B	No	 Portion of this state highway which runs through the State College area Provides connections between US 322, Atherton St, and PA-150
	56	Bedford Cambria Somerset	2-7K 4-11K 3-7K	1C,2C,3A,3B 1C,2A,2B,2C 2B,2C	No	 Generally east-west highway between New Kensington and Bedford Main connection to Johnstown
	147	Northumberland	1-17K	1C,2B,2C,3B, 3C	Yes	 Connects US 11 near Northumberland to I-80 and I-180 Used as a connection from I-80 west to I-81/ I-78
	255	Clearfield Elk	4-14K 4-8K	3A,3B 3A,3B,3C	No	Major route through DuBoisConnects DuBois to St Marys and points north

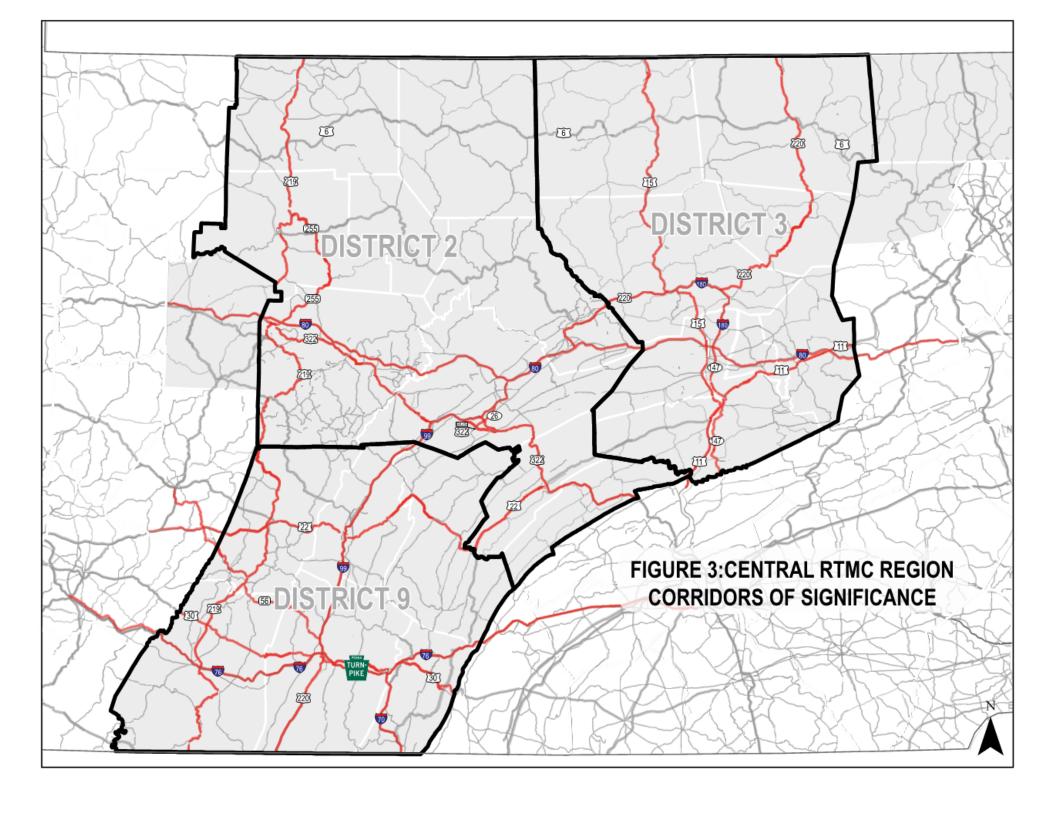
I-80 extends through the Region approximately 150 miles in the east-west direction. I-80 carries the most traffic of any roadway in the Central RTMC Region with an Average Daily Traffic (ADT) of approximately 25,000 vehicles. Connecting the Pennsylvania Turnpike (Interstate 70-76) in Bedford with I-80 (northeast of Bellefonte), I-99 is another growing Interstate corridor. Also known as the Appalachian Thruway and the Bud Shuster Highway, it is the first Interstate highway to have its designation written into law. A high-speed interchange is planned to complete the connections between I-99 and I-80. I-99 is also planned to be a Technology Corridor for testing of Connected and Autonomous Vehicle (CAV) and ITS technologies.

US 22 and US 322 provide the main east/west non-interstate highways through the region. The routes overlap between Harrisburg and Lewistown. To the west, US 322 runs through State College and Clearfield while US 22 runs by Altoona on the way towards Pittsburgh. US routes 11, 15, 219, and 220 all travel generally north/south from Maryland north to New York state. US 30 runs east-west through the region, generally paralleling the Pennsylvania Turnpike.

Some of the major state routes in the region include PA-26, PA-56, PA-147, and PA-255. PA-26 runs through State College, connecting it to US 322 and other state routes. PA-56 provides a connection between I-99 and Johnstown. PA-147 runs along the Susquehanna River connecting Harrisburg and I-80. PA-255 is the major route through DuBois, running north to St Marys.

A map of the Corridors of Significance is included as **Figure 3**.





Regional TSMO Elements

The Central Region has a growing assortment of ITS devices and other TSMO elements throughout the Districts, including CCTV, DMS, highway advisory radio (HAR), and roadway weather information systems (RWIS). The hub for the operation of these devices is the Central Regional Traffic Management Center (RTMC), located in the PennDOT District 2-0 office in Clearfield. The RTMC is a central location for the collection, processing, and dissemination of information use for management activities throughout the Central Region. The RTMC opened in August 2016, operating with a greatly increased staff as compared to the previous temporary traffic management center.



From the RTMC, PennDOT personnel have access to a variety of ITS devices such as DMS, CCTV, RWIS, and HAR. These devices are largely located on the region's interstates (I-80 and I-99) as well as major arterials such as US 22, US 322, and US 219. At this time, the non-interstate device locations are, for the most part, located in the vicinity of the more populous areas such as Altoona and State College with sporadic coverage in more remote areas such as the southern portion of District 9 and the northern portions of Districts 2 and 3.

A summary of the ITS elements in the region can be found in **Table 13** and a map showing CCTV, DMS, RWIS, HAR, and radar detectors has been included as **Figure 4**.



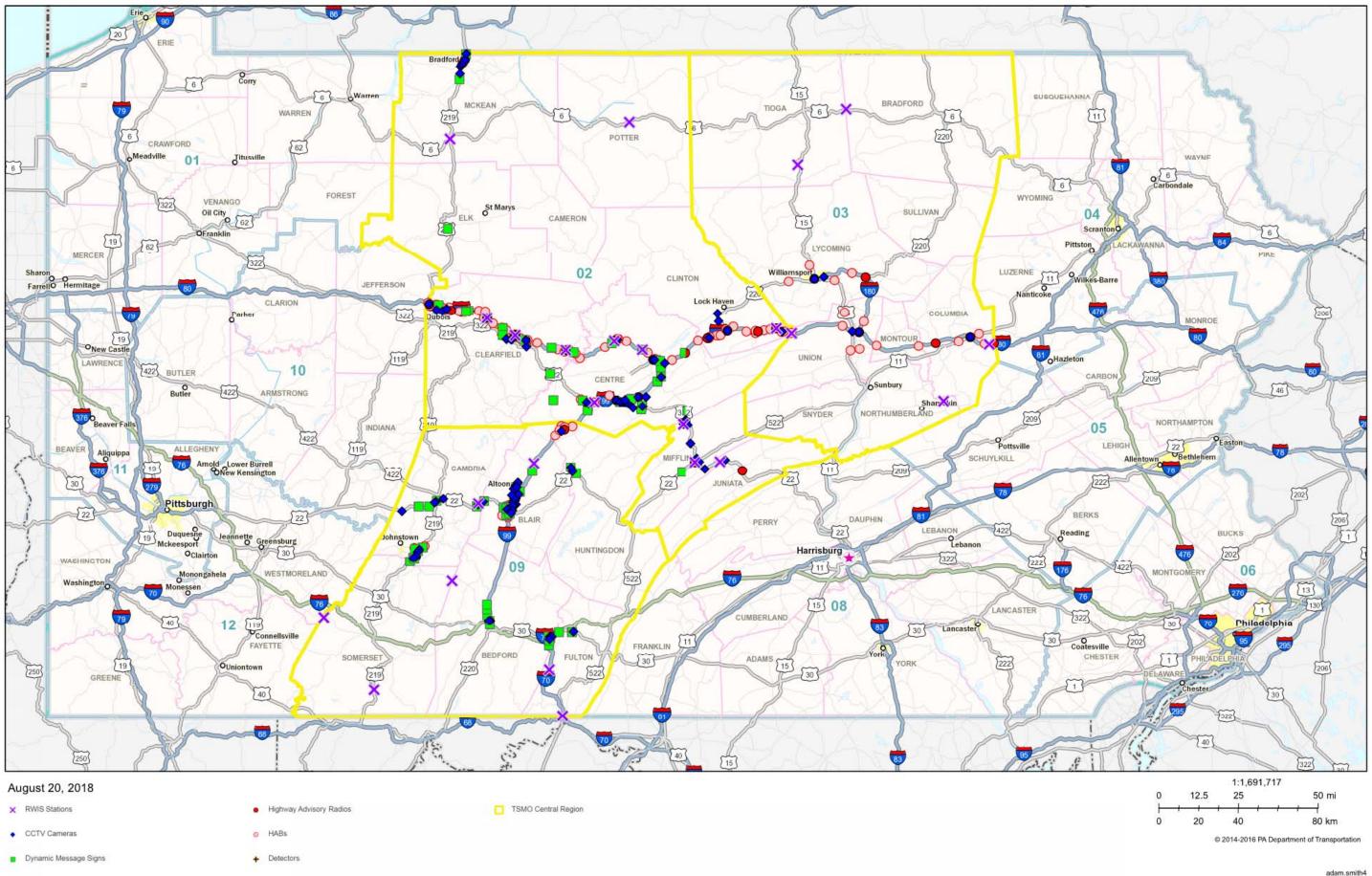
TABLE 13: CENTRAL REGION ITS ELEMENTS

ITS Device	Number of Devices
CCTV	105
DMS	108
RWIS	18
HAR Transmitters	29
HAR Beacons	85
Radar Detectors	40
Traffic Signals	1,042
Traffic Signal Systems	126
Bridge De-Icing	2
Flashing Warning Devices	39
Communications Hubs	7
High Cross Winds Warning	1
Queue Detection	2
Truck Warning	1
Low Visibility Warning	1
Speed Detection and Feedback	1
Portable CCTV	4

(SOURCE: PENNDOT ITS MASTER DEVICE LIST, AND PENNDOT TSAMS WEBSITE)



Figure 4: Central Region ITS Devices



PennDOT

Chapter 3. Existing and Future Operations

TSMO Mapping

This section provides information documenting and summarizing the region's existing and future operations performance. Much of this data has been culled from PennDOT One Map, a web-based interactive GIS mapping application. Through this new website, PennDOT has aggregated traffic operations metrics, crash clusters, and many other data from a variety of sources. This powerful tool provides PennDOT and their planning partners with the ability to identify and investigate problem areas in a continuing process, planning for new and changing needs as they develop.

Existing Corridor Performance

Mobility

The Central Region is largely rural so does not see widespread recurring congestion. However, there are corridors that incur noticeable vehicular delay in urbanized areas such as State College, as well as areas where regional corridors transition between limited access and signalized arterial roadways. Some of the most significant recurring congestion occurs on the following roadways:

- Atherton Street (SR 3014) in State College
- I-80 Exit 161 at PA-26
- PA-255 in DuBois
- Plank Road (SR 1001) in Altoona, Logan Township, and Allegheny Township
- US 11 corridor near Shamokin Dam
- US 15 in Lewisburg
- US 322 in Philipsburg and Potters Mill

The Central Susquehanna Valley Transportation Project is currently in construction in the vicinity of Shamokin Dam, south of Lewisburg. This long-term construction work is impacting traffic through the region and, upon its completion, should greatly relieve the current congestion with the additional roadways being built.

Measures of traffic congestion are calculated from third party probe data, which aggregates speed and travel time data from a sampling of vehicles throughout the roadway network. Two distinct measures of congestion are Bottleneck Rankings and TomTom Travel Time Ratios, which have been aggregated in One Map. Bottleneck Rankings are derived from the RITIS PDA Suite based on INRIX probe speed data, with a bottleneck occurring whenever the speed is less than 60% of the estimated free flow speed. These bottlenecks are ranked by delay, which is weighted by volume, queue length, magnitude of speed drop, and duration. This is a valuable piece of data but the following limitations should be kept in mind when analyzing Bottleneck data:



- Free flow speeds are determined by INRIX, which in some cases might be based on limited data sets
- Low volume periods may use historical average speeds when there aren't enough probe vehicles
- Non-NHS roadways do not have volume data in RITIS, so delay cannot be calculated

To augment the bottleneck data, travel time ratio data was also considered, derived from anonymized data pulled from TomTom's navigation devices, in-dash systems, and apps. The travel time ratio compares actual travel times to free-flow travel times. This data is presented as four different tiers of severity within One Map.

The maps provided below show both the Top 50 Central Region Bottlenecks and the TomTom Travel Time Ratio displayed in some of the region's most congested areas. Not that the maps do not represent the actual length of bottlenecks, only the length of the segment of road where the bottleneck occurred.

- State College (see Figure 5)
- Danville (see **Figure 6**)
- Lewisburg (see **Figure 7**)
- Central Susquehanna Valley (see **Figure 8**)
- Williamsport (see **Figure 9**)
- Altoona (see **Figure 10**)
- Johnstown (see Figure 11)

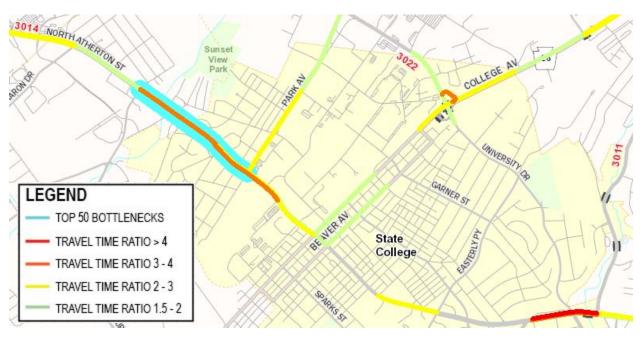


FIGURE 5: STATE COLLEGE CONGESTION MAP





FIGURE 6: DANVILLE CONGESTION MAP

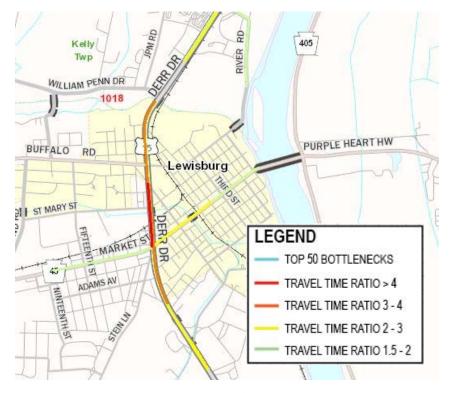


FIGURE 7: LEWISBURG CONGESTION MAP



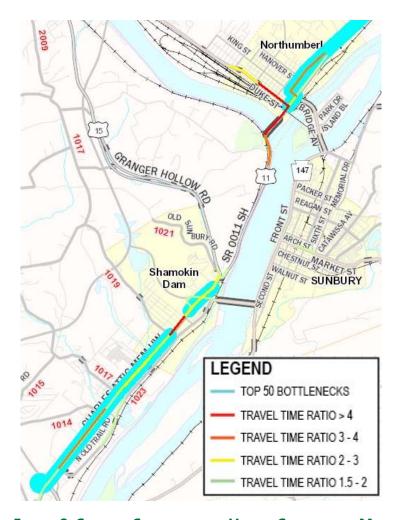


FIGURE 8: CENTRAL SUSQUEHANNA VALLEY CONGESTION MAP

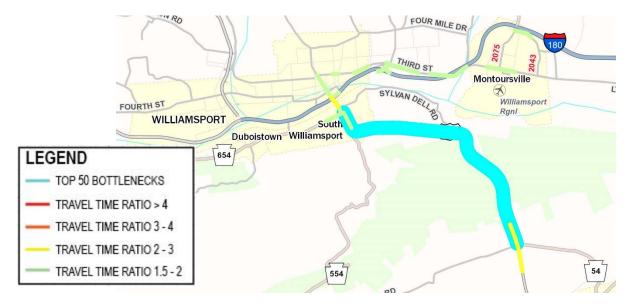


FIGURE 9: WILLIAMSPORT CONGESTION MAP



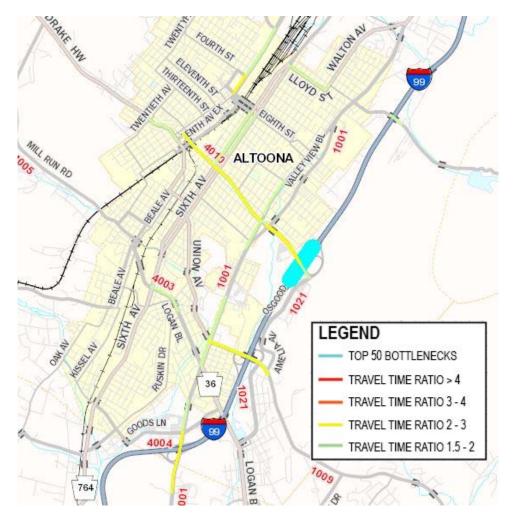


FIGURE 10: ALTOONA CONGESTION MAP



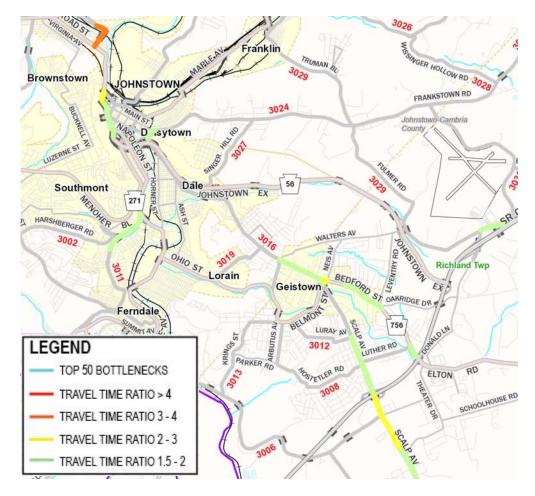


FIGURE 11: JOHNSTOWN CONGESTION MAP

Traveler Information and Situational Awareness

Much of the congestion in the Central Region occurs due to weather, incidents, and special events. In these cases, getting information to the operators in the RTMC and to the travelers on the roadways is vital to minimize impacts. The region has made great advancements in deploying ITS devices to assist in acquiring and disseminating important information during these events.

Closures on the region's interstates, particularly on I-80, due to weather and incidents have a profound effect on the parallel corridors. These nearby routes struggle to handle the high volumes rerouted from the interstates, often causing severe congestion until operations on the interstate are restored.

Special events problems are most noticeable around State College due to the urbanized area surrounding the PSU campus and the many special events that occur there. Penn State football games at Beaver Stadium provide the most intense traffic impacts on the region but the campus plays host to a frequent assortment of sporting events, concerts, and other events. Student move-in and move-out days (occurring in the fall and spring, respectively) also create significant traffic impacts.

Other notable special events in the Central Region from a traffic perspective include:



- Little League World Series, Williamsport
- County fairs, particularly in Clearfield and Bloomsburg
- DelGrosso's Park, amusement park outside of Altoona

Safety

Crashes are one of the primary concerns in the region and one of the most frequent causes of congestion. Weather-related crashes are a concern throughout the region but are noticed particularly along I-80 due to the high volumes and particularly the high volumes of truck traffic. A series of winter-related crash clusters is found in the section of I-80 between State College and Clearfield. Clusters of curved road crashes are widely spread throughout the region with the many windy, rural roads. Rear-end crashes and intersection crashes are noticeable in urbanized areas along their signalized corridors. A few corridors with the highest clusters of these crashes are:

- Atherton Street (SR 3014) in State College (see Figure 12)
- DuBois Avenue (PA-255) in DuBois
- PA-150 from Mill Hall to Lock Haven
- US 11 from Selinsgrove to Northumberland and in Bloomsburg (see Figure 15)
- Fourth Street (SR 2014) in Williamsport (see Figure 14)
- 17th Street (SR 4010) and Plank Road/Pleasant Valley Blvd. (SR 1001) in Altoona (see **Figure 13**)

Overall, some of the highest crash rates in the region occur on the following routes:

- Beaver Avenue (PA-26) in downtown State College (see **Figure 12**)
- Atherton Street (SR 3014) at University Drive (SR 3018) and Branch Road (SR 3011) in State College (see **Figure 12**)
- Washington Boulevard (SR 2016) near Northway Road in Williamsport (see Figure 14)
- Market Street (SR 2023) in downtown Williamsport (see **Figure 14**)
- Valley View Boulevard/Pleasant Valley Boulevard (SR 1001) at 17th Street (SR 4010) in Altoona (see **Figure 13**)
- Woodbury Pike (PA-164) near PA-36, south of Altoona (see Figure 13)

PennDOT One Map provides crash data based on source information from CDART, the Crash Data Analysis and Retrieval Tool. This is a web-based query tool for PennDOT personnel which pulls together detailed information on reportable crashes. Reportable crashes are classified as incidents which result in an injury or where at least one of the involved vehicles must be towed from the scene. The latest CDART data is available in One Map; currently 2016 crash report data which is taken from the previous 5-year period. Examples of One Map crash clusters are shown below.



This figure has been redacted pursuant to 75 Pa. C.S. §3754 and 23 U.S.C. §409

FIGURE 12: STATE COLLEGE CRASH CLUSTERS



This figure has been redacted pursuant to 75 Pa. C.S. §3754 and 23 U.S.C. §409

FIGURE 13: ALTOONA CRASH CLUSTERS



This figure has been redacted pursuant to 75 Pa. C.S. §3754 and 23 U.S.C. §409

FIGURE 14: WILLIAMSPORT CRASH CLUSTERS



This figure has been redacted pursuant to 75 Pa. C.S. §3754 and 23 U.S.C. §409

FIGURE 15: BLOOMSBURG CRASH CLUSTERS

Organization Issues

Maintenance of existing ITS elements is vital to the success of the RTMC and the ITS system throughout the region. This includes performing routine inspections, fixing problems in a timely manner when they do arise, and also insuring that devices are replaced as they approach the end of their lifecycles. An inventory management system is important to track maintenance and device lifecycle. Training in the operation of ITS equipment is also important. RTMC personnel receive training to operate and gather data from the various ITS devices at their disposal and maintenance personnel should also be familiar with the devices so that they can monitor and diagnose problems in the field.

Recently Completed Projects

Within the Central Region, two ITS projects have recently been completed, Seven Mountains ITS and I-80/US 11 Phase B ITS. The following maps provide project locations.





FIGURE 16: SEVEN MOUNTAINS ITS PROJECT LOCATION MAP

The Seven Mountains project provided ITS improvements to Armagh and Brown Townships in Mifflin County. DMS, CCTV, RWIS were installed along the US 322 corridor. This project was completed in January 2018 and will provide ITS infrastructure to monitor and provide traveler information along this winding, mountainous stretch of US 322 between Lewistown and State College which is heavily traveled, particularly during special events at PSU.





FIGURE 17: I-80/US 11 PHASE B ITS PROJECT LOCATION MAP

In PennDOT District 3-0, ITS devices were installed at the interchange of I-80 and US 11 in Columbia County, east of Bloomsburg. US 11 acts as an important parallel route to I-80 in the event of an incident or other closure, so these ITS devices will be very beneficial to relay traveler information at this key decision point. This project was completed in October 2017.

Planned Infrastructure Changes

Potters Mill Gap Transportation Project

This project is currently underway in Centre County. The purpose of the project is to improve safety, reduce congestion, and alleviate access concerns along the section of US 322 from the Centre County/Mifflin County line to west of the US 322/PA-144 intersection at Potters Mill. The first phase of the project was completed in September 2015 with the final section currently estimated to open to traffic in Fall 2020. Once completed, there will be new interchanges at Sand Mountain Road and at PA-144 (Potters Mill), as well as a safer, wider cross-section for US 322 between these points. The existing conditions created a bottleneck, particularly during PSU events, which should be relieved once this project is completed. The project includes the installation of the two color DMS, two CCTV cameras, as well as HAR beacons and transmitters.

Route 26 Betterment and I-80/I-99 High Speed and Local Access Interchanges

The existing interchange of I-80, I-99, and PA-26 north of Bellefonte, has stop-controlled intersections which create congestion and safety concerns. A high-speed interchange between I-80 and I-99, as well as a local access interchange with Jacksonville Road (PA-26) has long been desired at this location. Recently, funding has been approved for this project which should be a high priority, given that this represents a major connection from I-80 to State College and high traffic events such as PSU football games. Also included in the project is widening and other betterment of Jacksonville Road.

Central Susquehanna Valley Transportation Project

This major project is currently underway along the US 15 corridor near Shamokin Dam. Currently the roadway transfers from limited access to a local commercial corridor. In addition to US 15, other major routes that intersect in this region include US 11, US 522, and PA-147. The Central Susquehanna Valley



Transportation Project (CSVT) seeks to address the recurring congestion due to the current layout by building a new limited access roadway which would bypass the town of Shamokin Dam. A new bridge will also be built to carry PA-147 over the West Branch of the Susquehanna River into Northumberland County. These new routes should provide important congestion relief at the convergence of some of the busiest routes in the Central Region. A map is included as **Figure 18** showing an overview of the planned construction. For this project, currently 7 new DMS sites and 5 new CCTV sites are planned. A Wind Advisory device is also under consideration for proposed bridge carrying PA-147 over the West Branch Susquehanna River.

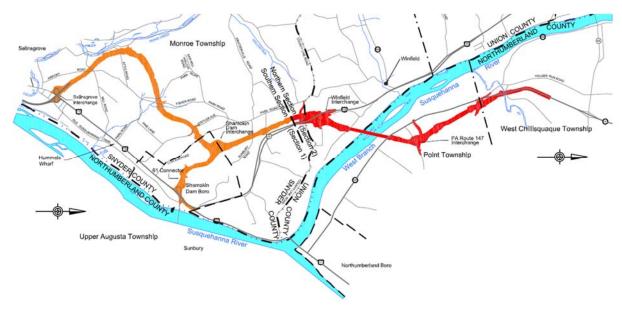


FIGURE 18: CSVT PROJECT OVERVIEW

US 219 – Somerset to Meyersdale

This 11-mile segment of new roadway alignment from Somerset to Meyersdale is anticipated to complete construction in November 2018. The new alignment will provide four-lane limited access highway between these locations, bypassing the existing 16 miles that currently carries US 219 through the area. Much of the existing alignment is windy, carrying only one lane in each direction. The new alignment will provide a much safer and more efficient route between these locations and a much-improved connection between I-68 in Maryland and I-76 and other major corridors in Pennsylvania. TSMO-related improvements in the project include installation of 5 new DMS sites, 3 new CCTV sites, and an RWIS station.

US 30 Traffic Signals - Breezewood

Without a direct connection between I-76 and I-70 in Breezewood, the signalized corridor of US 30 connecting these major interstates has long been a site of recurring congestion. A project is currently in design which will help to improve operations on this short arterial stretch. The project includes upgraded signal controllers which will allow for signal performance measures and command/control of the traffic signals from the RTMC.



Other Projects Under Consideration

The following table collects other projects currently under consideration that would greatly impact regional transportation and development.

TABLE 14: POSSIBLE INFRASTRUCTURE CHANGES OF NOTE

Project Name	Project Description	Planning Organization
SR 322/144/45 Corridors (Potters Mills to I-80/I-99 area)	Construct a new 4 lane limited access highway on new alignment from Potters Mills to I-80/I-99 area.	Centre County MPO
US 220 Widening, I-80 to Salona	I-99 missing link in Clinton County. Widening of US 220 to 4-lane cross-section from I-80 Interchange to existing 4-lane, limited access section near Salona	SEDA-COG
US 219 Meyersdale to I-68	New limited access alignment of US 219 between I- 68 in Maryland and Meyersdale	Southern Alleghenies RPO

Future Land Use Changes

Overall, there is a trend in economic development from traditional, large scale manufacturing industries to smaller, technology-driven manufacturing and service industries. To best take advantage of this trend, transportation infrastructure and services should be improved in the region's downtown and urban cores, connecting workers to available jobs and lowering shipping costs for freight haulers.

Natural Gas Drilling

Since the development of the last ROP, a sustained oversupply of natural gas has led to a significant decrease in commodity prices for gas and oil, and drilling efforts in the Marcellus region have therefore dropped off. This has reduced some of the highway traffic, particularly heavy vehicle traffic, that had previously been a concern. Moving forward, natural gas well drilling activity should be monitored. Depending on market prices for gas and oil, another boom could happen which would again impact the transportation network in the region. Current predictions anticipate a modest increase in drilling but not to the degree of activity that was seen in the previous boom.

Despite these predictions, a few factors point towards increasing in drilling. A large-scale ethane cracker is currently under construction in Beaver County which would convert ethane produced from the Marcellus Shale into ethylene for Royal Dutch Shell. This could lead to an uptick in drilling in the Central Region. Also, National Fuel Gas is attempting to build a pipeline from the Marcellus Shale are north through New York to Canada but has been denied. They continue to push for its construction and, if it is built, would lead to the construction of many wells in the North Central RPO region.

Warehouses and Freight

Pennsylvania is located in an important strategic position in the nation with several interstate roadways traversing the state that serve national and international trade routes. A large proportion of the nation's population can be reached within a single day by trucking freight operators. Therefore, many warehouse and manufacturing operations have been developing throughout the state, but particularly near major



interchanges. It should be anticipated that this trend will continue and impact the Central Region given its position within the state and the way that I-80 and other important corridors bisect the area.

Anticipated Development

Growth areas in the SEDA-COG planning region include the US 11 corridor in the Bloomsburg/Scott Township area and the PA-54 corridor in Montour County where 200 acres have been rezoned for medical research with other nearby and primed for residential development. In Lycoming County, Geisinger has proposed a medical center facility in Muncy Township near I-180 which would likely bring other development in the area. Also, a \$20 million revitalization project is being developed through a public/private partnership between Lycoming College and the City of Williamsport.

Centre County has a variety of development occurring. There has been a boom in mixed use construction in downtown State College replacing surface lots and other parcels with mid-rise residential/retail buildings. Elsewhere in the county, industrial park development is occurring near the I-99/PA-150 interchange.

Infrastructure-Related Development

Some major land use changes are contingent on proposed roadway developments, such as the northward expansion of I-99. The various proposed I-99 projects would result in growth areas for business and industry, as well as residential land uses. The CSVT project mentioned above and currently underway is anticipated to spur residential development in eastern Snyder County and in Northumberland County along the PA-147 corridor.



Chapter 4. Transportation Needs and Operational Issues

In the previous ROPs, completed in 2007 and 2008, two needs areas were identified by each of the three Districts. Through the stakeholder outreach for this current regional plan, these needs were found to still be applicable. They are:

- Traveler Information
- Incident and Emergency Management

In addition to the needs which remain from the previous ROP process, a number of other issues and needs were identified during the current stakeholder process. These issues and needs fall under the following additional categories:

- Transportation System Safety
- Traffic Signal Improvements
- Communications Network
- Enhanced Asset Management
- Automated Systems Management

The tables in the following sections outline the specific transportation needs and operational issues identified throughout the Region.

Traveler Information

Traveler information is vital to improving the efficiency of the transportation system. When drivers are notified of real-time operating conditions, they can make informed decisions which better distribute traffic across the roadway system, maximizing efficiency. Timely information can also keep queues from continuing to build when closures occur due to crashes or weather conditions, increasing safety for all road users.

Likely the most important traveler information need for the region was completed with the opening of the RTMC. This is now the focal point of traffic operations and traveler information dissemination to the public. Through the RTMC, travelers can be informed of roadway conditions, incidents and crashes, construction and maintenance activities, and weather conditions. RTMC operators utilize DMS and HAR to disseminate this traveler information. In addition, the information is also distributed via the 511 Pennsylvania Traveler Information System (511PA) website and app.

In the years since the last ROPs were developed, the distribution of traveler information from third party developers has greatly increased. Now many drivers use apps such as Waze as part of their daily commuting habits. Despite this change, ITS devices still provide an easy and widely used source of traveler information.



ITS Device Gaps

Though the region has been successful in deploying ITS devices, there are still important gaps that should be filled to improve traveler information. Filling ITS device gaps has been identified as a key component of the Traveler Information needs for this ROP. These gaps sometimes aligned with particular problem areas identified in the review of congestion and safety data but other gaps were identified based on location of other devices and need to fill in missing links in the ITS system, as coordinated through the stakeholder process. High-definition (HD) CCTV cameras are recommended, as are full-color DMS. The table below shows some of the key ITS gaps identified:

TABLE 15: ITS DEVICE GAPS

PennDOT District	Planning Organization	Location	ITS Devices Needed	Justification
2	Centre	I-99 @ Skytop	CCTV, RWIS	Winter-related crash cluster, gap in CCTV coverage on I-99 between Exit 61 and 68
2	Centre	I-99, Port Matilda to I-80	CCTV	Proposed project to provide full camera coverage of I-99
2	Centre	PA-350, west of Bald Eagle	RWIS	History of winter-related crashes, particularly concentrated near State Game Lands between Bald Eagle and Sandy Ridge
2	Centre	I-99 NB, south of Exit 68	DMS	Provide traveler information prior to State College
2	Centre	I-99 SB, south of Port Matilda	DMS	Lacking southbound DMS south of US 322
2	Centre	I-99 SB, north of Port Matilda	DMS	Provide traveler information prior to US 322 interchange
2	Centre	I-99 NB, north of US 322	DMS	Provide traveler information after major merge from US 322/State College
2	Centre	I-99 SB, north of Exit 78	DMS	Provide traveler information approaching State College area
2	Centre	US 322 WB, east of Boalsburg	DMS	Provide traveler information prior to Atherton St exit
2	Centre	US 322, Philipsburg to I-99	CCTV	Lacking cameras coverage for much of this section of US 322
2	North Central	I-80/US 219/PA-255, Dubois	DMS	Need DMS at interchanges to support ICM implementation
2	North Central	I-80, MM 106 and 116	CCTV	Filling gaps in CCTV coverage between DuBois and Clearfield
2	North Central	US 6 and US 219 intersection	CCTV	Lacking camera coverage in north of region, this would cover a major intersection of two US routes



PennDOT District	Planning Organization	Location	ITS Devices Needed	Justification
2	SEDA-COG	I-80, MM 178-192	CCTV	Existing 14-mile gap in CCTV coverage on I-80, including 2 interchanges
2	SEDA-COG	PA-64 near I-80	DMS	Provide traveler information prior to on-ramps to I-80
2	SEDA-COG	US 22/322, near Thompsontown	RWIS	Fill gap in coverage between existing devices at Newport and the Narrows
3	SEDA-COG	I-80 WB, prior to I-180	DMS	Provide traveler information prior to I- 180 and US 15 diverge opportunities
3	SEDA-COG	PA-54 near Danville	CCTV	Need CCTV coverage of this regional Top 50 Bottleneck corridor
3	SEDA-COG	I-80, Exit 224 and 232	CCTV	Need CCTV coverage of these interchanges of I-80 with major routes
3	Northern Tier	US 6, at PA-14, US 15, and US 220	DMS	Provide traveler information prior to intersections with major routes
3	Northern Tier	US 15 at US 6	DMS	Provide traveler information prior to US 6
9	Altoona	US 220-Business, Altoona	CCTV	Monitor I-99 diversion route through Altoona
9	Altoona	US 22, east of Tunnelhill	CCTV	Monitor congested US 22 corridor approaching PA-764 and potential spillback from crashes in high curved road crash area to the west
9	Altoona	I-99 NB, south of Bald Eagle	DMS	Provide traveler information prior to PA-350 to avoid poor conditions on it during winter storms
9	Southern Alleghenies	I-70, Maryland State Line	DMS	Provide traveler information for drivers entering state

Upgrade/Replace Existing Devices

While filling gaps in ITS coverage is important, the state of existing ITS infrastructure should not be ignored either. Existing devices nearing the end of their useful life have been identified and should be considered for upgrade or replacement.



TABLE 16: EXISTING DEVICE NEEDS

PennDOT District	Planning Organization	Location	Upgrade/Replacement Needed	Justification
2	Centre	I-99, south of US 322	Retrofit existing DMS	Sign no longer supported by manufacturer
2	Centre	US 322, west of I-99	Retrofit existing DMS	Sign no longer supported by manufacturer
2	Centre	I-80/I-99	Replace cameras	End of useful life exceeded
2	North Central	US 219, near Bradford	Retrofit existing DMS	Signs no longer supported by manufacturer
2	Districtwide	I-80	Replace HAR transmitters and cabinet components	End of useful life exceeded
9	Altoona/Southern Alleghenies	Various locations	Retrofit existing DMS	Signs no longer supported by manufacturer

Incident and Emergency Management

Incident and Emergency Management refers to the ability to detect, verify, and respond to incidents within the regional transportation system. The central objective of the effort is to improve the time required to respond to incidents and weather events, and to manage the processes safely, securely, and efficiently. Improved management of incidents can significantly reduce congestion and enhance safety and mobility.

Integrated Corridor Management

Unlike most limited access highways, I-80 was not built to mirror the alignment of any particular highway. However, there are still a variety of state routes which parallel the interstate through the region. Because of this, there are multiple opportunities to provide Integrated Corridor Management (ICM). ICM is a strategy to improve the movement of people and goods through institutional collaboration and integration of existing infrastructure along major corridors, often utilizing other TSMO strategies in order to maximize underutilized capacity on parallel roadways in order to reduce overall corridor congestion.

The following TSMO strategies can be integrated in order to achieve successful ICM across the I-80 corridor, as well as other important corridors in the region:

- Traffic Incident Detection Early and accurate detection of incidents is needed to allow authorities to respond to the scene quickly and with appropriate personnel and equipment. Detection also allows for the parallel corridor to be quickly put into place, minimizing backlog on the mainline. Detection can be provided in a variety of ways:
 - CCTV monitoring
 - Crowd-sourced data such as Waze
 - Coordination with Pennsylvania State Police (PSP) and other emergency personnel
 - Probe speed data monitoring (such as INRIX)



- o Detector data showing major slowdown
- Dynamic rerouting Present drivers with alternate routes (on parallel corridors) when I-80 is severely congested due to incidents, special events, or other abnormal traffic conditions. Alternate route information can be displayed on DMS upstream of off-ramps to the parallel corridors. This information can also be provided via 511PA.
- Traffic Signal Enhancements integrate signal systems across adjacent jurisdictions and connect to the RTMC so that timings can be adjusted remotely to handle the increase in volume and maximize throughput along the route.

The RTMC is a key component of any ICM strategy in order to ensure success. Efficient notification of the incident would be routed through the RTMC who would then adjust DMS messaging to inform drivers of a parallel route, and signal timings would be adapted to ensure the parallel route operates as effectively as possible. **Table 17** summarizes corridors which were identified as candidates for ICM.

TABLE 17: REGIONAL ICM CORRIDOR NEEDS

PennDOT District	Planning Organization	Location	Parallel Corridor
2	North Central	I-80, Exit 97 to 101	US 219 PA-255
2	North Central	I-80, Exit 111 to 123	PA-153 US 322 PA-879 PA-970
2	Centre	I-80, Exit 147 to 158	PA-144 PA-150
2	Centre	US 322, Boalsburg to I-99	SR 3014 (Atherton Street/Boal Avenue)
2	SEDA-COG	I-80, Exit 173 to 185	PA-64 PA-477
3	SEDA-COG	I-80, Exit 232 to 241	PA-42 US 11
3	SEDA-COG	CSVT corridor	US 11 US 15 PA-61 PA-147
9	Altoona MPO	I-99, Exit 31 to 39	US 220-Business
9	Southern Alleghenies RPO	I-70/I-76 (PA Turnpike)	US 30



TIM Teams

Traffic Incident Management (TIM) is a multi-agency, coordinated effort to minimize the impact of traffic incidents. TIM requires planning and coordination between multiple entities, including local transportation departments, law enforcement, fire departments, emergency medical services, towing and recovery companies, and hazardous materials clean-up contractors. Each agency has its own diverse priorities and cultures which need to be addressed through a unified set of TIM strategies including better interagency coordination and training. A successful TIM team can lead to reduced incident response cost, decreased travel delay, and improved safety through faster, better organized incident clearance.

	TABLE 18. TIWI TEAW INCEDS			
_	nDOT strict	Planning Organization	Corridor	
	3	SEDA-COG	CSVT Corridor	
2 and 3 Various		Various	I-80 Corridor	
2 a	ınd 9	Various	I-99 Corridor	

TABLE 18: TIM TEAM NEEDS

Weather Forecasting Integration

Weather, particularly winter weather, is an important transportation issue within the region. There is an existing relationship between the Central RTMC and the State College office of the National Weather Service (NWS). There is room for this relationship to grow with further collaboration and sharing of data. This can lead to improved traveler information and safer operations decisions on PennDOT's roadways. The following are recommendations to assist in more extensive integration of weather forecasting information at the RTMC:

- Increase collaboration to ensure consistent messaging between PennDOT and NWS.
- NWS is seeking to increase public knowledge of snow squall warnings. Snow squalls are particularly
 hazardous weather events to drivers as they severely decrease visibility and often move quickly
 through regions. Through collaboration between PennDOT and NWS, these snow squall warnings
 could be broadcast out to drivers via existing DMS signs and PA511, providing advance warning to
 the public to stay off the road or otherwise avoid these potentially dangerous conditions.
- PennDOT Maintenance personnel can assist NWS with gathering snowfall measurements at regional PennDOT stockpile locations. This will be particularly beneficial to NWS at rural facilities that have 24/7 staff that can provide snowfall information during the overnight hours.

Special Event Use of Portable DMS

Portable DMS, normally transported via a trailer hitch, are a very handy tool for ITS operations due to the inherit flexibility which they provide. They are often used to improve safety in work zones but can also be utilized during special events which draw large crowds and create congestion. The Central Region has the capability to program these devices from the RTMC. The stakeholder process identified the following events which could benefit from planned use of portable DMS:

Peoples Natural Gas Field (Altoona Curve baseball stadium)



- Multiple Centre County/PSU events
- Bloomsburg Fairgrounds Events
- Benezette Elk Viewing and Elk Expo, PA-555

Transportation System Safety

With an estimated 50% of rural congestion occurring due to traffic incidents, safety is of course an important issue. While the previous section discussed ways to minimize impacts due to incidents, this regional need relates to minimizing the occurrence of incidents before they happen.

Innovative ITS devices continue to be introduced and improved upon which seek to assist drivers in warning of potential dangers and in reducing dangerous conditions in the first place. This section discusses a few of these TSMO strategies which are recommended to improve safety at particularly dangerous sections of the region's highways.

Variable Speed Displays

Variable speed displays, also known as variable speed limits, are posted by variable speed limit signs. These speed limits can be changed remotely by the RTMC or can automatically change in response to congestion, incidents, work zones, or road weather conditions.

TABLE 19: VARIABLE SPEED DISPLAY NEEDS

PennDOT District	Planning Organization	Corridor
2	Centre	US 322 west of I-99
2	Centre	I-80, Exit 147 to 158

Queue Detection

Queue warning systems alert drivers to downstream slow-moving traffic, especially in cases where the congestion would be unexpected. Queue warnings are typically delivered to motorists through DMS, though some advanced ITS applications involve in-vehicle queue warnings. Queue warning systems can be used in conjunction with portable DMS ahead of work zones with lane closures in effect or other temporary conditions which will cause atypical congestion. Queue warning systems can also be effectively paired with variable speed limits to improve their effectiveness.

TABLE 20: QUEUE DETECTION NEEDS

PennDOT District	Planning Organization	Corridor
3	Williamsport	I-180 WB, approaching SB US 15 off-ramp
9	Johnstown	US 22 Eastbound, near US 219



Dynamic Curve Warning

Dynamic curve warning systems provide feedback to vehicles entering a horizontal curve when they approach at an unsafe speed. Vehicle speeds are detected upstream of the curve by radar or other ITS devices and trigger a controller which activates electronic sign elements and/or DMS signs to warn the speeding driver to slow down prior to the curve.

In most cases, Dynamic Curve Warning should be installed only after other more low-cost improvements have been installed and not achieved the desired outcome. Low-cost improvements would include signage, delineation treatments, high friction surface treatments, and other similar solutions.

Dynamic Curve Warning Needs were identified by evaluating curved road crash clusters within PennDOT One Map. These clusters were tiered and the highest ranking curved road crash locations were evaluated to determine if an ITS solution was warranted or if low-cost improvements should be attempted first.

TABLE 22. D INAMIC CONT. VARIATION INC.			
PennDOT District	Planning Organization	Corridor	
2	Centre	I-99 near Exit 81	
2	SEDA-COG	I-80 near MM 180	
2	SEDA-COG	US 322 near Laurel Creek Reservoir	
3	Williamsport	US 15, Southbound prior to I-180	
9	Altoona	US 22 near Williamsburg	
9	Johnstown	US 219 near Summerhill	
9	Southern Alleghenies US 30 near McConnellsburg		

TABLE 21: DYNAMIC CURVE WARNING NEEDS

Bridge De-Icing

Heating technologies can be used to prevent snow and ice accumulation on bridge decks during winter storms. The latest technology includes burying electric resistance cables or pipes with heated liquid within the pavement to warm up the road surface and help to minimize accumulation of winter precipitation. Currently, PennDOT utilizes the Automated Fixed Location Anti-Icing System (AFLADS) at locations along I-80. This system consists of a series of spray disks that deliver a freeze point depressant agent, in a preprescribed amount, determined by the roadway surface condition. RWIS is utilized to determine the current roadway surface temperature and condition. RTMC personnel are notified when the system is activated. It is recommended to include bridge de-icing technology within the pavement for future installations.

Table 22 shows existing systems that need retrofits of equipment in order to stay operational.

 PennDOT District
 Planning Organization
 Corridor
 Need

 2
 Centre
 I-80 over Eagle Valley Road
 Retrofit existing system

 2
 North Central
 I-80 over Anderson Creek
 Retrofit existing system

TABLE 22: BRIDGE DE-ICING NEEDS



Slow Vehicle Warning

Slow vehicle warning systems have begun to be used, often for large construction vehicles entering the roadway from a work zone access point. Sensors can be used to detect the slow moving vehicle, triggering a message to be displayed upstream warning drivers. This could be used in the region at permanent locations as well where speed discrepancies (often due to vertical curves) create rear end crashes.

TABLE 23: SLOW VEHICLE WARNING NEEDS

PennDOT District	Planning Organization	Corridor
2	North Central	I-80 WB, MM 120 to 111
2	SEDA-COG	US 322, Seven Mountains

Automated Truck Enforcement

Automated truck enforcement systems can be used to detect certain types of unauthorized vehicles and assess violations, saving manpower that would normally be used for enforcement. Within the region, this could be used to reduce heavy vehicle usage of routes which they are banned from. The vehicle would be identified to be above a specified height, length, or weight and a camera system would record images to be used in an automated violation which would be sent to the driver. It should be noted that the state legislation would be required in order to allow for this type of automated enforcement.

TABLE 24: AUTOMATED TRUCK ENFORCEMENT NEEDS

F	PennDOT District	Planning Organization	Corridor
	2	Centre	PA-144, west of Centre Hall

Traffic Signal Enhancements

Traffic signals can improve the safety and efficiency of roadway networks for motorists, as well as for cyclists and pedestrians. However, poor signal timing and/or poor coordination between signalized intersections can negatively impact traffic flow and the effectiveness of the signals. There are a variety of traffic signal enhancements that can allow agencies to get the most effective operations from their existing traffic signals without roadway widening or other costly improvements.

- Optimization and coordination of signal timing
- Integrating signal systems across adjacent jurisdictions to improve arterial progression
- Adaptive traffic signal control to smoothly adjust timings to account for actual traffic volumes where volumes are less predictable
- Traffic responsive operations for corridors where traffic volumes fall into typical patterns, but the volumes vary daily



- Emergency vehicle preemption to halt general traffic movements so that emergency vehicles may pass through
- Removal of unwarranted traffic signals
- Monitoring traffic signals using automated traffic signal performance measures developed from high resolution data logs

The benefits of these enhancements include:

- Decreased congestion and delay, improving travel time and travel time reliability
- Smoother traffic flow and reduced congestion between traffic signal systems in adjacent jurisdictions
- Improved safety without major modifications

Some of the Central Region's corridors which would benefit from these enhancements are shown in **Table 25**.



TABLE 25: TRAFFIC SIGNAL ENHANCEMENT NEEDS

TABLE 25. TRAFFIC SIGNAL ENHANCEMENT NEEDS				
PennDOT District	Planning Organization	Corridor	Signal Needs	
2	Centre	SR 3014 (Atherton Street), State College	 Install CCTV cameras along Atherton between PA-45 and PA-26 Command/control signal system and performance measures between PA- 45 and I-99 	
2	Centre	US 322, PA-53, PA-350, PA- 504, SR 3029, Philipsburg	Command/control signal system	
2	North Central	PA-255, DuBois	Performance measuresCommand/control signal system	
2	SEDA-COG	PA-150 (Hogan Blvd), Mill Hall	TMC integration	
3	SEDA-COG	US 11, Bloomsburg to Danville	 Command/control signal system for I-80 diversion Performance measures 	
3	SEDA-COG	PA-54, near Danville	Command/control signal systemPerformance measures	
3	Northern Tier	US 220 Ramps/SR 1069 (Elmira Street), Sayre	Controller upgradesCoordination	
3	Williamsport	I-180 interchanges at Market Street and Maynard Street	 Queue preemption on WB off-ramps Timing improvements	
9	Altoona	US 220-Business/Plank Road	System improvementsPerformance measures	
9	Altoona	PA-36/PA-164, Roaring Spring	Upgrade detection LED "RED SIGNAL AHEAD" sign on westbound PA-164 prior to Spring Garden Circle	
9	Johnstown	US 219 SB Off-Ramp at Elton Road	Queue preemption on SB off-ramp	
9	Johnstown	PA-56, near US 219	 Upgrade controllers/detection Coordination	

Communications Network

Fiber Backbone

In order to best operate many of the ITS device and traffic signal upgrades mentioned above, a robust communications network is required. The installation of a fiber backbone will provide PennDOT with the means for facilitating a high-bandwidth connection to ITS field devices, other agencies and equipment through a state-owned and maintained network. A properly designed fiber optic communications network



is highly reliable and will supply the bandwidth necessary to transmit current and future data and video to/from the RTMC.

By utilizing the region's interstates as a pathway to establish the backbone installation, all conduit, cabling, and communications equipment will be installed within the limited access right-of-way which will help mitigate any possible damage to cable or equipment infrastructure due to uncoordinated digging activities near PennDOT underground infrastructure (exacerbated by the fact that PennDOT is not a listed utility as part of Pennsylvania's One-Call system). In addition, the installation of primary backbone facilities along the interstate roadway network provides logical connections for expansion to major arterial facilities via interchanges.

Once deployed, the fiber optic backbone network does not require any additional leasing cost to maintain. The high bandwidth that is provided by a properly designed fiber optic backbone network also makes this alternative more scalable as additional data and video needs are realized in upcoming years. It should be noted that the up-front installation cost for a fiber backbone network is substantial when compared to leasing costs on a device-by-device basis, but the installation of fiber will begin to realize cost savings once fully deployed.

To connect the existing fiber network back to the RTMC, the following gaps were identified:

- I-99, Exit 71 to I-80
- I-80, Existing Fiber (MM 159.1) to Exit 161
- I-80, Existing Fiber (MM 153.9) to District 2-0 Office

To complete the fiber backbone on I-80 in the region, the additional gaps were identified:

- I-80, Exit 97 to District 2-0 Office
- I-80, Exit 161 to Exit 212 (I-180)
- I-180, from I-80 to Montoursville (I-180 Exit 21)

To complete the fiber backbone on I-99, an additional gap from Exit 52 to the Pennsylvania Turnpike (I-76) was also identified.

In total, approximately 49 miles of fiber are needed to connect the existing backbone to the RTMC and an additional 97 miles of fiber are needed to provide a complete backbone on I-80/I-180. An additional 52 miles of fiber are needed to complete the I-99 backbone.

P3 Fiber Potential

Elsewhere in the Commonwealth and throughout the country, Public-Private Partnerships (P3) are being undertaken to facilitate expansion of fiber networks. P3 projects involve cooperative arrangements between public and private sectors, adding important upfront funding of public projects while normally providing potential for long-term benefits to the private entity.

In the case of fiber networks, a P3 agreement could allow a private company to install a large fiber network within PennDOT's right-of-way. The network would accommodate PennDOT's existing and future data



communications needs while also allowing the private firm to generate revenue from third party broadband customers. This could aid the Department in building their fiber network while likely resulting in an overall cost savings as well.

Enhanced Asset Management

With a growing network of ITS devices throughout the Central RTMC Region, it becomes increasingly difficult to manage and maintain them. It is recommended that an Enhanced Asset Management program be deployed so that PennDOT and the planning partners are able to monitor the age and status of the various ITS devices in the region. Therefore, the devices can be best maintained and remain in operation. Also, PennDOT and the planning partners can be aware of which devices are reaching the end of their life cycles and in need of replacement. This allows for planners to determine approximate timing of future expenditures related to replacement of existing ITS devices.

A funding source for replacement of antiquated ITS devices should also be determined. This would ensure that existing devices remain operable and ITS capabilities are not lost at important locations along the region's roadways.

Automated Systems Management

Another aspect to consider with a growing network of ITS devices is the capabilities of RTMC staff to manage and utilize them. Potential solutions exist which can automate some of the operation of devices. These systems, sometimes referred to as advanced roadside information management systems, can pull data from cameras and sensors and run algorithms to determine any issues occurring in real-time. These systems can then automate the operation of variable speed displays and other devices, as well as sending appropriate messaging out to DMS signs. In the future, messaging could also be delivered to in-vehicle units via Dedicated short-range communications (DSRC).

This sort of technology is relatively new and would specifically be new to the Central RTMC Region. Therefore, no large-scale deployment is recommended at this time. However, a pilot should be considered to test the potential and capabilities of such a system.



Chapter 5. Strategies and Projects

Based on the Transportation Issues and Operational Needs identified in the previous chapter, a set of projects were developed for inclusion in this Regional Operations Plan. The following list shows the variety of TSMO strategies identified for inclusion in these projects:

- Bridge De-Icing
- CCTV
- Dynamic Curve Warning
- DMS
- Integrated Corridor Management
- Queue Warning
- RWIS
- TIM Teams
- Traffic Signal Enhancements
- Variable Speed Displays

In total, 37 projects were identified which span the entire Central RTMC Region and each of the 8 planning partner regions.

Project Prioritization

With the diversity of TSMO strategies and locations, a ranking method was needed to attempt to prioritize and sequence the projects moving forward. Through discussion with the Steering Committee and Stakeholder Groups, a set of three main criteria were developed for this purpose. These criteria are as follows:

- Comparative Need
- Regional Impact
- Expected Benefit

Using the methodology described below, a score from 0-100 was assigned to each project for each of these categories.

Comparative Need

To determine the comparative need for each project, quantitative data on congestion and crashes, as found on the PennDOT One Map website, was utilized. Two pieces of congestion data were used, the Top Bottlenecks and the TomTom Travel Time Ratio. Top Bottlenecks that overlapped with a project area were



identified and their Bottleneck Delay Surrogate value was used to proportionally rank the project's bottleneck severity.

Bottleneck Delay Surrogate is a value based on the speed differential as compared to free flow speed, weighted by queue lengths, and estimated traffic volume. This is the value used to rank the Top Bottlenecks within One Map.

Travel Time Ratio is a similar value of actual travel time divided by free-flow travel time, as provided by the navigation company TomTom. Within One Map, this data is divided into four categories of severity from green (the lowest level) to red (the highest level). For the purposes of the ROP project ranking, a value was assigned to each of these categories and the value was applied to each project which overlapped with an identified TomTom area. Where multiple TomTom categories were called out in a single project area, the highest (worst) category was utilized.

The other data used in determining each project's need was crash cluster information. Rear-End, Intersection, Winter-Related, and Curved Road crash clusters were summed within each project area and this value was compared proportionally amongst the projects.

Based on discussion within the Steering Committee, the importance of congestion and crashes were relatively equal when determining comparative need, so the two congestion values and the one crash value were weighted evenly in the prioritization rankings.

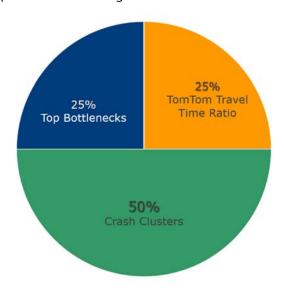


FIGURE 19: COMPARATIVE NEED WEIGHTING DISTRIBUTION

Regional Impact

The next criteria which was utilized in ranking projects was the regional impact. Previous ROPs were completed on a PennDOT District basis. With the move to a regional, RTMC-focused ROP, the focus area of this plan has greatly expanded to now cover three of the largest Districts within the Commonwealth. Because of this, the impact of each project should expand beyond its immediate surroundings and provide positives to the greater region.



To calculate a score based on regional impact for each project, the TSMO Roadway Tiering System was used to determine the priority for this criteria. The following table shows how scores (from 0-100) were assigned based on the tiering of each project roadway.

TABLE 26: REGIONAL IMPACT SCORING

Road Type	Tier	Criteria	Score
Limited Access (NHS)	1A	AADT > 75,000	100
	1B	AADT between 50,000 and 75,000	80
	1C	AADT < 50,000	60
Non-Limited Access (NHS)	2A	AADT > 25,000	60
	2B	AADT between 10,000 and 25,000	40
	2C	AADT < 10,000	20
	3A	AADT > 10,000	30
Non-NHS	3B	AADT between 2,000 and 10,000	10
	3C	AADT < 2,000	0

Two other factors were also included in scoring the regional impact of each project. First, if a project roadway is a parallel corridor to one of the region's interstates, it received the score of that interstate. This was done to enforce the importance of parallel corridors through the region, particularly during incidents which cause interstate closures. The other factor was an extra 10 points was included for any project which is proposed on one of the Corridors and Areas of Transportation Significance previously outlined in As noted earlier, the region has a predominately rural character. Major highway corridors serve to connect urbanized areas and industries within the region to population centers and markets in much wider areas. The following corridors were identified as serving these purposes for the Central RTMC Region.

Table 12.

Expected Benefit

The final criteria used to rank the projects included in this plan is expected benefit. While the first two categories are mostly quantitative, this rating is much more qualitative. A variety of source material was reviewed related to TSMO project benefits but stated benefits varied, sometimes significantly so and the sample sizes for most studies were quite small. Examples of source material examined include the Crash Modification Factors Clearinghouse (www.cmfclearinghouse.com) and the FHWA TSMO Benefit-Cost Compendium.

Because of this lack of comprehensive benefit information, a general rating was developed from "+" to "+++", with the latter demonstrating the most benefit and the former demonstrating the least benefit. In deciding on the benefit rating for each project, the studied source material was considered. These ratings were also reviewed with the stakeholder groups to ensure project benefits were fairly measured and a consensus was reached.



Overall Project Weighting

Once each project had received a 0-100 score for each of the listed criteria, the criteria were weighted together into one unified 0-100 score per project. After discussion with the Steering Committee, it was determined that, as with the various Comparative Need data, each of the 3 main criteria were of relatively equal importance and should therefore be weighted equally.



FIGURE 20: OVERALL PROJECT WEIGHTING DISTRIBUTION

To see the full list of projects with all of their associated prioritization data, please refer to **Appendix A**.

Project Sequencing

Once each project was assigned its scored and the full list of 37 projects could be compared against each other, they were divided into two groups, short-term projects and long-term projects. For the purposes of this study, short-term projects are those which could be completed in less than four years. Long-term projects are those which would likely need four or more years in order to be implemented. The prioritization scores were then used to rank each project within both of these two categories.



TABLE 27: SHORT-TERM PROJECT LIST

Project Number	Project Name	Location	Capital Cost	Annual O&M
ST-01	CSVT Integrated Corridor Management and TIM Team	US 11/US 15/PA-61/PA-147	\$5,442,000	\$62,000
ST-02	I-80/I-99 Existing CCTV Replacements	Various	\$110,000	\$6,000
ST-03	Breezewood Integrated Corridor Management	I-70/I-76 (PA Turnpike)/US 30	\$155,000	\$950
ST-04	I-80 ICM (147 to 158)	I-80/PA-144/PA-150	\$3,679,000	\$33,000
ST-05	US 22 Queue Detection	Eastbound US 22, near US 219	\$66,000	\$700
ST-06	I-80 CCTV Gaps	Various	\$245,000	\$2,000
ST-07	I-80 TIM Team	I-80 Corridor	\$20,000	N/A
ST-08	US 219/Elton Road Queue Preemption	Southbound US 219 Off-Ramp at Elton Road	\$60,000	\$500
ST-09	Philipsburg Traffic Signal Improvements	Philipsburg Borough	\$325,000	\$1,800
ST-10	I-80 Existing HAR Replacements	Various	\$1,100,000	\$4,000
ST-11	Existing DMS Retrofit – Centre County	I-99/US 322, Port Matilda	\$105,000	\$3,800
ST-12	US 322, Philipsburg to I-99 ITS	US 322, west of I-99	\$2,300,000	\$19,500
ST-13	I-80 Slow Vehicle Warning	I-80, MM 111 to 120	\$1,010,000	\$11,500
ST-14	I-99 TIM Team	I-99 Corridor	\$20,000	N/A
ST-15	US 322 Slow Vehicle Warning	US 322, Seven Mountains	\$342,000	\$3,000
ST-16	I-99 CCTV Gaps	Various	\$700,000	\$13,000
ST-17	Existing Bridge De-Icing Retrofit	Various	\$610,000	\$5,000
ST-18	I-99 RWIS	I-99 at Skytop	\$245,000	\$1,900
ST-19	US 15 to I-180 Dynamic Curve Warning	Southbound US 15, prior to I-180	\$262,000	\$2,100
ST-20	Central Region CCTV Gaps	Various	\$462,000	\$4,000
ST-21	Existing DMS Retrofit – District 9-0	Various	\$352,000	\$15,500
ST-22	Existing DMS Retrofit – McKean County	US 219, near Bradford	\$105,000	\$3,800
ST-23	US 22/322 RWIS	US 22/322, near Thompsontown	\$135,000	\$950
ST-24	PA-350 RWIS	PA-350, west of Bald Eagle	\$135,000	\$950
ST-25	Special Event Use of Portable DMS	Various	\$250,000	\$2,000



TABLE 28: LONG-TERM PROJECT LIST

Project Number	Project Name	Location	Capital Cost	Annual O&M
LT-01	I-80 ICM (Exit 232 to 241) + Parallel Corridor Improvements	I-80/US 11/PA-42, Bloomsburg	\$4,402,000	\$10,500
LT-02	I-80/I-99 Fiber Backbone	Various	\$41,600,000	\$70,000
LT-03	I-80 ICM (Exit 97 to 101) + Parallel Corridor Improvements	I-80/US 219/PA-255, DuBois	\$604,000	\$6,500
LT-04	I-180 Interchange Improvements	I-180, Williamsport	\$76,000	\$900
LT-05	I-99/US 322 ICM (Atherton Street)	I-99/US 322/SR 3014	\$1,536,000	\$15,000
LT-06	I-80 ICM (Exit 111 to 123)	I-80/PA-153/US 322/PA- 879/PA-970	\$550,000	\$4,500
LT-07	I-80 ICM (Exit 173 to 185)	I-80/PA-64/PA-477	\$1,169,000	\$11,000
LT-08	PA-56 Traffic Signal Improvements	PA-56, near US 219	\$755,000	\$5,700
LT-09	US 220-Business Traffic Signal Improvements	US 220-Business/Plank Road	\$3,100,000	\$16,000
LT-10	Central Region Dynamic Curve Warning	Various	\$1,775,000	\$17,000
LT-11	PA-54 Traffic Signal Improvements	PA-54, Danville	\$2,795,000	\$7,000
LT-12	Central Region DMS Gaps	Various	\$3,774,000	\$45,000
LT-13	PA-36 Traffic Signal Improvements	PA-36, Roaring Spring	\$185,000	\$1,000
LT-14	US 6 Corridor ITS	Various	\$2,581,000	\$24,000
LT-15	PA-150 Traffic Signal Improvements	PA-150 (Hogan Blvd), near Mill Hall	\$175,000	\$1,500
LT-16	Sayre Traffic Signal Improvements	US 220 Ramps/SR 1069, Sayre	\$210,000	\$1,300
LT-17	PA-144 Truck Enforcement	PA-144, west of Centre Hall	\$730,000	\$6,000

Project Descriptions

Project descriptions have been developed for each of the projects listed above as part of this plan, with short-term projects provided in **Appendix C** and long-term projects provided in **Appendix D**. The information found in the descriptions includes:

- Project Description and Scope
- Stakeholders
- Estimated Schedule
- Estimated Costs
- Project Type
- Level of Effort
- Technology Components



Regional Operations Plan (ROP) Central RTMC Region

- Prerequisites and Dependencies
- Performance Measures
- Benefits
- Other Considerations and Issues

Maps showing project locations within each planner partner region are included as **Appendix B**. Maps for each specific project area are also provided in **Appendix C** and **Appendix D**, accompanying their project descriptions as appropriate. These maps include approximate project limits and callouts for proposed device locations and other improvements included in the projects.

Estimated Project Costs

Estimated project costs include the capital cost as well as an annual O&M cost. Capital costs include construction and design costs. For most projects, design cost was assumed to be 12% of the construction cost. DMS projects included an estimated 18% construction cost due to the increased structural and geotechnical design work involved. O&M costs were generally assuming to be 1% of the construction cost of the recommended devices. **Table 29** shows the estimated capital costs and annual O&M costs for each planning partner, each PennDOT District, and for the combined Central RTMC Region.

TABLE 29: ESTIMATED TOTAL PROJECT COSTS

Organization	Capital Costs	Annual O&M Costs								
Planning Partners										
Altoona MPO	\$13,494,000	\$57,500 \$139,500								
Centre County MPO	\$20,599,500									
Johnstown MPO	\$1,265,000	\$14,000								
North Central RPO	\$11,860,000	\$48,500								
Northern Tier RPO	\$2,791,000	\$25,500								
SEDA-COG	\$24,681,500	\$127,000								
Southern Alleghenies RPO	\$9,224,000	\$27,500								
Williamsport MPO	\$338,000	\$3,000								
PennDOT Districts										
District 2-0	\$32,606,000	\$208,500 \$139,500								
District 3-0	\$30,440,000									
District 9-0	\$21,206,000	\$93,500								
Central RTMC Region	\$84,252,000	\$441,500								



Chapter 6. ROP Coordination and Maintenance

The previous round of ROPs in the Central Region produced great results for TSMO and ITS advancement, in particular leading to the opening of the Central Region RTMC in Clearfield. Ten years passed since those last plans were completed though and some of the momentum was lost. With the publishing of this new regionwide ROP, it is intended for it to be updated and maintained on a more consistent basis going forward.

The Steering Committee and Stakeholder Groups discussed this matter and decided that the complete ROP process should be undertaken once every four years, with an interim update two years after each full ROP is completed. Therefore, the ROP would be refreshed every other year, aligning with the TIP update schedule. The ROP schedule should however align so that it is published in the years prior to TIP updates, so that the ROP can be incorporated into the development of the TIP.

Aligning the ROP with the region's LRTPs was also discussed. Unfortunately, with eight different planning partners involved, there is no way to align the ROP with them, since their LRTP update schedules differ (as seen in **Table 5**).

Also, in order to maximize the success of the ROP, further funding sources for TSMO projects should be pursued. Ideally, a dedicated line item for TSMO funding would be added to the LRTP and TIP processes.

TSMO should also be included within the project scoping checklist. This way, ROP projects can be incorporated into larger construction projects occurring in the areas recommended within this plan. To help ensure continuity of the recommendations included in this report, it is hoped that each of the region's planning partners will formally adopt this ROP and the recommendations included herein. Finally, the ITS projects recommended in this document should be considered for PennDOT's statewide Device Deployment Plan as it is compiled each year.

Connected and autonomous vehicles were generally not accounted for within this report. Despite its ongoing presence in the news and the very real advancements occurring, too much remains unknown with the future of these technologies. As this plan is revisited for future updates, the issue of regional planning for connected and autonomous vehicles should be examined again. Any guidance provided by PennDOT Central Office and other stakeholders should also be incorporated into the document.



Appendix A. ROP Project Rankings



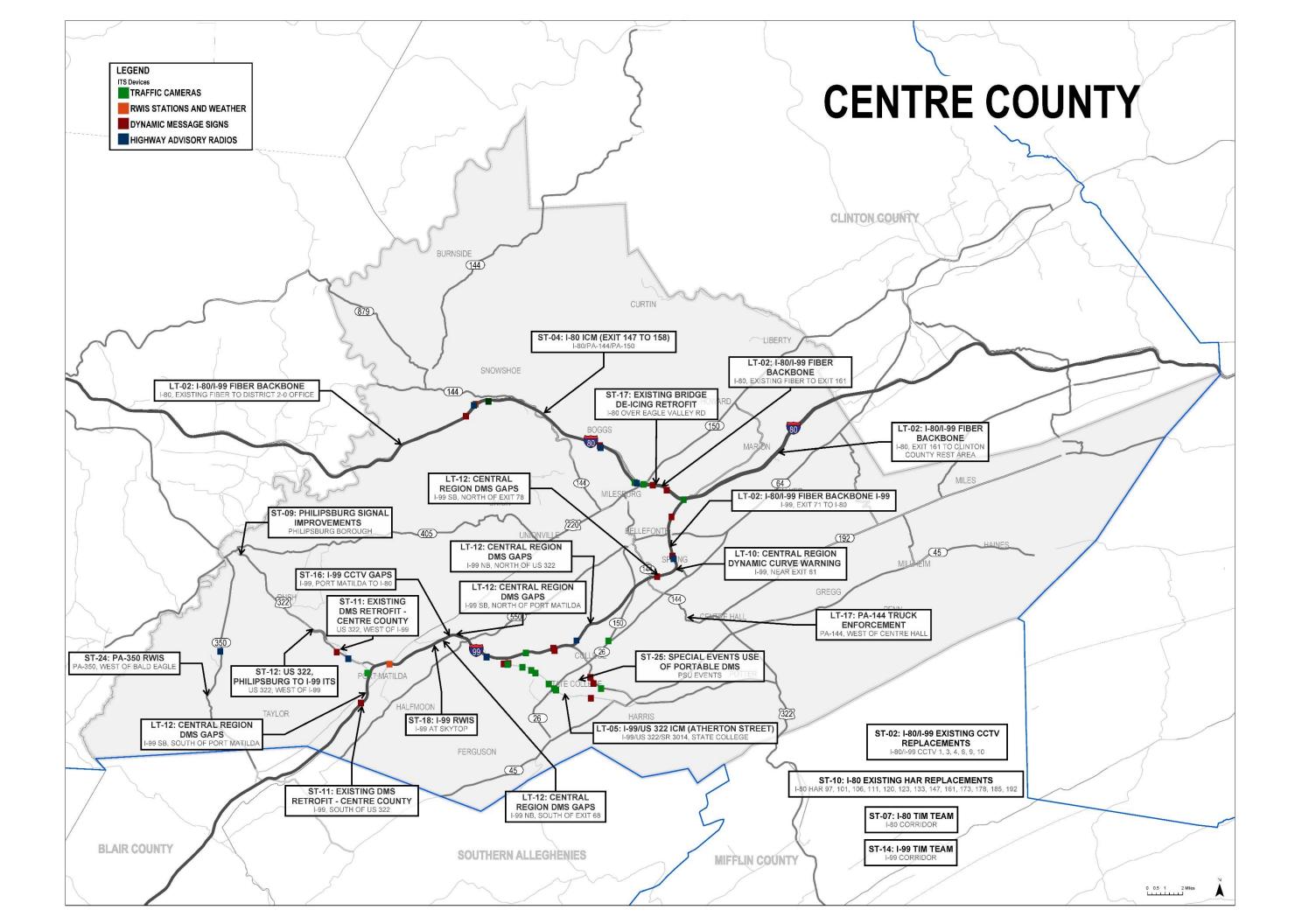
Central RTMC Region ROP Projects

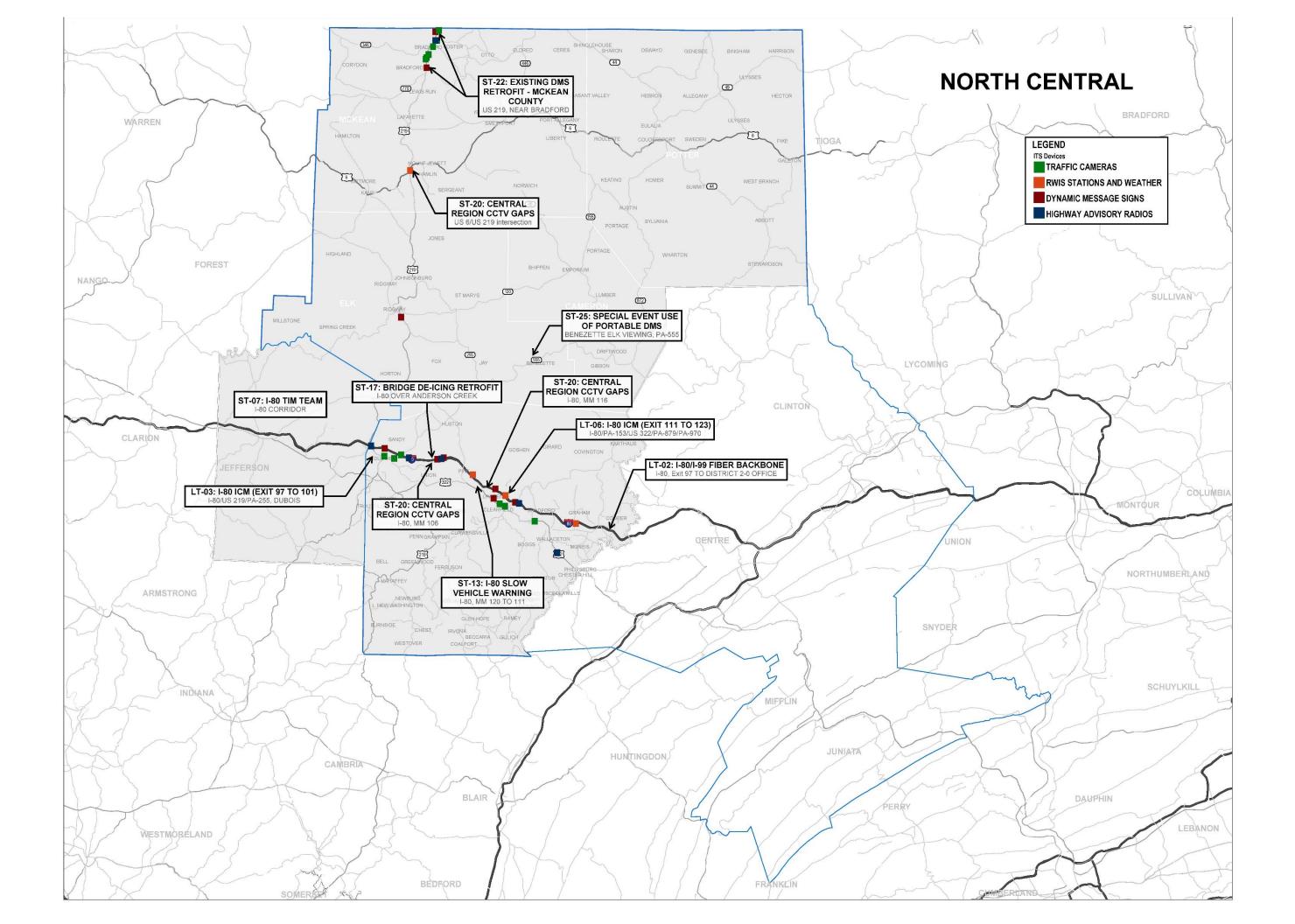
					Comparative Need				Regional Impact			Expected Benefit						
PennDOT District	Diamina Commission	Doniera	Location		Max. Bottleneck Delay	Max, TTR	Mand S	core Tie	Parallel		Impact	Expected Benefit	Benefit Score	Total Score	Planner Rank	District Rank		
JISTRICT	Planning Organization SEDA-COG	Project CSVT ICM	US 11/US 15/PA-61/PA-147	Improvement ICM, TIM Team	Surrogate 1.5806E+10	Peak red	Need S			er Significance	Score 64	+++	100	76.2	Kank	Kank	Kank	Project ID ST-01
3	SEDA-COG	I-80 ICM (Exit 232 to 241) + Parallel Corridor Improvements	I-80/US 11/PA-42, Bloomsburg	DMS, ICM, Signals	1.5600E+10	vellow	61			Y	64	+++	100	75.0	2	2	2	LT-01
various	various	I-80/I-99 Fiber Backbone	various	Fiber Backbone	1.3811E+10	orange	41		.4~	Y	82	+++	100	74.4	1	1	2	LT-01
2	North Central	I-80 ICM (Exit 97 to 101) + Parallel Corridor Improvements	I-80/US 219/PA-255, DuBois	DMS, ICM, Signals	1.2001E+10	yellow	38			Y	64	+++	100	67.3	1	1	4	LT-02
3	Williamsport	I-180 Interchange Improvements	I-180, Williamsport	Queue Detection, Signals	1.2001E+10	green	6			Y	82	+++	100	62.8	1	3	-	LT-03
various	various	I-80/I-99 Existing CCTV Replacements	various	CCTV	8148391874	vellow	72		.4.	Ý	64	++	50	61.9	2	2	6	ST-02
2	Centre	I-99/US 322 ICM (Atherton Street)	I-99/US 322/SR 3014, State College	Signals, CCTV, DMS, ICM	7749634031	red	69			Ý	64	++	50	61.0	1	2	7	LT-05
9	Southern Alleghenies	Breezewood ICM	I-70/I-76 (PA Turnpike)/US 30	Integrated Corridor Management		green	17			Ÿ	64	+++	100	60.3	1	1	8	ST-03
2	North Central	I-80 ICM (Exit 111 to 123)	I-80/PA-153/US 322/PA-879/PA-970	ICM. DMS	8099631406	green	16			· ·	64	+++	100	59.9	2	3	9	LT-06
2	SEDA-COG	I-80 ICM (Exit 173 to 185)	I-80/PA-64/PA-477	Integrated Corridor Management	9665323806	green	12			· v	64	+++	100	58.6	3	4	10	LT-07
2	Centre	I-80 ICM (Exit 147 to 158)	I-80/PA-144/PA-150	ICM, Variable Speed Displays	6349201413		7		,	· v	64	+++	100	57.1	2	5	11	ST-04
9	Johnstown	PA-56 Signal Improvements	PA-56, near US 219	Traffic Signal Enhancements		yellow	57			v	64	++	50	56.9	1	2	12	LT-08
9	Altoona	US 220-Business Signal Improvements	US 220-Business/Plank Road	CCTV, ICM, Signals		yellow	52			· v	64	++	50	55.5	1	3	13	LT-09
9	Johnstown	US 22 Queue Detection	US 22 Eastbound, near US 219	Queue Detection	1.705E+10	yellow	34			Ÿ	64	++	50	49.3	2	4	14	ST-05
various	SEDA-COG	I-80 CCTV Gaps	various	CCTV	2.2276E+10	green	32			Y	64	++	50	48.8	4	3	15	ST-06
various	various	I-80 TIM Team	I-80 corridor	TIM Team			6			Y	82	++	50	46.1	3	4	16	ST-07
various	various	Central Region Dynamic Curve Warning	various	Dynamic Curve Warning	1.0762E+10	green	23		- 7 -	Y	64	++	50	45.6	4	5	17	LT-10
9	Johnstown	US 219/Elton Road Queue Preemption	US 219 SB Off-Ramp at Elton Road	Traffic Signal Enhancements	6714363255	vellow	22		1.17.4.1	Y	64	++	50	45.4	3	5	18	ST-08
2	Centre	Philipsburg Signal Improvements	Philipsburg Borough	Traffic Signal Enhancements		yellow	21			Y	64	++	50	45.2	3	6	19	ST-09
2	various	I-80 Existing HAR Replacements	various	Replace HAR	1.2001E+10		17	1C	n/a	Y	64	++	50	43.8	5	7	20	ST-10
3	SEDA-COG	PA-54 Signal Improvements	PA-54, Danville	Signals, CCTV, DMS	8054054308	orange	40	2B	n/a	N	36	++	50	42.1	5	4	21	LT-11
2	Centre	Existing DMS Retrofit - Centre County	I-99/US 322, Port Matilda	DMS	8088102129		12	10	n/a	Y	64	++	50	41.9	4	8	22	ST-11
2	Centre	US 322, Philipsburg to I-99 ITS	US 322, west of I-99	Variable Speeds, CCTV, RWIS	8148391874		10	10	n/a	Y	64	++	50	41.5	5	9	23	ST-12
2	North Central	I-80 Slow Vehicle Warning	I-80 MM 120 to 111	Slow Vehicle Warning	8099631406		9	10	n/a	Y	64	++	50	41.1	3	10	24	ST-13
various	various	Central Region DMS Gaps	various	DMS		green	8	10	n/a	Υ	64	++	50	40.7	6	6	25	LT-12
various	various	I-99 TIM Team	I-99 corridor	TIM Team			2	10	n/a	Υ	64	++	50	38.8	7	7	26	ST-14
2	SEDA-COG	US 322 Slow Vehicle Warning	US 322, Seven Mountains	Slow Vehicle Warning			1	1C	n/a	Y	64	++	50	38.4	6	11	27	ST-15
2	Centre	I-99 CCTV Gaps	various	CCTV			1	1C	n/a	Y	64	++	50	38.3	6	12	28	ST-16
2	various	Existing Bridge De-Icing Retrofit	various	Bridge De-icing			0	1C	n/a	Y	64	++	50	38.0	8	13	29	ST-17
2	Centre	I-99 RWIS	I-99 at Skytop	CCTV, RWIS			0	10	n/a	Υ	64	++	50	38.0	7	13	29	ST-18
3	Williamsport	US 15 to I-180 Dynamic Curve Warning	US 15 SB, prior to I-180	Dynamic Curve Warning			0	10	n/a	Υ	64	++	50	38.0	2	5	29	ST-19
various	various	Central Region CCTV Gaps	various	CCTV			0	10	n/a	Υ	64	++	50	38.0	8	8	29	ST-20
9	Altoona	PA-36 Signal Improvements	PA-36, Roaring Spring to I-99	Traffic Signal Enhancements		green	21	. 3A	n/a	N	27	++	50	32.5	2	6	33	LT-13
3	Northern Tier	US 6 Corridor ITS	various	DMS, CCTV		yellow	15	2C	n/a	N	18	++	50	27.8	1	6	34	LT-14
2	SEDA-COG	PA-150 Signal Improvements	PA-150 (Hogan Blvd), near Mill Hall	Traffic Signal Enhancements		green	6	3A	n/a	N	27	++	50	27.8	7	15	35	LT-15
3	Northern Tier	Sayre Signal Improvements	US 220 Ramps/SR 1069, Sayre	Traffic Signal Enhancements		green	29	3C	n/a	N	0	++	50	26.2	2	7	36	LT-16
9	various	Existing DMS Retrofit - District 9-0	various	DMS			0	10	n/a	Y	64	+	0	21.3	10	7	37	ST-21
2	North Central	Existing DMS Retrofit - McKean County	US 219, near Bradford	DMS			0	10	n/a	Y	64	+	0	21.3	4	16	37	ST-22
2	SEDA-COG	US 22/322 RWIS	US 22/322, near Thompsontown	RWIS			0	10	n/a	Y	64	+	0	21.3	8	16	37	ST-23
2	Centre	PA-144 Truck Enforcement	PA-144, west of Centre Hall	Automated Truck Enforcement		yellow	13	2C	n/a	N	18	+	0	10.4	8	18	40	LT-17
2	Centre	PA-350 RWIS	PA-350, west of Bald Eagle	RWIS		orange	20	3B	n/a	N	9	+	0	9.6	9	19	41	ST-24
various	various	Special Event Use of Portable DMS	various	Portable DMS			0	2C	n/a	N	18	+	0	6.0	11	9	42	ST-25

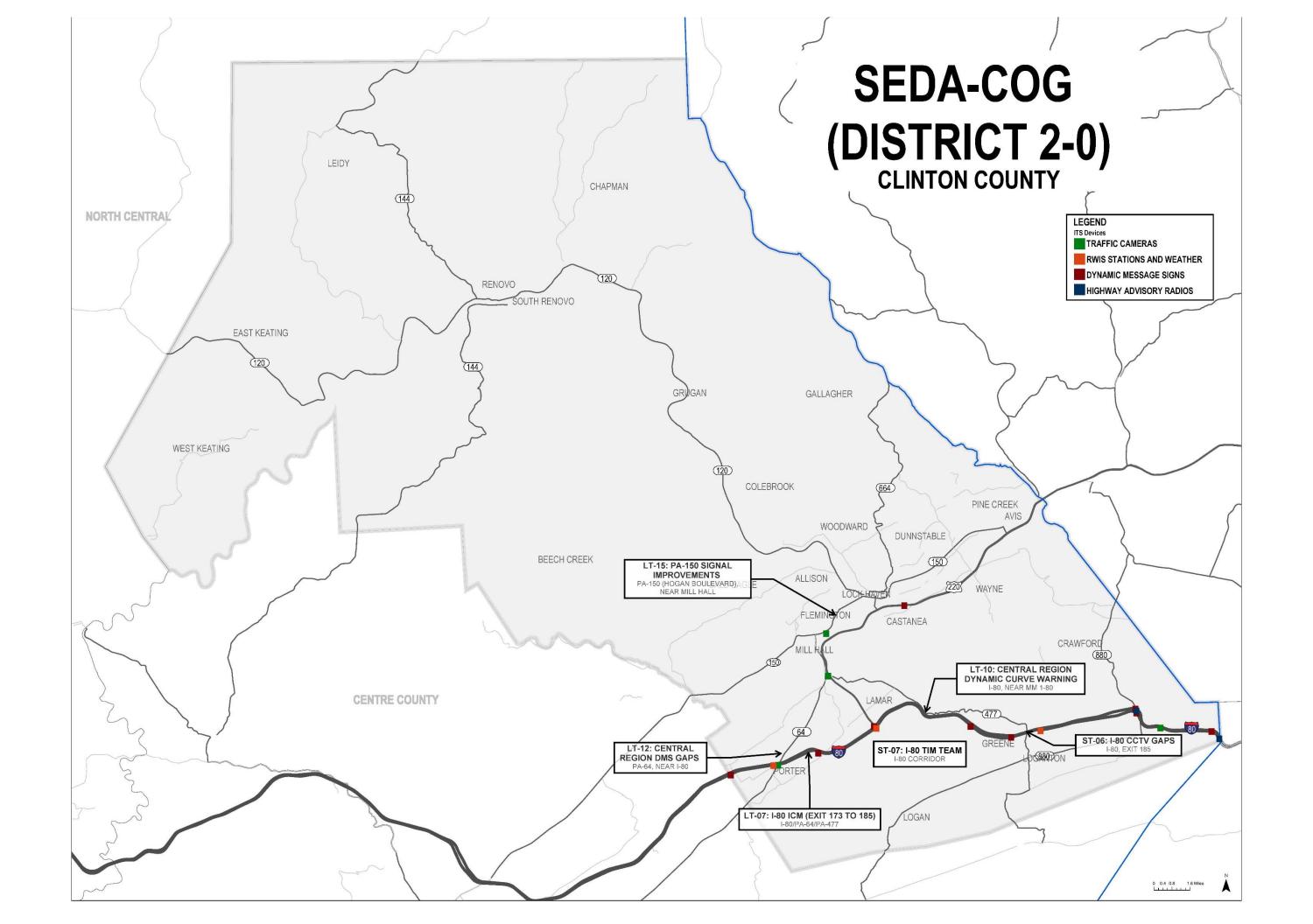
This data has been redacted pursuant to 75 Pa. C.S. §3754 and 23 U.S.C. §409

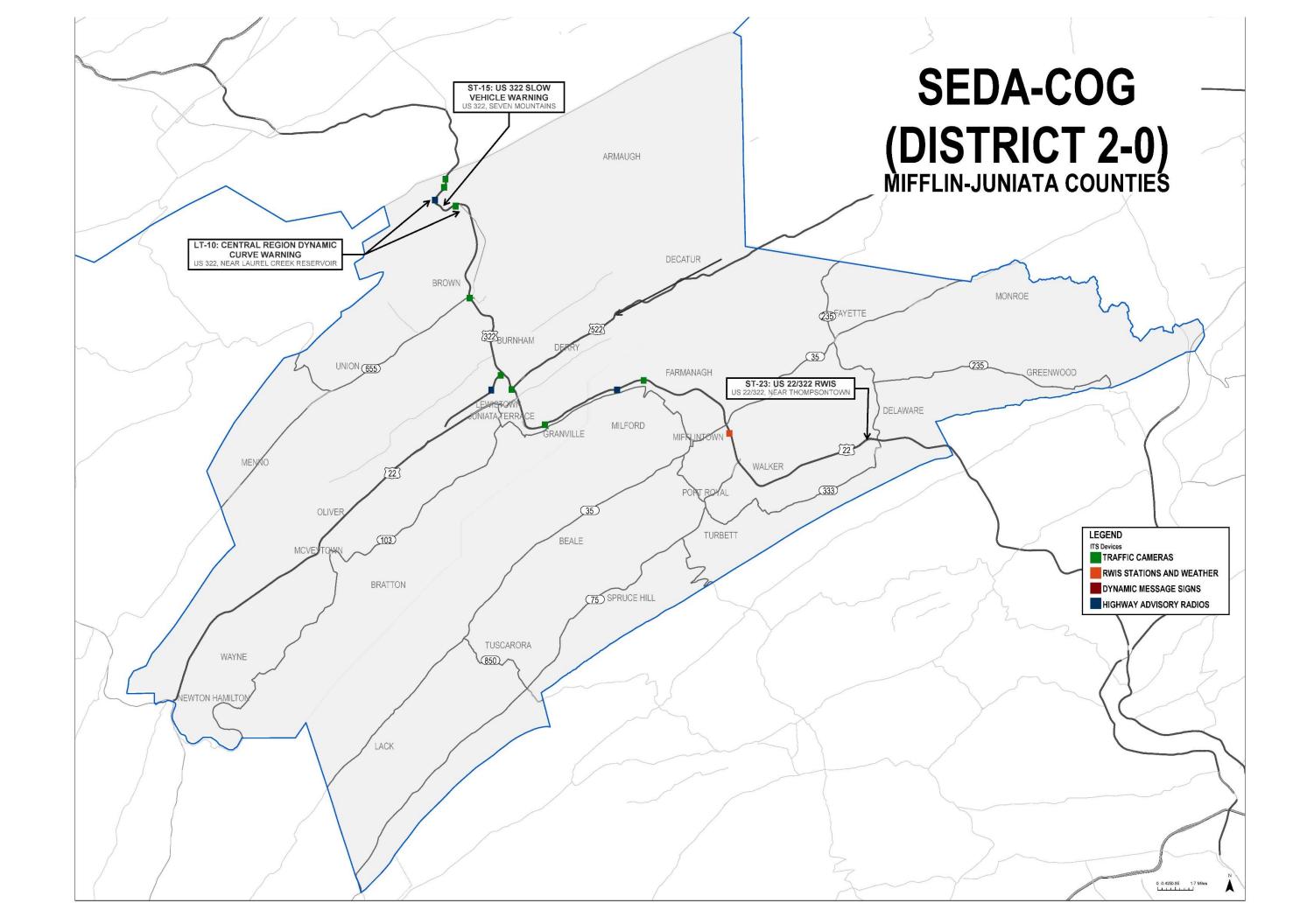
Appendix B. Planning Partner Project Maps

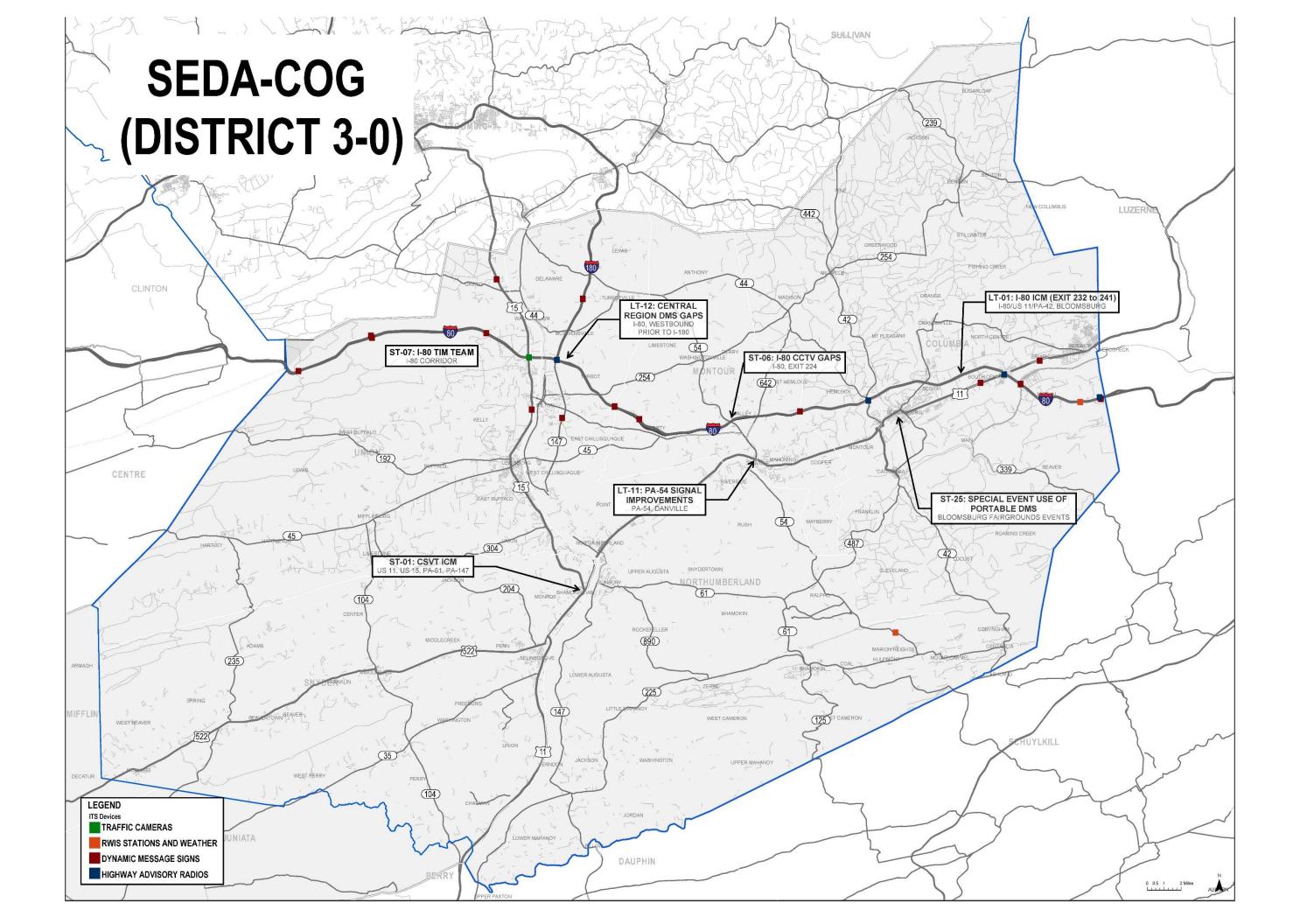


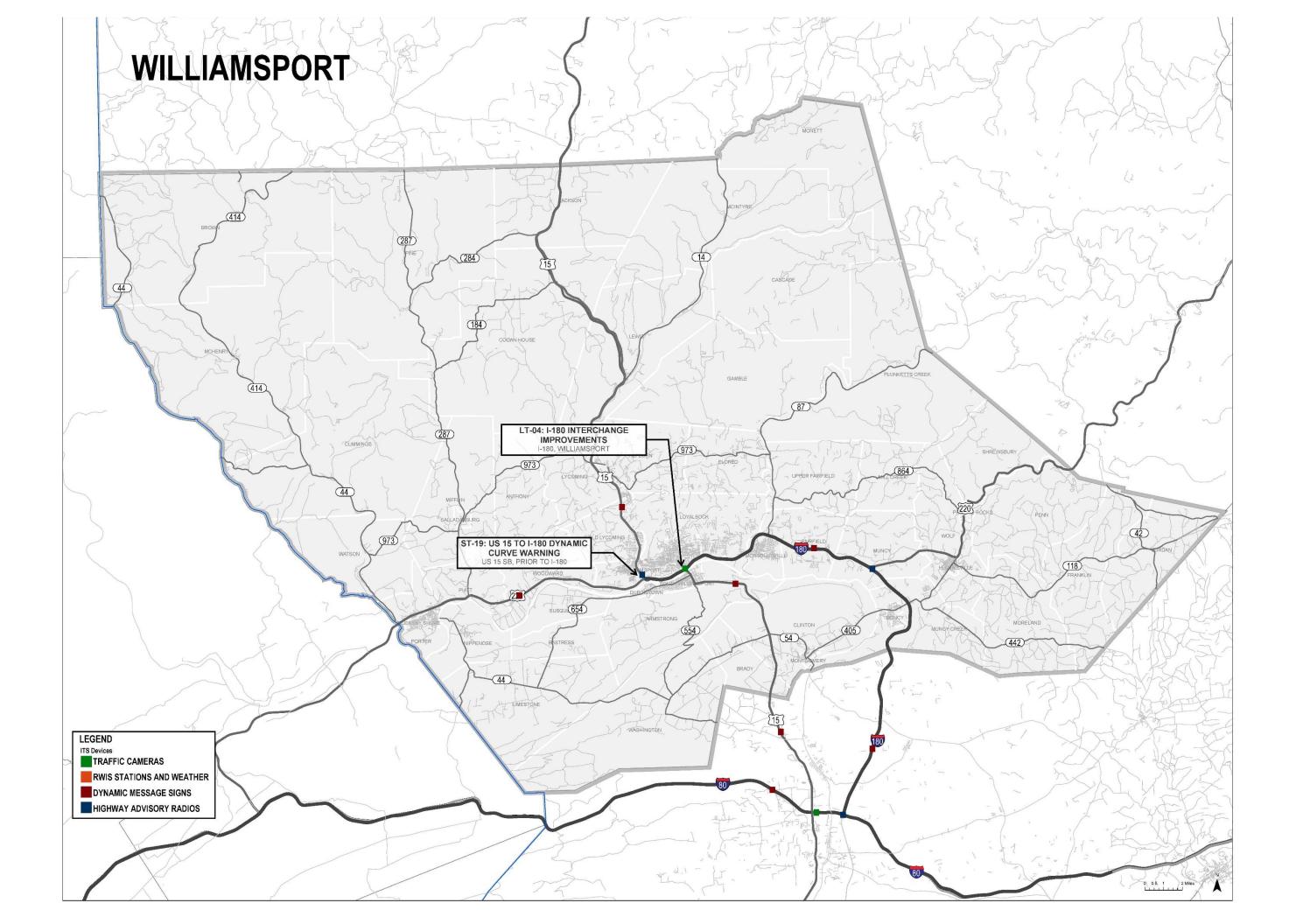




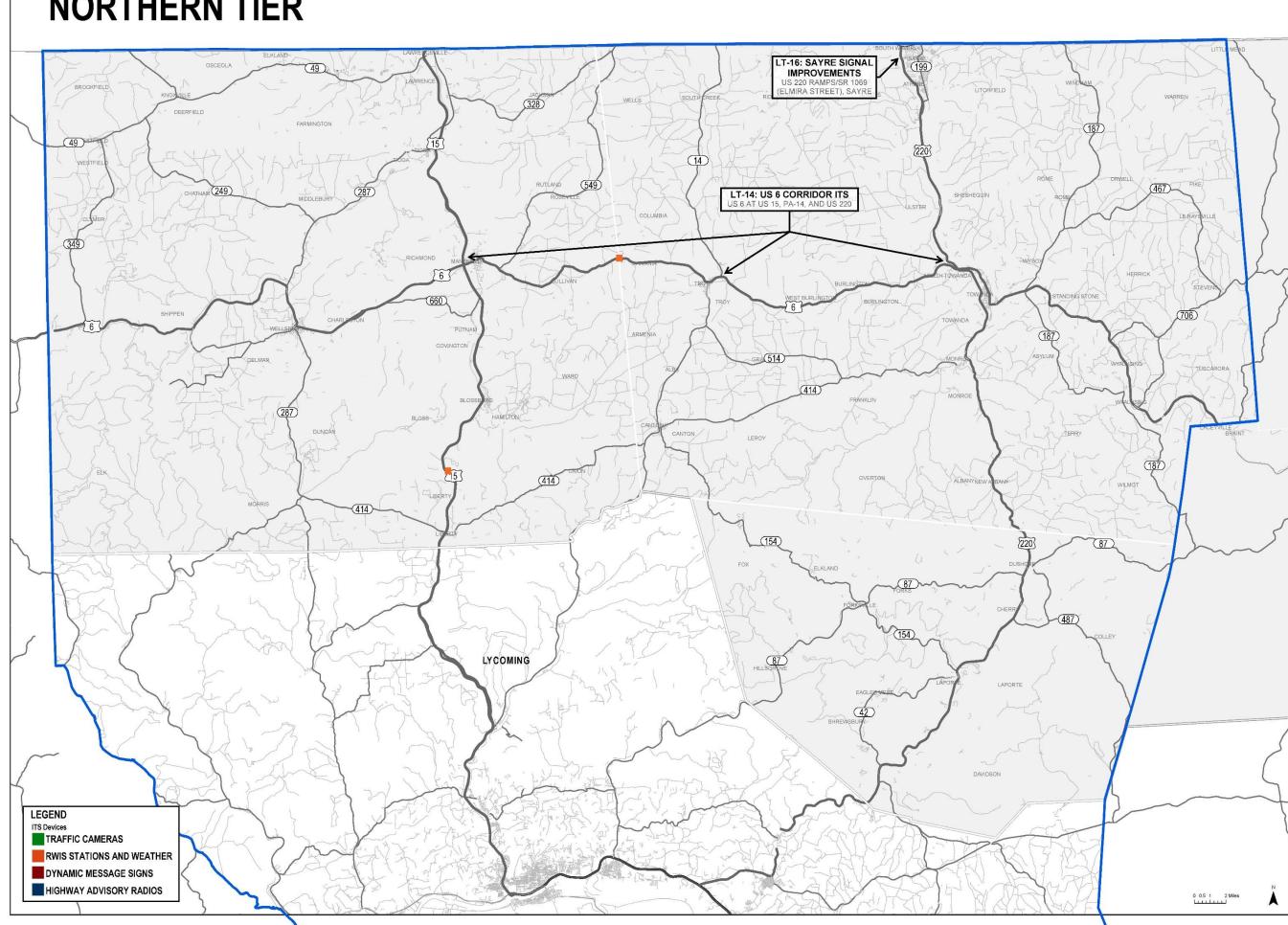


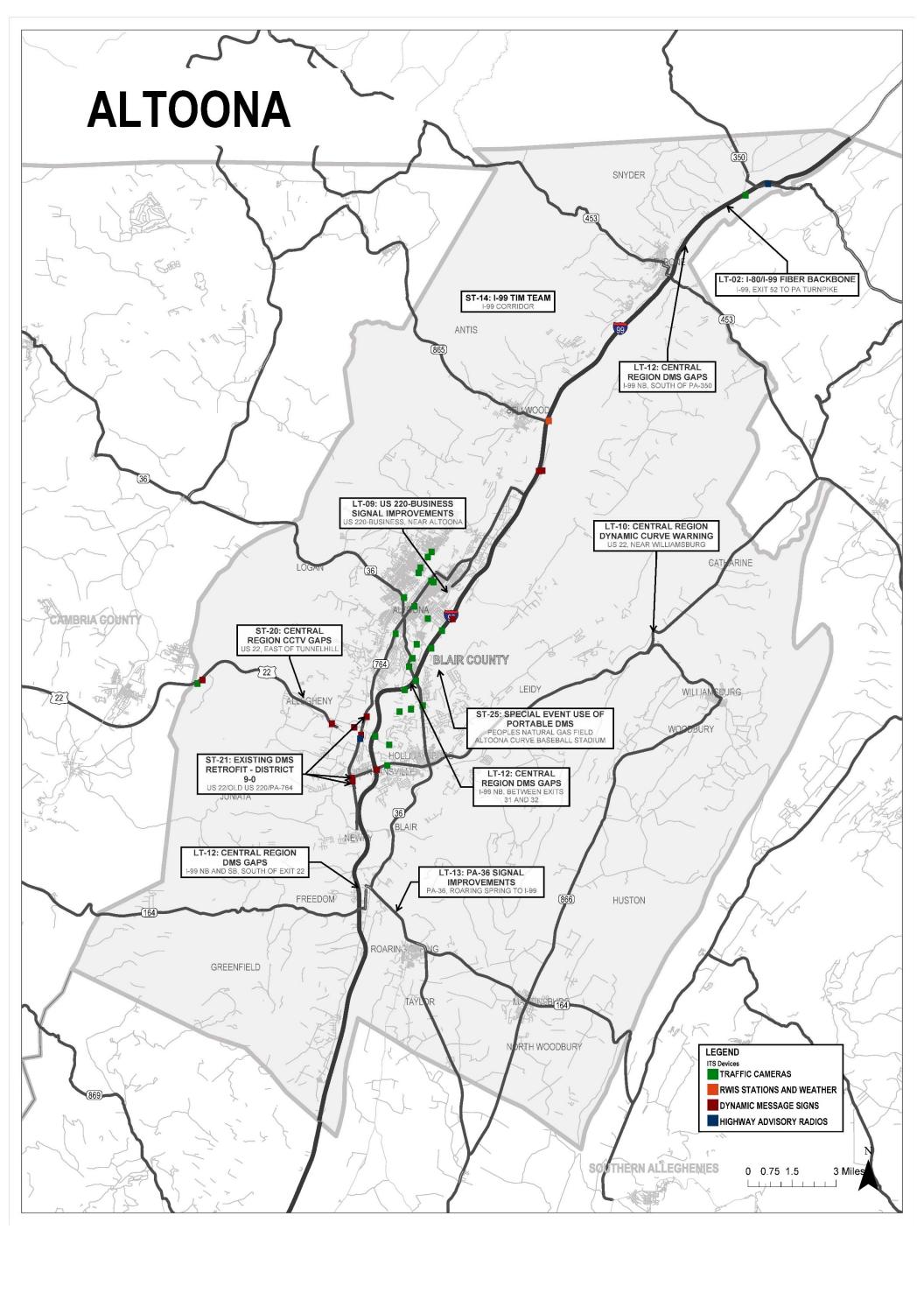


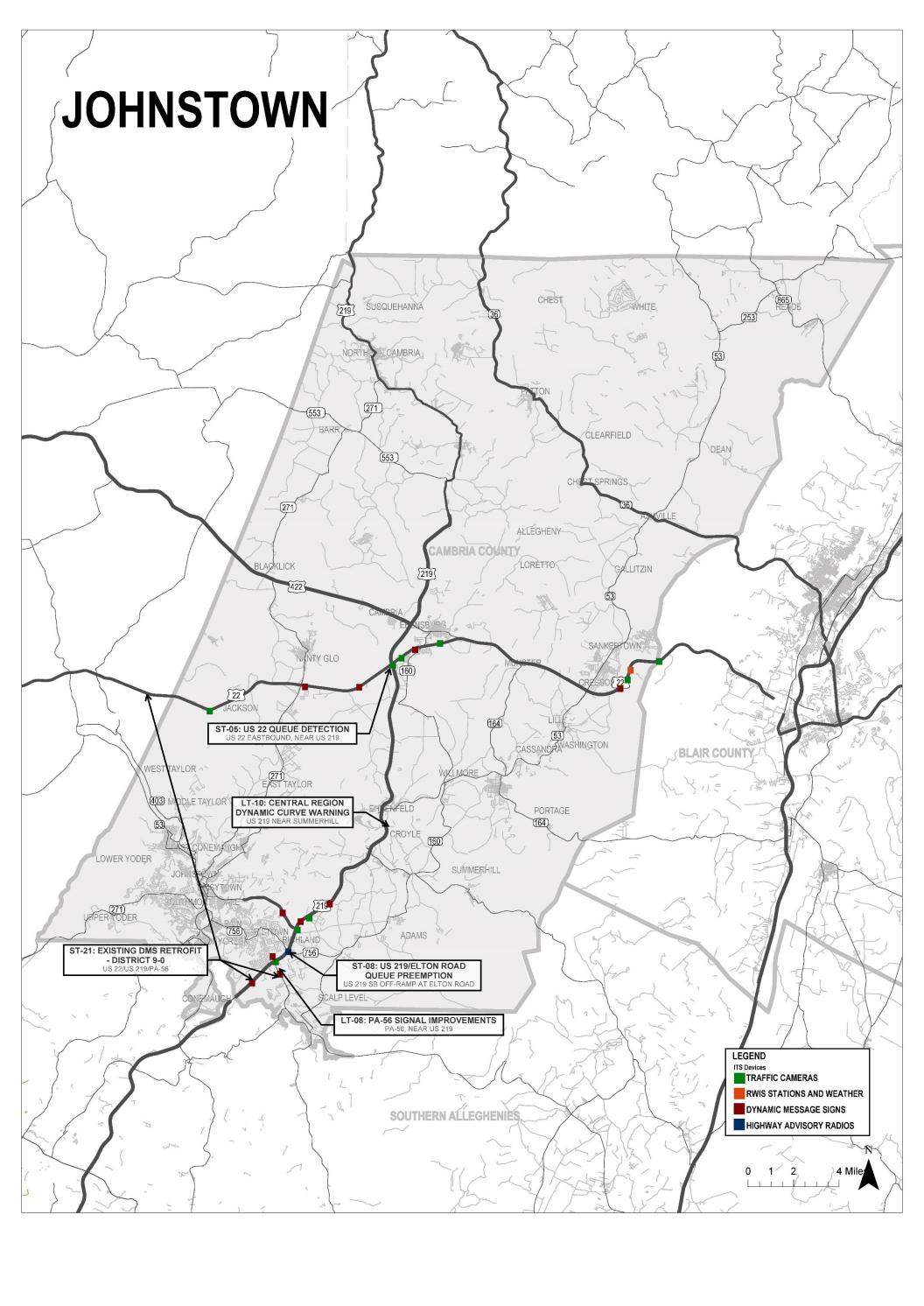


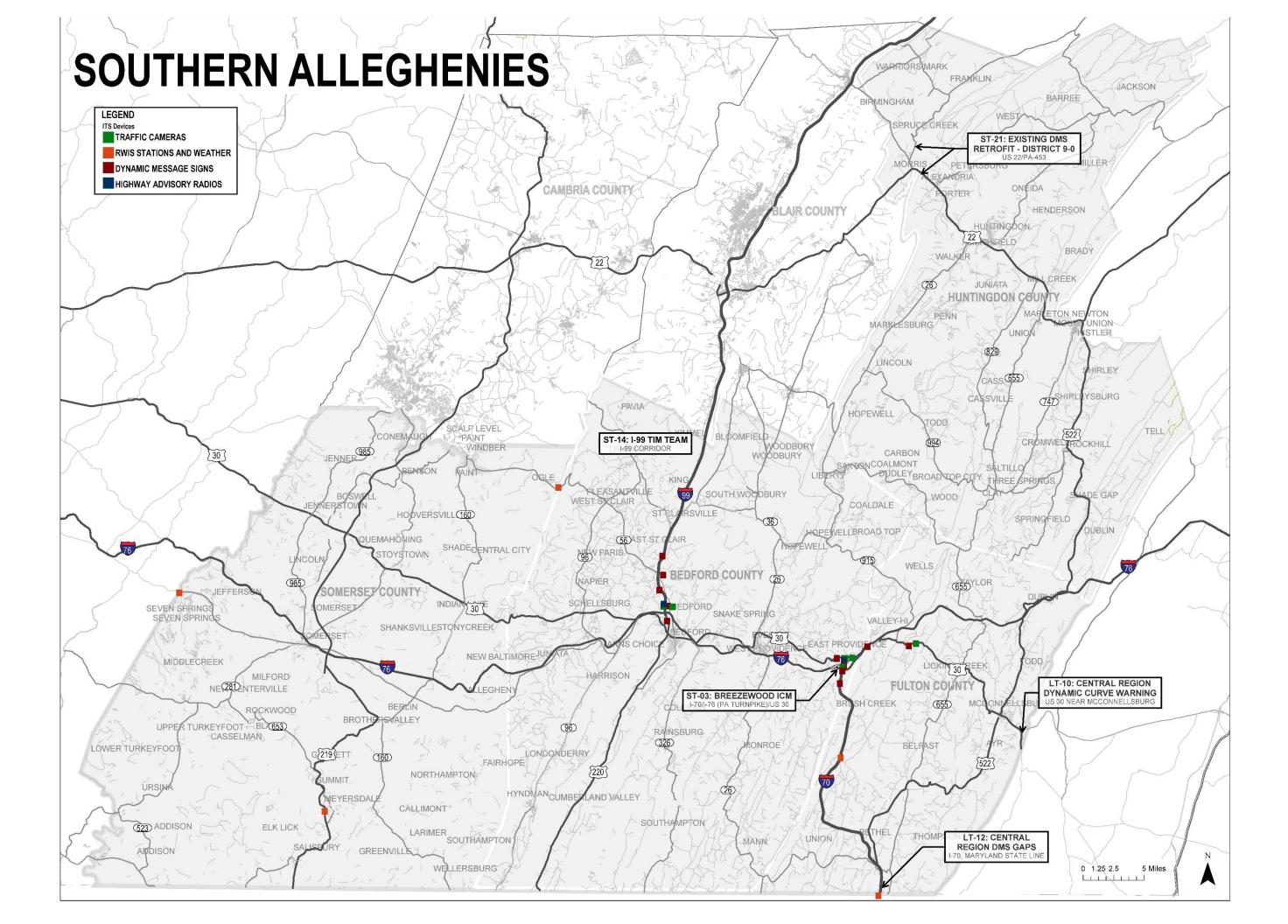


NORTHERN TIER









Appendix C. Short-Term Projects



ST-01: CSVT ICM+TIM Team

PROJECT DESCRIPTION AND SCOPE: Integrated Corridor Management in the Central Susquehanna Valley Transportation corridor, including US 11, US 15, PA-61, and PA-147. This project includes upgrading signal controllers at approximately 9 intersections in order to allow for command/control functionality. It also includes installation of 13 full-color DMS and 9 HD CCTV cameras. This project also includes the development of a TIM Team to optimize incident response.

STAKEHOLDERS: PennDOT 2-0 and 3-0; SEDA-COG MPO; Local Municipalities; Emergency Personnel

ESTIMATED SCHEDULE: 3-6 years

(estimate ITS contract for CSVT project will run between 2021-2024)

Life Cycle: 10-15 years

ESTIMATED COSTS:

Capital: \$5,442,000 Annual O&M: \$62,000

PROJECT TYPE: Planning & Deployment LEVEL OF EFFORT: Moderate

TECHNOLOGY COMPONENTS (if applicable): CCTV System; DMS System; Traffic Signal Systems; Telecommunications

PREREQUISITES AND DEPENDENCIES: For devices on proposed roadway sections, the completion of the current CSVT construction project.

PERFORMANCE MEASURES: Reduced Bottleneck Delay Surrogate; Improved Travel Time Ratio; Improved Inter-Agency Communications; Improved Incident Response Time

BENEFITS: Immediate improvements to traffic signal timing and progression through work zone as well as long-term improvement to ITS capabilities and incident management.





ST-02: I-80/I-99 Existing CCTV Replacements

PROJECT DESCRIPTION AND SCOPE: Replacement of six (6) existing CCTV cameras along I-80 and I-99 with HD cameras. The locations are as follows (listed by District ID): 1, 3, 4, 6, 9, and 10.

STAKEHOLDERS: PennDOT 2-0 and 9-0; Centre County MPO; Altoona MPO

ESTIMATED SCHEDULE: 1-3 years **ESTIMATED COSTS:**

Capital: \$110,000 Annual O&M: \$6,000

Life Cycle: 10-15 years

PROJECT TYPE: Deployment **LEVEL OF EFFORT:** Simple

TECHNOLOGY COMPONENTS (if applicable): CCTV System

PREREQUISITES AND DEPENDENCIES: N/A

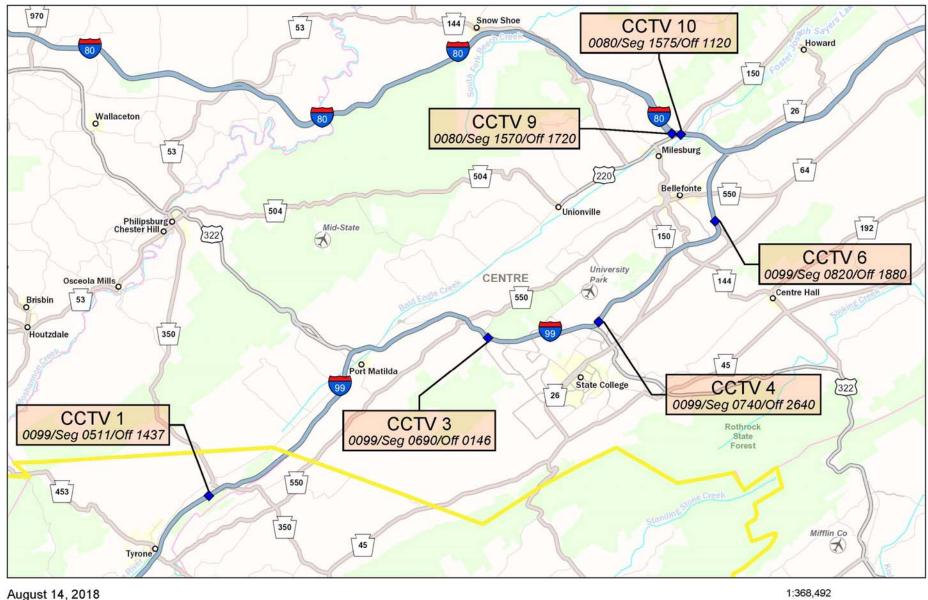
PERFORMANCE MEASURES: Reduce Required Maintenance Hours

BENEFITS: Vital to ensure that existing devices remain operable at these key locations for acquiring traffic surveillance at the RTMC.

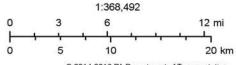




ST-02: I-80/I-99 Existing CCTV Replacements



I-80/I-99 Existing CCTV Replacements



© 2014-2016 PA Department of Transportation

ST-03: Breezewood ICM

PROJECT DESCRIPTION AND SCOPE: Improve interagency communication between PennDOT and the Pennsylvania Turnpike Commission (PTC) to improve operations at the junction of I-70, I-76, and US 30. Coordinate with PTC to gain access to existing PTC Pre-Entry DMS on I-70 westbound prior to I-70 Exit 149 (Everett) interchange. Install 1 HD CCTV camera at I-70 Everett interchange.

STAKEHOLDERS: PennDOT 2-0 and 9-0; Southern Alleghenies RPO

ESTIMATED SCHEDULE: 1-3 years **ESTIMATED COSTS:**

Capital: \$155,000 Annual O&M: \$950

Life Cycle: 10-15 years

PROJECT TYPE: Planning & Deployment LEVEL OF EFFORT: Moderate

TECHNOLOGY COMPONENTS (if applicable): CCTV System; Telecommunications

Prerequisites and Dependencies: N/A

PERFORMANCE MEASURES: Improved Incident Response Time; Improved Travel Time Ratio

BENEFITS: Improving incident management and operations in the vicinity of this important connection between two major interstates.



ST-03: Breezewood ICM

This figure has been redacted pursuant to 75 Pa. C.S. §3754 and 23 U.S.C. §409

ST-04: I-80 ICM (Exit 147 to 158)

PROJECT DESCRIPTION AND SCOPE: Integrated Corridor Management along I-80 between Exits 147 and 158 and along the parallel corridors of PA-144 and PA-150. This project would include upgrading the signal controller at 1 intersection in order to allow for command/control functionality. It also includes installation of 3 full-color Type A DMS signs and 1 HD CCTV camera. Camera can be mounted on existing signal pole. Variable speed displays should also be installed in both directions between these interchanges along I-80.

STAKEHOLDERS: PennDOT 2-0; Centre County MPO

ESTIMATED SCHEDULE: 1-3 years **ESTIMATED COSTS:**

Capital: \$3,679,000 Annual O&M: \$33,000

Life Cycle: 10-15 years

PROJECT TYPE: Deployment LEVEL OF EFFORT: Moderate

TECHNOLOGY COMPONENTS (if applicable): CCTV System; DMS System; Traffic Signal Systems;

Telecommunications; Variable Speed Limit System

Prerequisites and Dependencies: N/A

PERFORMANCE MEASURES: Improved Travel Time Ratio; Improved Incident Response Time; Decreased Crash Rate

BENEFITS: Improving incident management and operations on parallel corridors, optimizing the available capacity adjacent to I-80.

OTHER CONSIDERATIONS AND ISSUES: Installation of variable speed displays should be treated as a pilot. If successful, further deployments along I-80 and I-99 should be considered.





ST-05: US 22 Queue Detection

PROJECT DESCRIPTION AND SCOPE: Install queue warning system on eastbound US 22 near US 219 interchange. Queue detection should be placed west of signalized intersection of US 22 and Mini Mall Road. An existing DMS (Device ID #34) can be utilized to display generated queue warning messages.

STAKEHOLDERS: PennDOT 2-0 and 9-0; Johnstown MPO

ESTIMATED SCHEDULE: 1-3 years **ESTIMATED COSTS:**

Capital: \$66,000 Annual O&M: \$700

Life Cycle: 10-15 years

PROJECT TYPE: Deployment **LEVEL OF EFFORT:** Moderate

TECHNOLOGY COMPONENTS (if applicable): DMS System; Queue Detection System

Prerequisites and Dependencies: N/A

PERFORMANCE MEASURES: Reduction in Rear End Crashes; Reduced Bottleneck Delay Surrogate

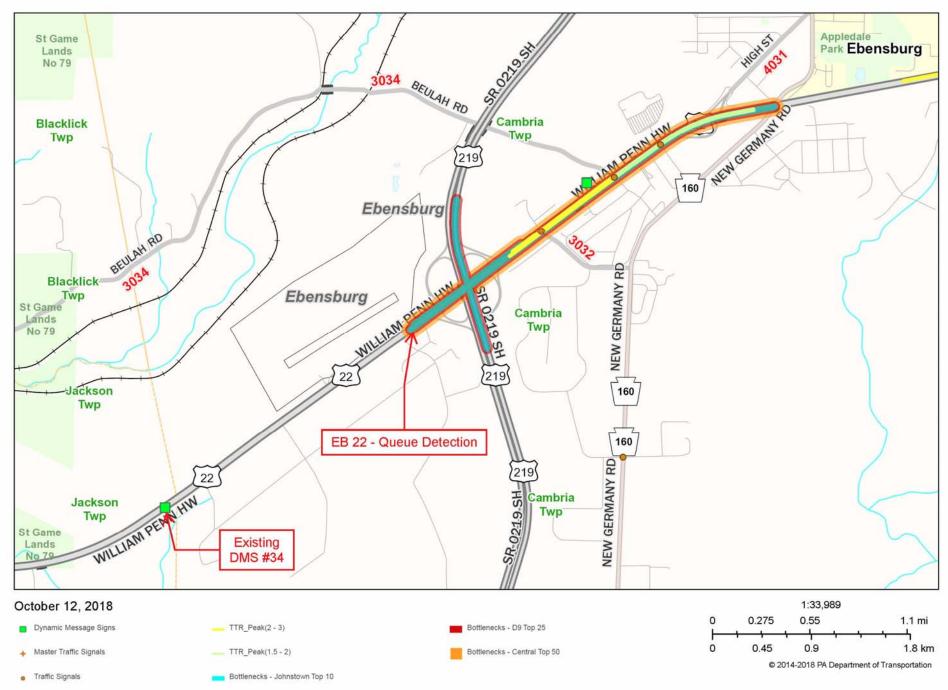
BENEFITS: Provide warning to drivers as they approach this congested signal corridor from a free flow, high speed section of highway with limited sight distance due to the US 219 overpass.

OTHER CONSIDERATIONS AND ISSUES: Results from current signal improvement project along this corridor should be monitored. This project should only be implemented if excessive queueing and rear end crashes continue.





ST-05: US 22 Queue Detection



ST-06: I-80 CCTV Gaps

PROJECT DESCRIPTION AND SCOPE: Install 2 HD CCTV cameras to fill gaps along I-80 corridor. Cameras would be placed near the following locations: Exit 185 and Exit 224.

STAKEHOLDERS: PennDOT 2-0 and 3-0; SEDA-COG MPO

ESTIMATED SCHEDULE: 1-3 years **ESTIMATED COSTS:**

Capital: \$245,000 Annual O&M: \$2,000

Life Cycle: 10-15 years

PROJECT TYPE: Deployment **LEVEL OF EFFORT:** Simple

TECHNOLOGY COMPONENTS (if applicable): CCTV System; Telecommunications

PREREQUISITES AND DEPENDENCIES: N/A

PERFORMANCE MEASURES: Improved Incident Response Time; Improved Travel Time Ratio

BENEFITS: Fill important gaps in cameras coverage along the I-80 corridor to improve incident response and congestion monitoring from the RTMC.

OTHER CONSIDERATIONS AND ISSUES: Proposed CCTV camera at Exit 185 is also included in Project LT-07, I-80 ICM (Exit 173 to 185).



ST-06: I-80 CCTV Gaps



ST-07: I-80 TIM Team

PROJECT DESCRIPTION AND SCOPE: Establish TIM Team for I-80 corridor.

STAKEHOLDERS: PennDOT 2-0 and 3-0; Centre County MPO; North Central RPO; SEDA-COG

MPO; Local Municipalities; Emergency Personnel

ESTIMATED SCHEDULE: 1 year **ESTIMATED COSTS:**

Capital: \$20,000 Annual O&M: N/A

Life Cycle: N/A

PROJECT TYPE: Planning LEVEL OF EFFORT: Simple

TECHNOLOGY COMPONENTS (if applicable): N/A

Prerequisites and Dependencies: N/A

PERFORMANCE MEASURES: Improved Inter-Agency Communications; Improved Incident Response Time; Improved Incident Clearance Time; Reduction in Secondary Crashes

BENEFITS: Improved incident management and coordination increasing safety for motorists and emergency responders.



ST-08: US 219/Elton Road Queue Preemption

PROJECT DESCRIPTION AND SCOPE: Add queue preemption to US 219 southbound off-ramp at signalized intersection with Elton Road (PA-756). Also, add lane use control to eastbound Elton Road at Theatre Drive so that through lane can become through/right at peak times of day for this right turn movement.

STAKEHOLDERS: PennDOT 2-0 and 9-0; Johnstown MPO

ESTIMATED SCHEDULE: 1-3 years **ESTIMATED COSTS:**

Capital: \$60,000 Annual O&M: \$500

Life Cycle: 10-15 years

PROJECT TYPE: Deployment LEVEL OF EFFORT: Moderate

TECHNOLOGY COMPONENTS (if applicable): Traffic Signal System

PREREQUISITES AND DEPENDENCIES: N/A

PERFORMANCE MEASURES: Reduction in Rear End Crashes; Improved Travel Time Ratio

BENEFITS: Reduce queuing on southbound US 219 off-ramp and improve traffic flow along the corridor. Minimize risk of ramp queuing onto mainline US 219.



ST-08: US 219/Elton Road Queue Preemption

This figure has been redacted pursuant to 75 Pa. C.S. §3754 and 23 U.S.C. §409

ST-09: Philipsburg Traffic Signal Improvements

PROJECT DESCRIPTION AND SCOPE: Upgrade signal controllers at 5 signalized intersections in order to allow for command/control functionality and performance measures. Upgrade all signal equipment at 2 of the intersections (Philipsburg-Railroad system). Improve coordination along the Rush-Railroad and Philipsburg-Railroad systems.

STAKEHOLDERS: PennDOT 2-0; Centre County MPO

ESTIMATED SCHEDULE: 1-3 years **ESTIMATED COSTS:**

Capital: \$325,000 Annual O&M: \$1,800

Life Cycle: 10-15 years

PROJECT TYPE: Deployment LEVEL OF EFFORT: Moderate

TECHNOLOGY COMPONENTS (if applicable): Traffic Signal Systems

PREREQUISITES AND DEPENDENCIES: N/A

PERFORMANCE MEASURES: Improved Travel Time Ratio

BENEFITS: Improved traffic flow and reduced congestion along an important signalized corridor within the region.





ST-10: I-80 Existing HAR Replacements

PROJECT DESCRIPTION AND SCOPE: Replacement of 11 existing Highway Advisory Radio (HAR) transmitters along I-80. The HAR transmitters are as follows (listed by District ID): 101, 106, 111, 120, 133, 147, 161, 173, 178, 185, and 192.

STAKEHOLDERS: PennDOT 2-0; Centre County MPO; North Central RPO; SEDA-COG MPO

ESTIMATED SCHEDULE: 1-3 years **ESTIMATED COSTS:**

Capital: \$1,100,000 Annual O&M: \$4,000

Life Cycle: 10-15 years

PROJECT TYPE: Deployment LEVEL OF EFFORT: Moderate

TECHNOLOGY COMPONENTS (if applicable): HAR System

PREREQUISITES AND DEPENDENCIES: N/A

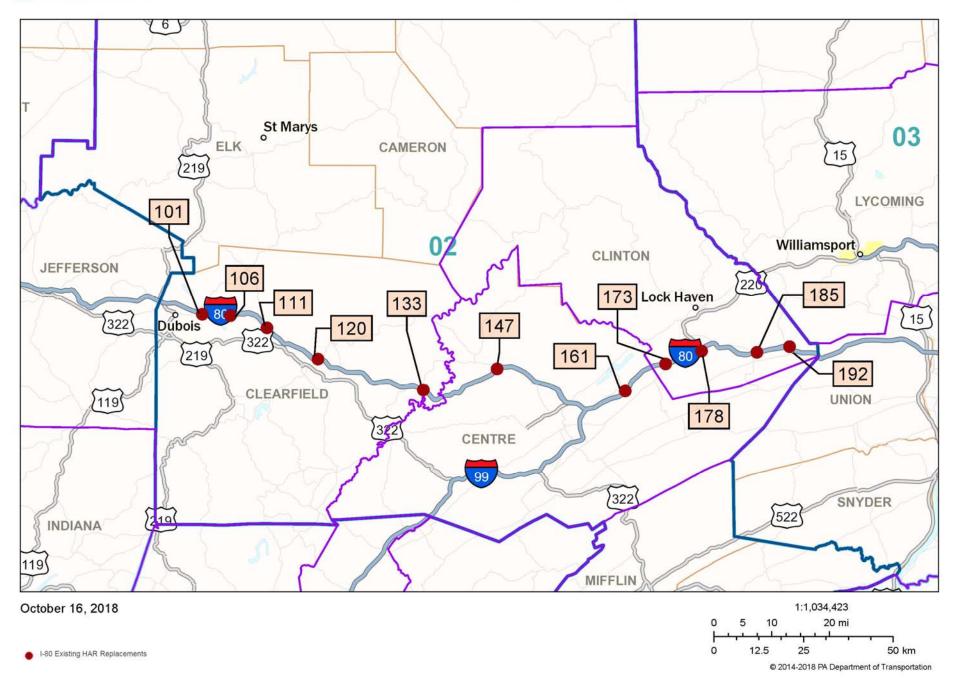
PERFORMANCE MEASURES: Reduce Required Maintenance Hours

BENEFITS: Vital to ensure that existing devices remain operable to continue providing traveler information at important locations





ST-10: I-80 Existing HAR Replacements



ST-11: Existing DMS Retrofit – Centre County

PROJECT DESCRIPTION AND SCOPE: Retrofit of 2 existing DMS signs in Centre County to include full-color display. Locations are on I-99, south of US 322 (Device # 3) and US 322, west of I-99 (Device # 4).

STAKEHOLDERS: PennDOT 2-0; Centre County MPO

ESTIMATED SCHEDULE: 1-3 years **ESTIMATED COSTS:**

Capital: \$105,000 Annual O&M: \$3,800

Life Cycle: 10-15 years

PROJECT TYPE: Deployment **LEVEL OF EFFORT:** Simple

TECHNOLOGY COMPONENTS (if applicable): DMS System

PREREQUISITES AND DEPENDENCIES: N/A

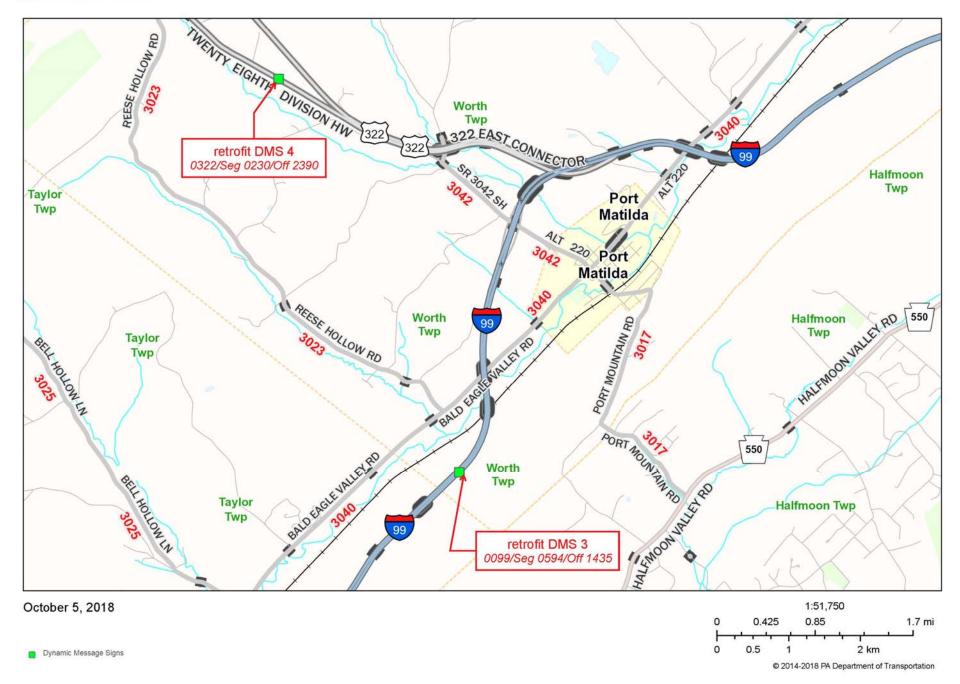
PERFORMANCE MEASURES: Reduce Required Maintenance Hours

BENEFITS: Vital to ensure that existing devices remain operable at these key locations for providing traveler information.





ST-11: Existing DMS Retrofit - Centre County



ST-12: US 322, Philipsburg to I-99 ITS

PROJECT DESCRIPTION AND SCOPE: Install variable speed limit system along approximately 7 miles of US 322, west of I-99. Install 1 HD CCTV camera along this section. Install RWIS near SR 0322 Segment 0100/Offset 450.

STAKEHOLDERS: PennDOT 2-0; Centre County MPO

ESTIMATED SCHEDULE: 1-3 years **ESTIMATED COSTS:**

Capital: \$2,300,000 Annual O&M: \$19,500

Life Cycle: 10-15 years

PROJECT TYPE: Deployment LEVEL OF EFFORT: Moderate

TECHNOLOGY COMPONENTS (if applicable): Variable Speed Limit System, CCTV System, RWIS

System

Prerequisites and Dependencies: N/A

PERFORMANCE MEASURES: Reduced Crash Rates; Improved Incident Response Time; Improved Travel Time Ratio

BENEFITS: Installation of variable speed limit signing will improve safety in this hilly, windy section of US 322 which is prone to winter weather issues. Also improve camera coverage and weather monitoring through this section.





ST-13: I-80 Slow Vehicle Warning

PROJECT DESCRIPTION AND SCOPE: Install slow vehicle warning system along I-80 from approximately MM 111 to MM 120 in westbound direction. Provided side-mounted radar detection to determine speeds and a full-color DMS sign to provide upstream notification.

STAKEHOLDERS: PennDOT 2-0; North Central RPO

ESTIMATED SCHEDULE: 1-3 years **ESTIMATED COSTS:**

Capital: \$1,010,000 Annual O&M: \$11,500

Life Cycle: 10-15 years

PROJECT TYPE: Deployment LEVEL OF EFFORT: Moderate

TECHNOLOGY COMPONENTS (if applicable): Slow Vehicle Warning System; DMS System

PREREQUISITES AND DEPENDENCIES: N/A

PERFORMANCE MEASURES: Reduced Crash Rates; Improved Travel Time Ratio

BENEFITS: Warn drivers of downstream slow-moving vehicles, likely tractor trailers, allowing them to change lanes and safely pass. This should improve traffic flow and increase safety along this stretch of I-80.





ST-13: I-80 Slow Vehicle Warning

This figure has been redacted pursuant to 75 Pa. C.S. §3754 and 23 U.S.C. §409

ST-14: I-99 TIM Team

PROJECT DESCRIPTION AND SCOPE: Establish TIM Team for I-99 corridor.

STAKEHOLDERS: PennDOT 2-0 and 9-0; Centre County MPO; Altoona MPO; Southern Alleghenies

RPO; Local Municipalities; Emergency Personnel

ESTIMATED SCHEDULE: 1 year ESTIMATED COSTS:

Capital: \$20,000 Annual O&M: N/A

Life Cycle: N/A

PROJECT TYPE: Planning LEVEL OF EFFORT: Simple

TECHNOLOGY COMPONENTS (if applicable): N/A

PREREQUISITES AND DEPENDENCIES: N/A

PERFORMANCE MEASURES: Improved Inter-Agency Communications; Improved Incident Response Time; Improved Incident Clearance Time; Reduction in Secondary Crashes

BENEFITS: Improved incident management and coordination increasing safety for motorists and emergency responders.



ST-15: US 322 Slow Vehicle Warning

PROJECT DESCRIPTION AND SCOPE: Install slow vehicle warning system along an approximately 6-mile section of US 322 which runs through the Seven Mountains area. System should be installed in westbound direction. Provided side-mounted radar detection to determine speeds and a full-color Type A DMS sign to provide upstream notification.

STAKEHOLDERS: PennDOT 2-0; SEDA-COG MPO

ESTIMATED SCHEDULE: 1-3 years **ESTIMATED COSTS:**

Capital: \$342,000 Annual O&M: \$3,000

Life Cycle: 10-15 years

PROJECT TYPE: Deployment LEVEL OF EFFORT: Moderate

TECHNOLOGY COMPONENTS (if applicable): Slow Vehicle Warning System; DMS System

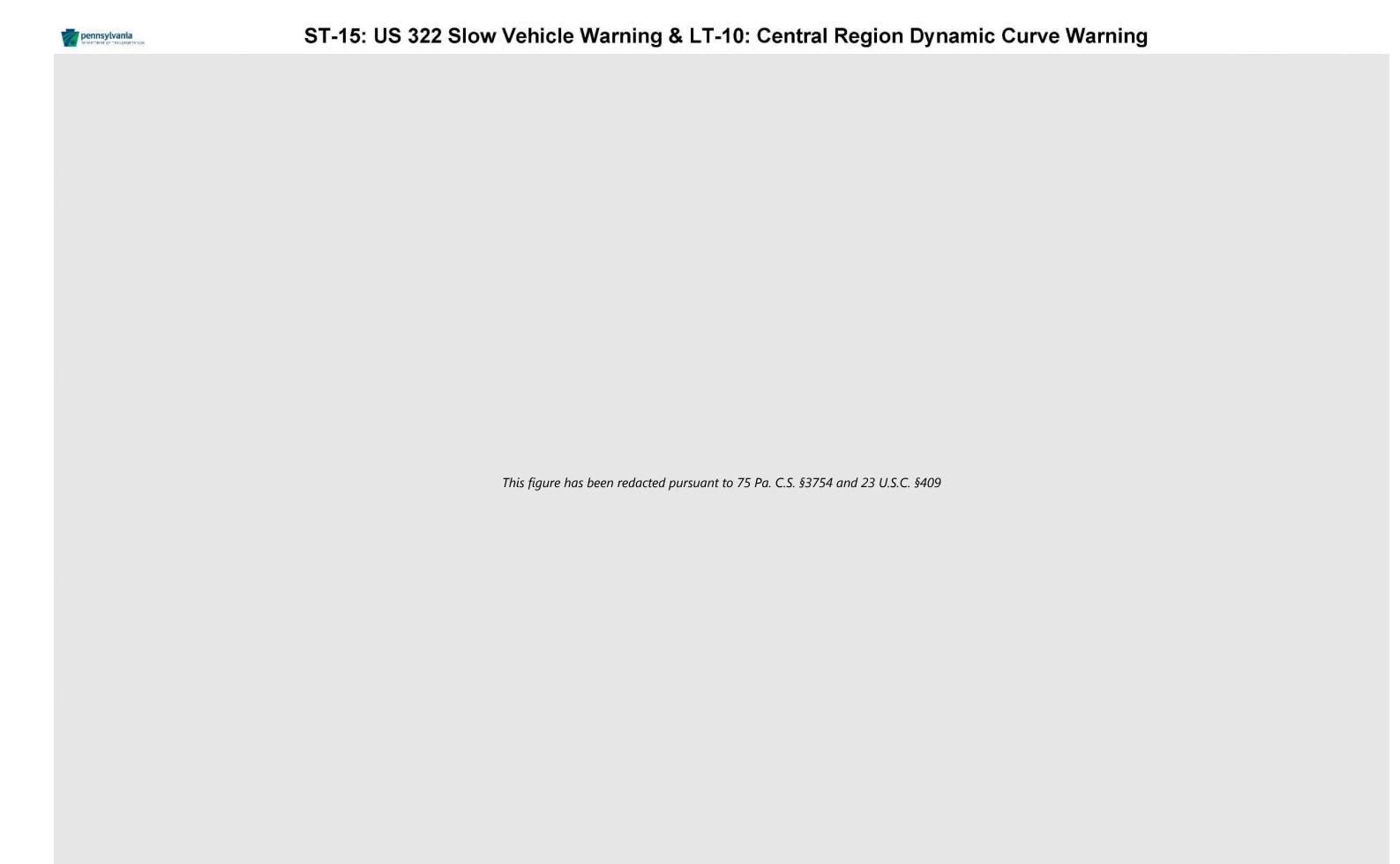
PREREQUISITES AND DEPENDENCIES: N/A

PERFORMANCE MEASURES: Reduced Crash Rates; Improved Traveler Time Ratio

BENEFITS: Warn drivers of downstream slow-moving vehicles, likely tractor trailers, allowing them to change lanes and safely pass. This should improve traffic flow and increase safety along this stretch of US 322.

OTHER CONSIDERATIONS AND ISSUES: LT-11: Central Region Dynamic Curve Warning includes deployments at 2 curves within this project area. Those Curve Warning systems could also be integrated into this project.





ST-16: I-99 CCTV Gaps

PROJECT DESCRIPTION AND SCOPE: Install 14 HD CCTV cameras along I-99 from Port Matilda to I-80 in Centre County, including 10 cameras mounted on existing sign structures, 2 mounted on existing DMS, and 2 mounted on new poles.

STAKEHOLDERS: PennDOT 2-0; Centre County MPO

ESTIMATED SCHEDULE: 4+ years **ESTIMATED COSTS:**

Capital: \$700,000 Annual O&M: \$13,000

Life Cycle: 10-15 years

PROJECT TYPE: Deployment LEVEL OF EFFORT: Moderate

TECHNOLOGY COMPONENTS (if applicable): CCTV System; Telecommunications

PREREQUISITES AND DEPENDENCIES: Can be completed in conjunction with the I-99 segments of

LT-02: I-80/I-99 Fiber Backbone

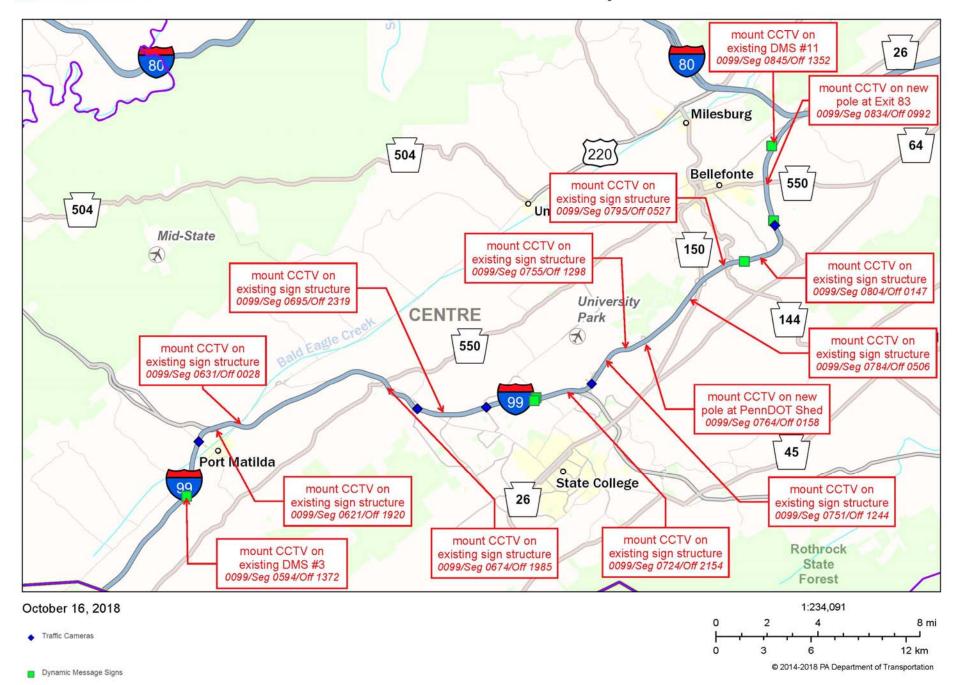
PERFORMANCE MEASURES: Improved Incident Response Time

BENEFITS: Fill in gaps in camera coverage along I-99 through Centre County to improve incident response and congestion monitoring from the RTMC.





ST-16: I-99 CCTV Gaps



ST-17: Existing Bridge De-Icing Retrofit

PROJECT DESCRIPTION AND SCOPE: Retrofit of 2 existing Bridge De-icing systems on I-80. Locations include the I-80 bridge over Eagle Valley Road in Centre County and the I-80 bridge over Anderson Creek in Clearfield County.

STAKEHOLDERS: PennDOT 2-0; Centre County MPO; North Central RPO

ESTIMATED SCHEDULE: 1-3 years **ESTIMATED COSTS:**

Capital: \$610,000 Annual O&M: \$5,000

Life Cycle: 10-15 years

PROJECT TYPE: Deployment **LEVEL OF EFFORT:** Simple

TECHNOLOGY COMPONENTS (if applicable): Bridge De-Icing System

PREREQUISITES AND DEPENDENCIES: N/A

PERFORMANCE MEASURES: Reduced Winter Weather Crashes; Reduce Required Maintenance Hours

BENEFITS: Vital to ensure that existing devices remain operable at these key locations along I-80.



ST-17: Existing Bridge De-Icing Retrofit



17 km

4.25

8.5

© 2014-2018 PA Department of Transportation

ST-18: I-99 RWIS

PROJECT DESCRIPTION AND SCOPE: Install 1 Road Weather Information System (RWIS) and 1 CCTV camera on I-99 near Skytop.

STAKEHOLDERS: PennDOT 2-0; Centre County MPO

ESTIMATED SCHEDULE: 1-3 years **ESTIMATED COSTS:**

Capital: \$245,000 Annual O&M: \$1,900

Life Cycle: 10-15 years

PROJECT TYPE: Deployment **LEVEL OF EFFORT:** Simple

TECHNOLOGY COMPONENTS (if applicable): CCTV System; RWIS System

PREREQUISITES AND DEPENDENCIES: N/A

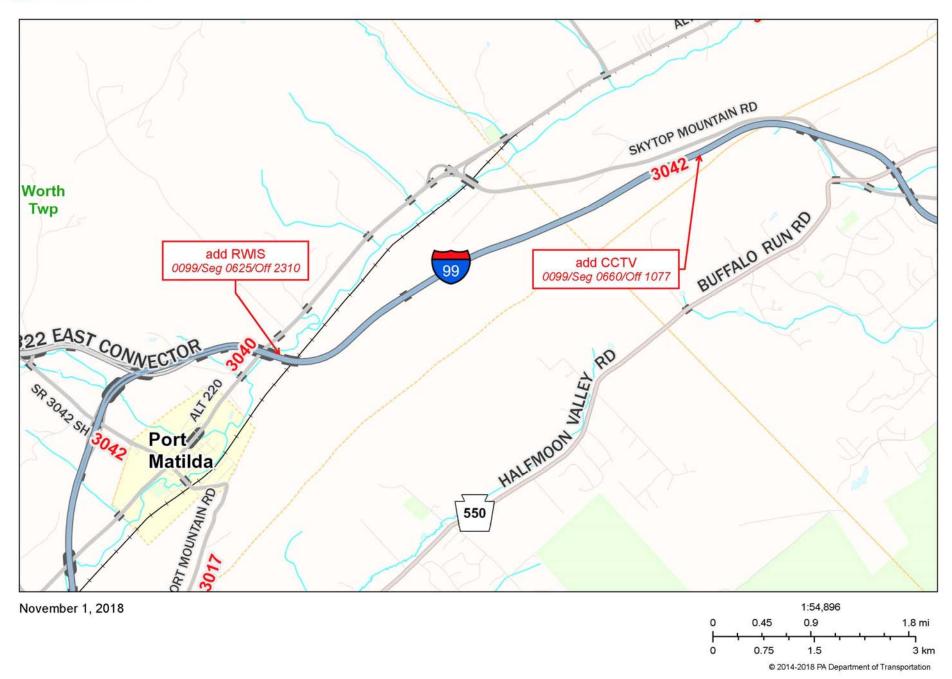
PERFORMANCE MEASURES: Reduced Winter Weather Crashes; Improved Incident Response Time; Improved Travel Time Ratio

BENEFITS: Improve monitoring of weather and roadway conditions, particularly during winter weather. Improve plowing and winter maintenance response.





ST-18: I-99 RWIS



ST-19: US 15 to I-180 Dynamic Curve Warning

PROJECT DESCRIPTION AND SCOPE: Install Dynamic Curve Warning system on southbound US 15 ramp to eastbound I-180. Curve warning alerts will be broadcast via 1 full-color Type A DMS located upstream on southbound US 15. Side-mounted radar detection will be utilized to determine speeds.

STAKEHOLDERS: PennDOT 2-0 and 3-0; Williamsport MPO

ESTIMATED SCHEDULE: 1-3 years **ESTIMATED COSTS:**

Capital: \$262,000 Annual O&M: \$2,100

Life Cycle: 10-15 years

PROJECT TYPE: Deployment LEVEL OF EFFORT: Moderate

TECHNOLOGY COMPONENTS (if applicable): Dynamic Curve Warning System; DMS System

PREREQUISITES AND DEPENDENCIES: N/A

PERFORMANCE MEASURES: Reduced Curve Road Crash Rate

BENEFITS: Reduce crashes, particularly at high speeds, in the area of this curve which merges US 15 onto eastbound I-180.





ST-19: US 15 to I-180 Dynamic Curve Warning



October 16, 2018



ST-20: Central Region CCTV Gaps

PROJECT DESCRIPTION AND SCOPE: Install 4 HD CCTV cameras in Central Region. Locations include:

- US 22, east of Tunnelhill
- US 219 and US 6 intersection
- I-80 near MM 106
- I-80 near MM 116

STAKEHOLDERS: PennDOT 2-0 and 9-0; North Central RPO; Altoona MPO

ESTIMATED SCHEDULE: 1-3 years ESTIMATED COSTS:

Capital: \$462,000 Annual O&M: \$4,000

Life Cycle: 10-15 years

PROJECT TYPE: Deployment LEVEL OF EFFORT: Moderate

TECHNOLOGY COMPONENTS (if applicable): CCTV System; Telecommunications

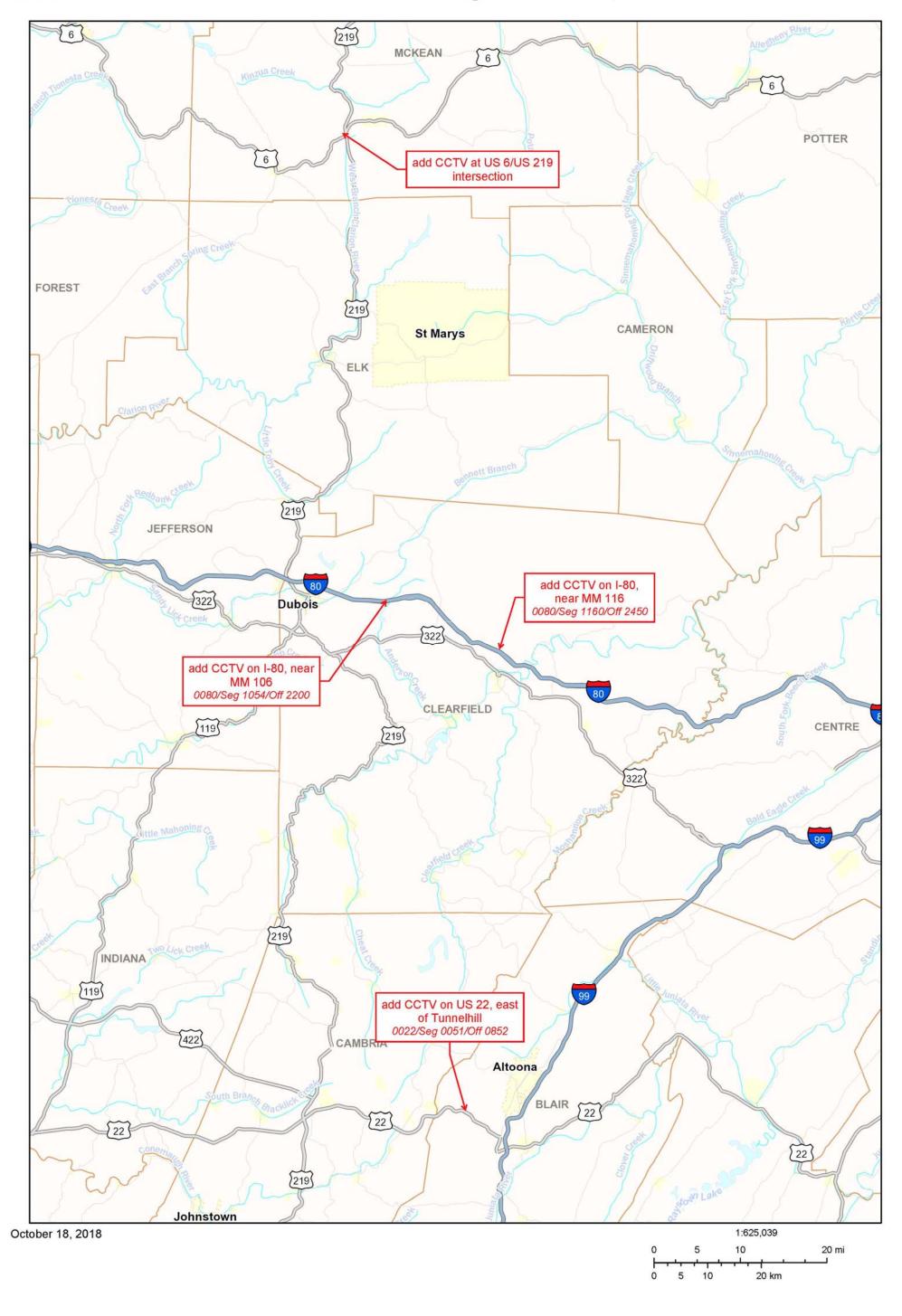
Prerequisites and Dependencies: N/A

PERFORMANCE MEASURES: Improved Incident Response Time; Improved Travel Time Ratio

BENEFITS: Fill in gaps in camera coverage throughout the region in order to improve incident response and congestion monitoring from the RTMC.



ST-20: Central Region CCTV Gaps



© 2014-2018 PA Department of Transportation

ST-21: Existing DMS Retrofit – District 9-0

PROJECT DESCRIPTION AND SCOPE: Retrofit of 8 existing DMS signs in PennDOT District 9-0. Locations are as follows:

- SR 3013 NB (DMS 09-001)
- US 22 WB (DMS 09-002)
- PA-764 SB (DMS 09-003)
- US 22 WB (DMS 09-012)
- US 22 EB (DMS 09-017)
- PA-453 SB (DMS 09-018)
- US 219 NB (DMS 09-026)
- PA-56 WB (DMS 09-028)

ESTIMATED SCHEDULE: 1-3 years

STAKEHOLDERS: PennDOT 2-0 and 9-0; Altoona MPO; Southern Alleghenies RPO

Capital: \$352,000

ESTIMATED COSTS:

Annual O&M: \$15,500

Life Cycle: 10-15 years

PROJECT Type: Deployment **LEVEL OF EFFORT:** Simple

TECHNOLOGY COMPONENTS (if applicable): DMS System

Prerequisites and Dependencies: N/A

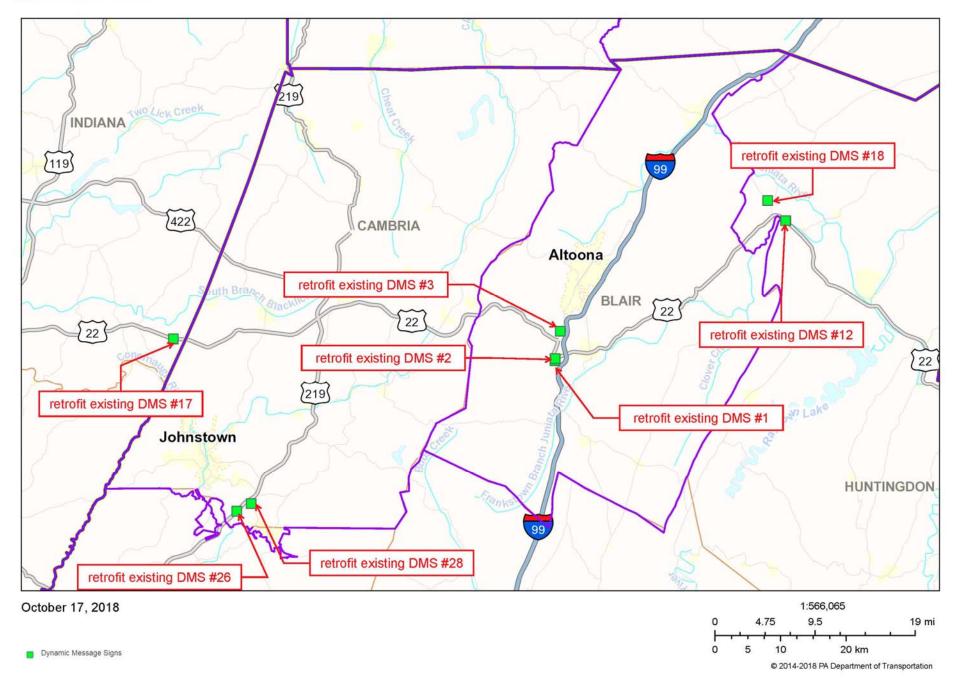
PERFORMANCE MEASURES: Reduce Required Maintenance Hours

BENEFITS: Vital to ensure that existing devices remain operable at these key locations for providing traveler information.





ST-21: Existing DMS Retrofit - District 9-0



ST-22: Existing DMS Retrofit – McKean County

PROJECT DESCRIPTION AND SCOPE: Retrofit of 2 existing DMS signs in McKean County to include full-color display. Locations are on US 219 near Bradford (Device # 22 and 23).

STAKEHOLDERS: PennDOT 2-0; North Central RPO

ESTIMATED SCHEDULE: 1-3 years **ESTIMATED COSTS:**

Capital: \$105,000 Annual O&M: \$3,800

Life Cycle: 10-15 years

PROJECT TYPE: Deployment **LEVEL OF EFFORT:** Simple

TECHNOLOGY COMPONENTS (if applicable): DMS System

PREREQUISITES AND DEPENDENCIES: N/A

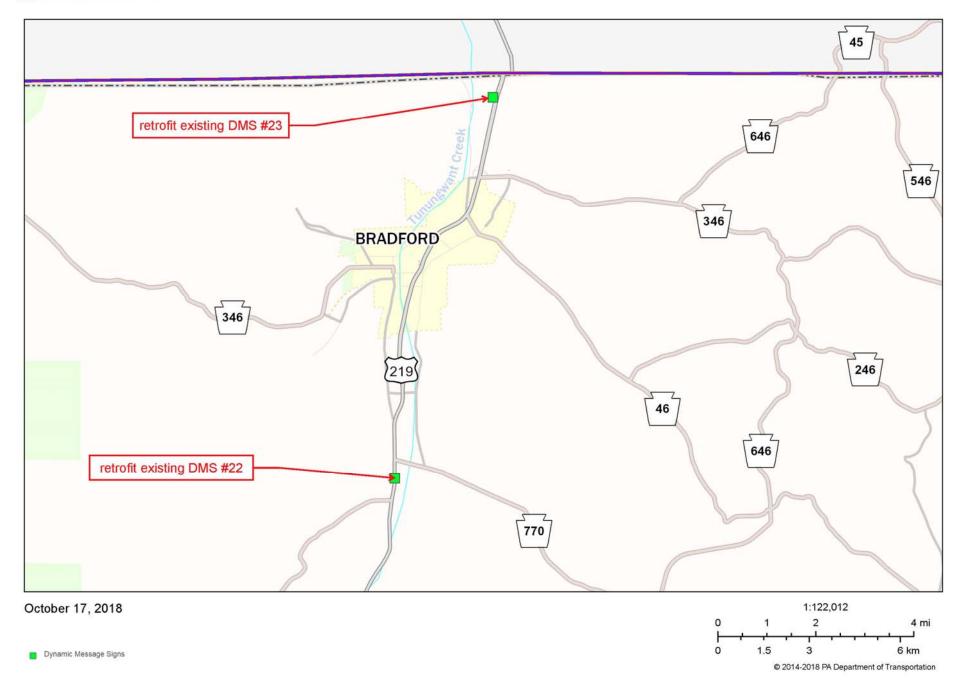
PERFORMANCE MEASURES: Reduce Required Maintenance Hours

BENEFITS: Vital to ensure that existing devices remain operable at these key locations for providing traveler information.





ST-22: Existing DMS Retrofit - North Central



ST-23: US 22/322 RWIS

PROJECT DESCRIPTION AND SCOPE: Install 1 Road Weather Information System (RWIS) on US 22/322, near Thompsontown.

STAKEHOLDERS: PennDOT 2-0; SEDA-COG MPO

ESTIMATED SCHEDULE: 1-3 years **ESTIMATED COSTS:**

Capital: \$135,000 Annual O&M: \$950

Life Cycle: 10-15 years

PROJECT TYPE: Deployment LEVEL OF EFFORT: Simple

TECHNOLOGY COMPONENTS (if applicable): RWIS System

PREREQUISITES AND DEPENDENCIES: N/A

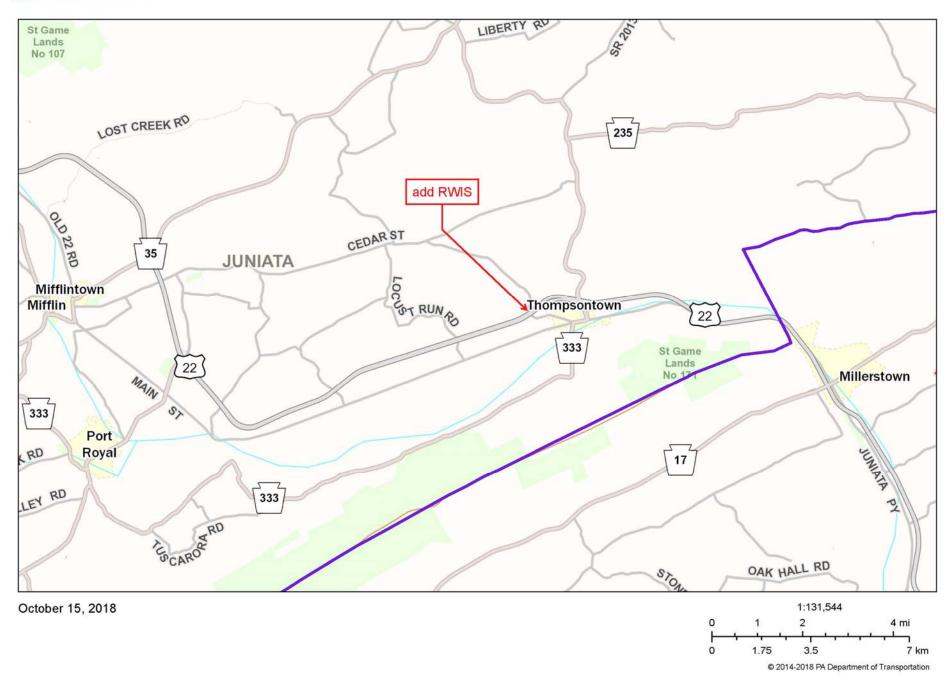
PERFORMANCE MEASURES: Reduced Winter Weather Crashes; Improved Incident Response Time; Improved Travel Time Ratio

BENEFITS: Improve monitoring of weather and roadway conditions, particularly during winter weather. Improve plowing and winter maintenance response.





ST-23: US 22/322 RWIS



ST-24: PA-350 RWIS

PROJECT DESCRIPTION AND SCOPE: Install 1 Road Weather Information System (RWIS) on PA-350, west of Bald Eagle.

STAKEHOLDERS: PennDOT 2-0; Centre County MPO

ESTIMATED SCHEDULE: 1-3 years **ESTIMATED COSTS:**

Capital: \$135,000 Annual O&M: \$950

Life Cycle: 10-15 years

PROJECT TYPE: Deployment **LEVEL OF EFFORT:** Simple

TECHNOLOGY COMPONENTS (if applicable): RWIS System

PREREQUISITES AND DEPENDENCIES: N/A

PERFORMANCE MEASURES: Reduced Winter Weather Crashes; Improved Incident Response Time; Improved Travel Time Ratio

BENEFITS: Improve monitoring of weather and roadway conditions, particularly during winter weather. Improve plowing and winter maintenance response.





ST-24: PA-350 RWIS

This figure has been redacted pursuant to 75 Pa. C.S. §3754 and 23 U.S.C. §409

ST-25: Special Event Use of Portable DMS

PROJECT DESCRIPTION AND SCOPE: Utilize portable DMS signs for special events throughout the Central RTMC Region. Portable DMS should include cell modems and have capability to be operated remotely by RTMC. Locations include: Penn State University events, Benezette Elk Viewing on PA-555, Bloomsburg Fairgrounds Events, and Altoona Curve games (and other events) at Peoples Natural Gas Field.

STAKEHOLDERS: PennDOT 2-0, 3-0, and 9-0; Centre County MPO; North Central RPO; SEDA-COG MPO; Altoona MPO

ESTIMATED SCHEDULE: 1-3 years

ESTIMATED COSTS:

Capital: \$250,000 Annual O&M: \$2,000

Life Cycle: 10-15 years

PROJECT Type: Planning & Deployment

LEVEL OF EFFORT: Simple

TECHNOLOGY COMPONENTS (if applicable): DMS System

PREREQUISITES AND DEPENDENCIES: Obtain through construction projects with FHWA concurrence.

PERFORMANCE MEASURES: Improved Travel Time Ratio

BENEFITS: Increased flexibility in providing traveler information based on recurring or non-recurring planned special events.



Appendix D. Long-Term Projects



LT-01: I-80 ICM (Exit 232 to 241)

PROJECT DESCRIPTION AND SCOPE: Integrated Corridor Management along I-80 between Exits 232 and 241 and along the parallel corridor of US 11 through Bloomsburg. This project would include full replacements of signal equipment at approximately 12 intersections, including upgraded signal controllers to allow for command/control functionality. It also includes installation of 1 full-color standard DMS, 1 full-color Type A DMS, and 2 HD CCTV.

STAKEHOLDERS: PennDOT 2-0 and 3-0; SEDA-COG MPO

ESTIMATED SCHEDULE: 4+ years **ESTIMATED COSTS:**

Capital: \$4,402,000 Annual O&M: \$10,500

Life Cycle: 10-15 years

PROJECT TYPE: Deployment LEVEL OF EFFORT: Moderate

TECHNOLOGY COMPONENTS (if applicable): CCTV System; DMS System; Traffic Signal Systems;

Telecommunications

Prerequisites and Dependencies: N/A

PERFORMANCE MEASURES: Improved Travel Time Ratio; Improved Incident Response Time

BENEFITS: Improving incident management and operations on parallel corridors, optimizing the available capacity adjacent to I-80.





LT-02: I-80/I-99 Fiber Backbone

PROJECT DESCRIPTION AND SCOPE: Expansion of fiber optic backbone network to fill in existing network gaps along I-80 and I-99 and to expand the network west on I-80 to DuBois, east on I-80 and I-180 to Montoursville, and south on I-99 to the Pennsylvania Turnpike. This includes filling the following gaps:

- I-99, Exit 71 to I-80
- I-80, Existing Fiber (MM 159.1) to Exit 161
- I-80, Existing Fiber (MM 153.9) to District 2-0 Office
- I-80, Exit 97 to District 2-0 Office
- I-80, Exit 161 to District 3-0 border
- I-80, District 3-0 border to I-180, Exit 21
- I-99, Existing Fiber to Pennsylvania Turnpike

STAKEHOLDERS: PennDOT 2-0, 3-0, and 9-0; Centre County MPO; North Central RPO; SEDA-COG MPO; Altoona MPO; Southern Alleghenies RPO

PROJECT TYPE: Deployment	LEVEL OF EFFORT: Complex
Life Cycle: 25 years	
	Annual O&M: \$70,000
	Capital: \$41,600,000
ESTIMATED SCHEDULE: 4+ years	ESTIMATED COSTS:
	l l

TECHNOLOGY COMPONENTS (if applicable): Communications Infrastructure

PREREQUISITES AND DEPENDENCIES: The I-99 segments of this project can be completed in conjunction with ST-16: I-99 CCTV Gaps.

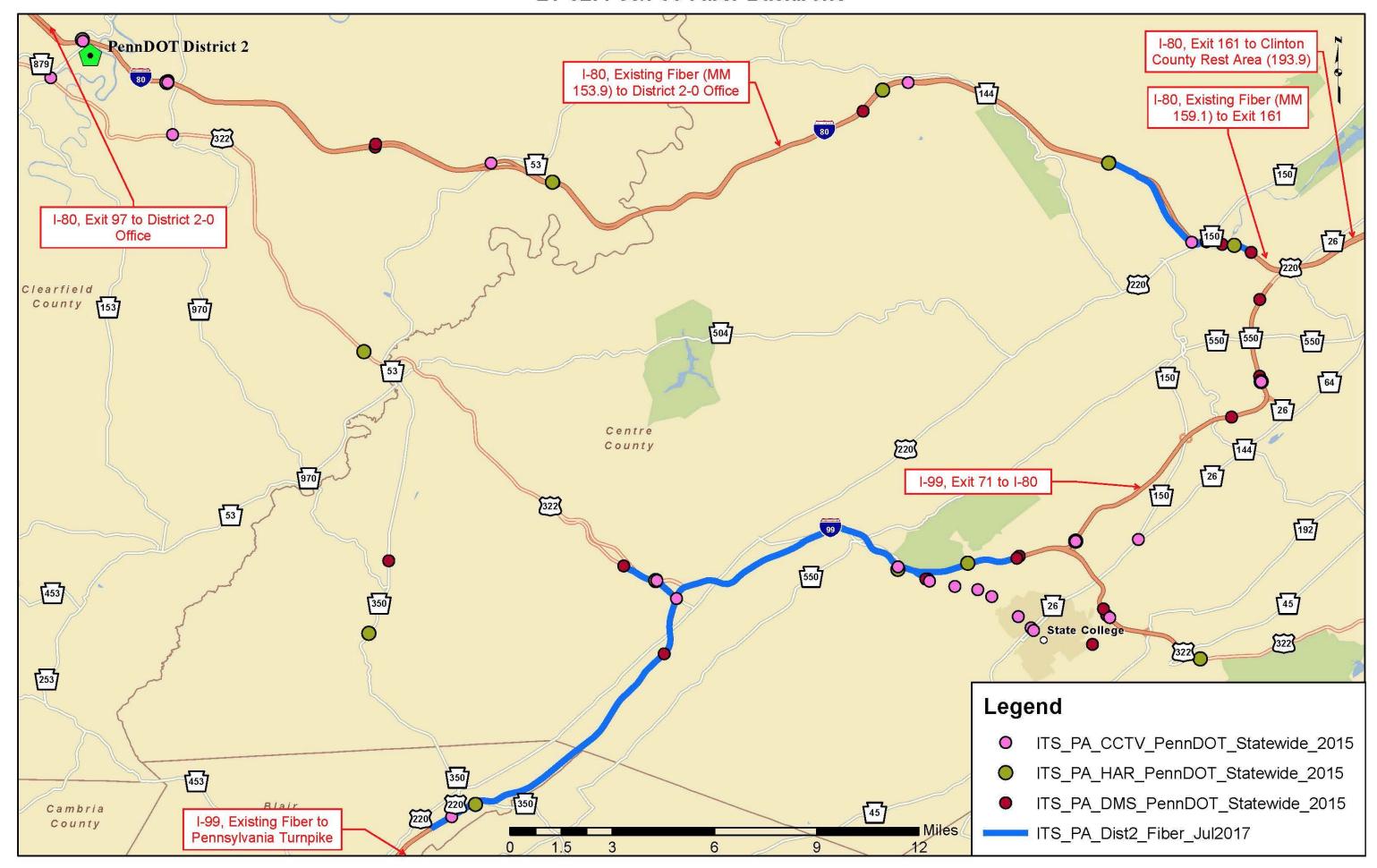
PERFORMANCE MEASURES: Number of Miles of Installed Fiber Optic Cable

BENEFITS: A fiber optic backbone along the region's interstates would increase connectivity and greatly increase the ability of the Department to expand their deployment of ITS and other technology.

OTHER CONSIDERATIONS AND ISSUES: This project should be coordinated with PennDOT's statewide fiber deployment and, if possible, with the Pennsylvania Turnpike Commission's fiber deployment as well. Once the backbone is complete, further fiber deployments should be considered along the region's key arterials.



LT-02: I-80/I-99 Fiber Backbone



LT-03: I-80 ICM (Exit 97 to 101)

PROJECT DESCRIPTION AND SCOPE: Integrated Corridor Management along I-80 between Exits 97 and 101 and along the parallel corridors of US 219 and PA-255 through DuBois. This project would include upgrading signal controllers at approximately 11 intersections in order to allow for command/control functionality. It also includes installation of 1 full-color Type A DMS sign and 2 HD CCTV cameras.

STAKEHOLDERS: PennDOT 2-0; North Central RPO

ESTIMATED SCHEDULE: 4+ years **ESTIMATED COSTS:**

Capital: \$604,000 Annual O&M: \$6,500

Life Cycle: 10-15 years

PROJECT TYPE: Deployment LEVEL OF EFFORT: Moderate

TECHNOLOGY COMPONENTS (if applicable): DMS System; CCTV System; Traffic Signal Systems;

Telecommunications

PREREQUISITES AND DEPENDENCIES: N/A

PERFORMANCE MEASURES: Improved Travel Time Ratio; Improved Incident Response Time

BENEFITS: Improving incident management and operations on parallel corridors, optimizing the available capacity adjacent to I-80.





LT-04: I-180 Interchange Improvements

PROJECT DESCRIPTION AND SCOPE: Install queue warning system on westbound I-180 approaching the Market Street off-ramp. Existing upstream DMS (ID: D3-180W-US15) can be used for queue notification. Add queue preemption to I-180 westbound off-ramp leg of the single-point urban interchange traffic signal and to the westbound off-ramp to Maynard Street. Timing improvements should also be included to improve excessive queue for northbound left turn from Market Street to I-180 westbound on-ramp.

STAKEHOLDERS: PennDOT 3-0; Williamsport MPO

ESTIMATED SCHEDULE: 4+ years **ESTIMATED COSTS:**

Capital: \$76,000 Annual O&M: \$900

Life Cycle: 10-15 years

PROJECT TYPE: Deployment LEVEL OF EFFORT: Moderate

TECHNOLOGY COMPONENTS (if applicable): DMS System; Traffic Signal Systems;

Telecommunications; Queue Warning System

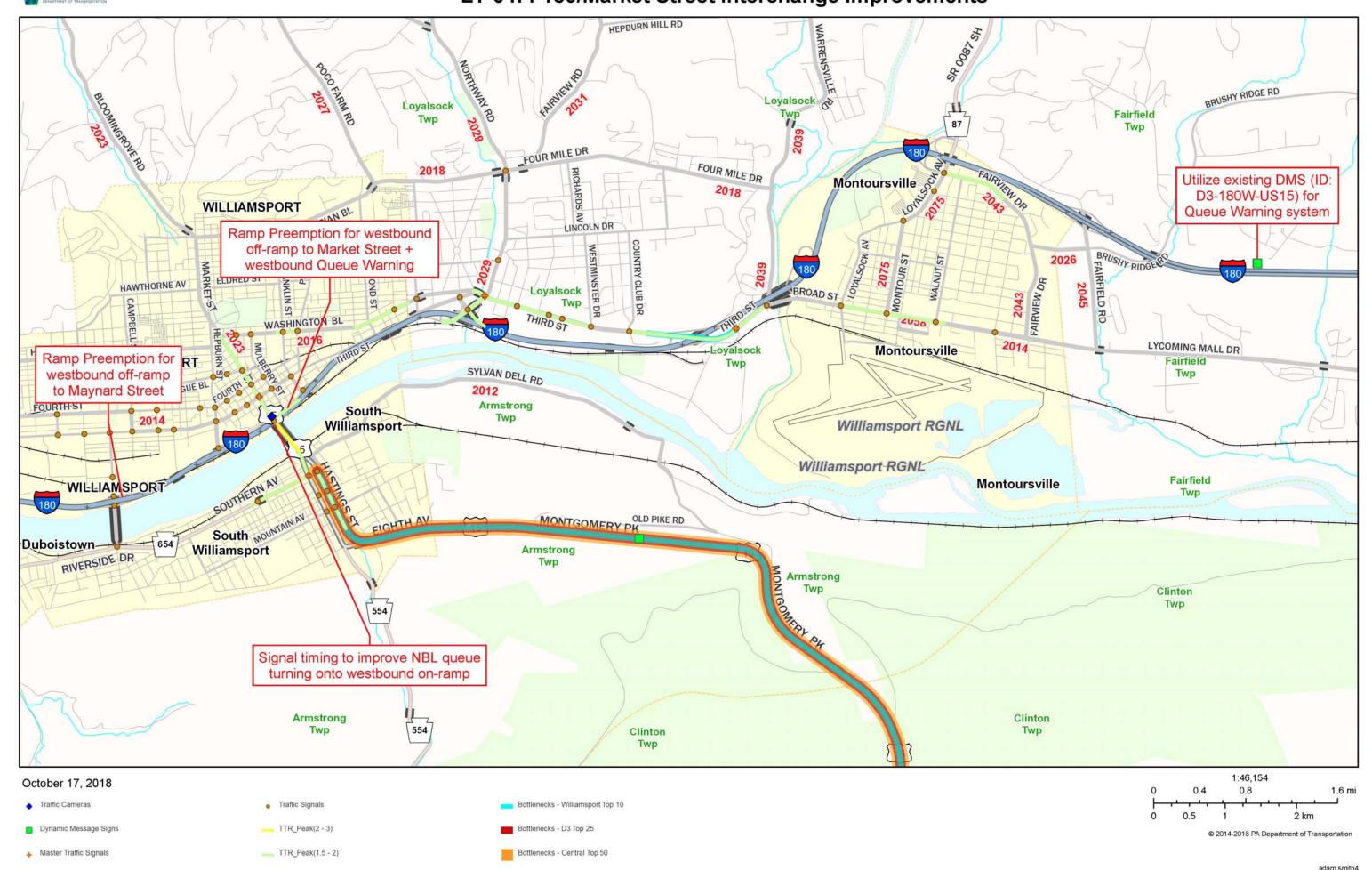
Prerequisites and Dependencies: N/A

PERFORMANCE MEASURES: Improved Travel Time Ratio; Reduced Rear End Crashes

BENEFITS: Improve safety on I-180 and westbound off-ramps to Market Street and Maynard Street, as well as reducing congestion at the I-180 Ramps/Market Street traffic signal.



LT-04: I-180/Market Street Interchange Improvements



LT-05: I-99/US 322 ICM (Atherton Street)

PROJECT DESCRIPTION AND SCOPE: Upgrade signal controllers at 29 intersections in order to allow for command/control functionality and performance measures. Install 1 full-color standard DMS, 1 full-color Type A DMS, and 2 HD CCTV cameras to aid in Integrated Corridor Management between I-99, US 322, and Atherton Street.

STAKEHOLDERS: PennDOT 2-0; Centre County MPO

ESTIMATED SCHEDULE: 4+ years **ESTIMATED COSTS:**

Capital: \$1,536,000 Annual O&M: \$15,000

Life Cycle: 10-15 years

PROJECT TYPE: Deployment LEVEL OF EFFORT: Complex

TECHNOLOGY COMPONENTS (if applicable): Traffic Signal Systems; DMS System; CCTV System

PREREQUISITES AND DEPENDENCIES: Location of Type A DMS on westbound US 322 should be coordinate with ongoing Potters Mill Gap construction project.

PERFORMANCE MEASURES: Improved Travel Time Ratio; Reduced Bottleneck Delay Surrogate; Reduced Rear End Crash Rate

BENEFITS: Improving incident management and operations on parallel corridors, optimizing the available capacity between I-99, US 322, and US 322-Business (Atherton Street/Boal Avenue).

OTHER CONSIDERATIONS AND ISSUES: The traffic signals west of College Avenue are equipped with Transit Signal Priority technology for CATA buses which must be maintained.





LT-06: I-80 ICM (Exit 111 to 123)

PROJECT DESCRIPTION AND SCOPE: Integrated Corridor Management along I-80 between Exits 111 and 123 and along the parallel corridor of US 322 as well as connecting routes PA-153, PA 879, and PA-970 near Clearfield. This project would include upgrading signal controllers at approximately 6 intersections in order to allow for command/control functionality. It also includes installation of 2 full-color Type A DMS signs.

STAKEHOLDERS: PennDOT 2-0; North Central RPO

ESTIMATED SCHEDULE: 4+ years **ESTIMATED COSTS:**

Capital: \$550,000 Annual O&M: \$4,500

Life Cycle: 10-15 years

PROJECT TYPE: Deployment LEVEL OF EFFORT: Moderate

TECHNOLOGY COMPONENTS (if applicable): DMS System; Traffic Signal Systems;

Telecommunications

Prerequisites and Dependencies: N/A

PERFORMANCE MEASURES: Improved Travel Time Ratio; Improved Incident Response Time

BENEFITS: Improving incident management and operations on parallel corridors, optimizing the available capacity adjacent to I-80.





LT-07: I-80 ICM (Exit 173 to 185)

PROJECT DESCRIPTION AND SCOPE: Integrated Corridor Management along I-80 between Exits 173 and 185 and along the parallel corridors of PA-64 and PA-477. This project would include upgrading signal controllers at approximately 5 intersections in order to allow for command/control functionality. It also includes installation of 1 full-color standard DMS sign, 3 full-color Type A DMS signs, and 1 HD CCTV camera.

STAKEHOLDERS: PennDOT 2-0; SEDA-COG MPO

ESTIMATED SCHEDULE: 4+ years **ESTIMATED COSTS:**

Capital: \$1,169,000 Annual O&M: \$11,000

Life Cycle: 10-15 years

PROJECT TYPE: Deployment **LEVEL OF EFFORT:** Moderate

TECHNOLOGY COMPONENTS (if applicable): CCTV System; DMS System; Traffic Signal Systems;

Telecommunications

PREREQUISITES AND DEPENDENCIES: N/A

PERFORMANCE MEASURES: Improved Travel Time Ratio; Improved Incident Response Time

BENEFITS: Improving incident management and operations on parallel corridors, optimizing the available capacity adjacent to I-80.

OTHER CONSIDERATIONS AND ISSUES: Proposed CCTV camera at Exit 185 is also included in Project ST-05, I-80 CCTV Gaps





LT-08: PA-56 Traffic Signal Improvements

PROJECT DESCRIPTION AND SCOPE: Upgrade signal controllers at 11 intersections in order to allow for command/control functionality and performance measures. Upgrade detection and improve coordination along the PA-56 (Scalp Avenue) corridor between Scalp Level and Geistown.

STAKEHOLDERS: PennDOT 2-0 and 9-0; Johnstown MPO

ESTIMATED SCHEDULE: 4+ years **ESTIMATED COSTS:**

Capital: \$755,000 Annual O&M: \$5,700

Life Cycle: 10-15 years

PROJECT TYPE: Deployment LEVEL OF EFFORT: Moderate

TECHNOLOGY COMPONENTS (if applicable): Traffic Signal Systems

PREREQUISITES AND DEPENDENCIES: N/A

PERFORMANCE MEASURES: Improved Travel Time Ratio

BENEFITS: Improved traffic flow and reduced congestion along an important signalized corridor within the region.





LT-08: PA-56 Traffic Signal Improvements

This figure has been redacted pursuant to 75 Pa. C.S. §3754 and 23 U.S.C. §409

LT-09: US 220-Business Traffic Signal Improvements

PROJECT DESCRIPTION AND SCOPE: Upgrade signal controllers on US 220-Business/Plank Road from Pinecroft (I-99, Exit 39) to US 22 near Hollidaysburg. This includes approximately 38 intersections and will allow for command/control functionality and performance measures. Detection should also be upgraded to radar at these intersections. Install 1 full-color DMS and 2 HD CCTV cameras to aid in Integrated Corridor Management between I-99 and US 220-Business.

STAKEHOLDERS: PennDOT 2-0 and 9-0; Altoona MPO

ESTIMATED SCHEDULE: 4+ years **ESTIMATED COSTS:**

Capital: \$3,100,000 Annual O&M: \$16,000

Life Cycle: 10-15 years

PROJECT TYPE: Deployment LEVEL OF EFFORT: Moderate


TECHNOLOGY COMPONENTS (if applicable): Traffic Signal Systems; DMS System; CCTV System

PREREQUISITES AND DEPENDENCIES: N/A

PERFORMANCE MEASURES: Improved Travel Time Ratio; Improved Incident Response Time

BENEFITS: Improving incident management and operations on parallel corridors, optimizing the available capacity between I-99 and US 220-Business through the City of Altoona.





LT-10: Central Region Dynamic Curve Warning

PROJECT DESCRIPTION AND SCOPE: Install Dynamic Curve Warning systems at the following noted curved road problem areas:

- I-80, near MM 180
- US 322, near Laurel Creek Reservoir
- I-99, near Exit 81
- US 22, near Williamsburg
- US 219, near Summerhill
- US 30, near McConnellsburg

System will consist of side-mounted radar speed detection and a full-color DMS (or full-color Type A DMS) for notification.

STAKEHOLDERS: PennDOT 2-0, 3-0, and 9-0; Centre County; SEDA-COG MPO; Altoona MPO; Johnstown MPO; Southern Alleghenies RPO

ESTIMATED SCHEDULE: 4+ years

Capital: \$1,775,000

Annual O&M: \$17,000

Life Cycle: 10-15 years

PROJECT TYPE: Deployment LEVEL OF EFFORT: Moderate

TECHNOLOGY COMPONENTS (if applicable): DMS System; Telecommunications

Prerequisites and Dependencies: N/A

PERFORMANCE MEASURES: Reduced Curved Road Crashes

BENEFITS: Regional deployment of curve warning systems to reduce crashes at some of the most dangerous curves on the region's highways.

OTHER CONSIDERATIONS AND ISSUES: ST-12: US 322 Slow Vehicle Warning includes improvements within the same project area as the "US 322, near Laurel Creek Reservoir" site listed here. This Curve Warning deployment could be also be integrated into that project and removed from this regional project.



LT-10: Central Region Dynamic Curve Warning

This figure has been redacted pursuant to 75 Pa. C.S. §3754 and 23 U.S.C. §409

LT-11: PA-54 Traffic Signal Improvements

PROJECT DESCRIPTION AND SCOPE: This signal improvement project includes 8 signalized intersections along US 11 and PA-54 in Danville. This will include full replacements of signal equipment at each intersection, including upgraded signal controllers to allow for command/control functionality. This project also includes 2 HD CCTV cameras, 1 full-color standard DMS, and 1 full-color Type A DMS.

STAKEHOLDERS: PennDOT 2-0 and 3-0; SEDA-COG MPO

ESTIMATED SCHEDULE: 4+ years **ESTIMATED COSTS:**

Capital: \$2,795,000 Annual O&M: \$7,000

Life Cycle: 10-15 years

PROJECT TYPE: Deployment LEVEL OF EFFORT: Moderate

TECHNOLOGY COMPONENTS (if applicable): Traffic Signal Systems; DMS System; CCTV System

PREREQUISITES AND DEPENDENCIES: N/A

PERFORMANCE MEASURES: Improved Travel Time Ratio; Reduced Bottleneck Delay Surrogate; Improved Incident Response Time

BENEFITS: Improved traffic flow and reduced congestion along an important arterial running through Danville.





LT-12: Central Region DMS Gaps

PROJECT DESCRIPTION AND SCOPE: Install 11 full-color standard DMS signs and 1 full-color Type A DMS throughout Central Region. DMS signs would be placed at the following locations:

- PA-64, near I-80 (Type A DMS location)
- I-80, westbound prior to I-180
- I-99, northbound between Exits 31 and 32
- I-99 Exit 22, northbound
- I-99 Exit 22, southbound
- I-99 Exit 52, northbound

- I-99 Exit 52, southbound
- I-99 Exit 62, southbound
- I-99 Exit 68, northbound
- I-99 Exit 76, northbound
- I-99 Exit 78, southbound
- I-70, Maryland State Line

STAKEHOLDERS: PennDOT 2-0, 3-0, and 9-0; Centre County MPO; SEDA-COG MPO; Altoona MPO; Southern Alleghenies RPO

ESTIMATED SCHEDULE: 4+ years **ESTIMATED COSTS:**

Capital: \$3,774,000 Annual O&M: \$45,000

Life Cycle: 10-15 years

PROJECT TYPE: Deployment LEVEL OF EFFORT: Moderate

TECHNOLOGY COMPONENTS (if applicable): DMS System; Telecommunications

PREREQUISITES AND DEPENDENCIES: N/A

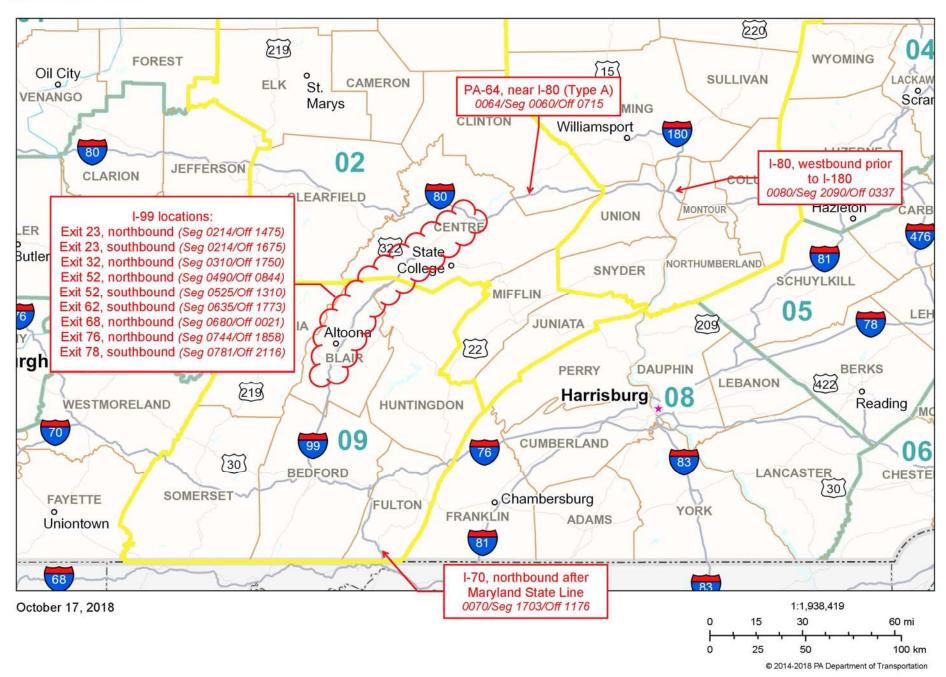
PERFORMANCE MEASURES: Improved Traveler Time Ratio

BENEFITS: Fill important gaps in traveler information availability along key interstates and arterials throughout the region.





LT-12: Central Region DMS Gaps



LT-13: PA-36 Traffic Signal Improvements

PROJECT DESCRIPTION AND SCOPE: Upgrade signalized intersections along the PA-164 and PA-36 corridor in Roaring Spring. Improvements include upgrading to radar detection at 4 intersections. The project will also include LED "Red Signal Ahead" signs for northbound PA-36 and westbound PA-164 prior to Roaring Spring.

STAKEHOLDERS: PennDOT 2-0 and 9-0; Altoona MPO

ESTIMATED SCHEDULE: 4+ years **ESTIMATED COSTS:**

Capital: \$185,000 Annual O&M: \$1,100

Life Cycle: 10-15 years

PROJECT TYPE: Deployment LEVEL OF EFFORT: Moderate

TECHNOLOGY COMPONENTS (if applicable): Traffic Signal Systems

PREREQUISITES AND DEPENDENCIES: N/A

PERFORMANCE MEASURES: Improved Travel Time Ratio; Reduced Rear End Crashes

BENEFITS: Improved traffic flow and reduced congestion along an important signalized corridor within the region. Improved safety on approaches to this signalized corridor.



LT-13: PA-36 Traffic Signal Improvements

This figure has been redacted pursuant to 75 Pa. C.S. §3754 and 23 U.S.C. §409

LT-14: US 6 Corridor ITS

PROJECT DESCRIPTION AND SCOPE: Install 12 full-color DMS signs and 3 HD CCTV cameras at the junctions of US 6 with US 220, US 15, and PA-14. Each location will have 1 full-color Type A DMS sign on each approach and 1 HD CCTV camera to view the intersection/interchange.

STAKEHOLDERS: PennDOT 2-0 and 3-0; Northern Tier RPO

ESTIMATED SCHEDULE: 4+ years **ESTIMATED COSTS:**

Capital: \$2,581,000 Annual O&M: \$24,000

Life Cycle: 10-15 years

PROJECT TYPE: Deployment LEVEL OF EFFORT: Moderate

TECHNOLOGY COMPONENTS (if applicable): CCTV System; DMS System; Telecommunications

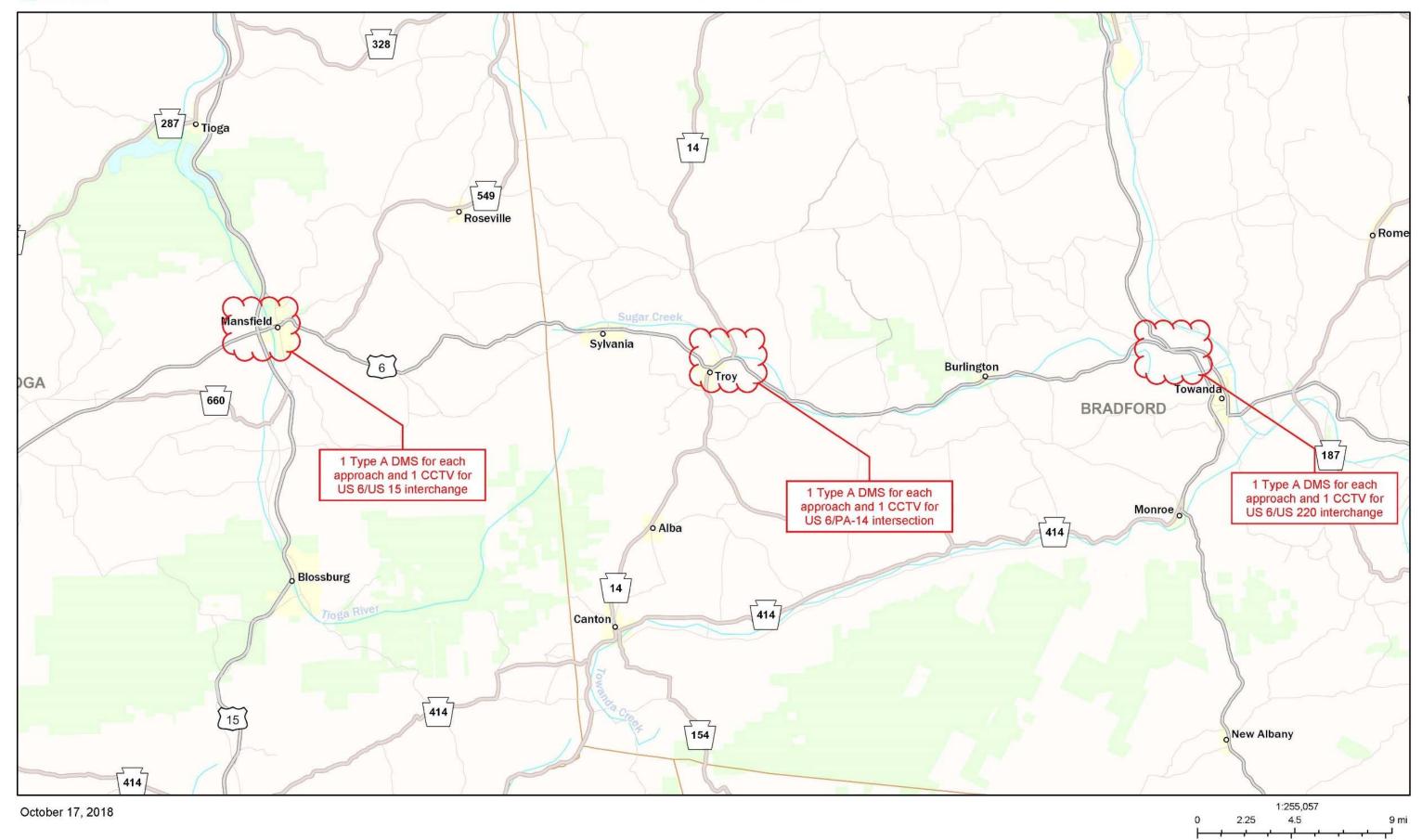
PREREQUISITES AND DEPENDENCIES: N/A

PERFORMANCE MEASURES: Improved Incident Response Time; Improved Travel Time Ratio

BENEFITS: Fill in gaps in camera coverage and traveler information along US 6 to improve incident response and congestion monitoring from the RTMC for this main east-west route across the northern portion of the region.



LT-14: US 6 Corridor ITS



© 2014-2018 PA Department of Transportation

14 km

3.5

LT-15: PA-150 Traffic Signal Improvements

PROJECT DESCRIPTION AND SCOPE: Upgrade signal controllers at 5 signalized intersections along PA-150 near Mill Hall in order to allow for command/control functionality and performance measures. These signals are part of the Bald Eagle-Hogan system.

STAKEHOLDERS: PennDOT 2-0; SEDA-COG MPO

ESTIMATED SCHEDULE: 4+ years **ESTIMATED COSTS:**

Capital: \$175,000 Annual O&M: \$1,500

Life Cycle: 10-15 years

PROJECT TYPE: Deployment LEVEL OF EFFORT: Moderate

TECHNOLOGY COMPONENTS (if applicable): Traffic Signal Systems

PREREQUISITES AND DEPENDENCIES: N/A

PERFORMANCE MEASURES: Improved Travel Time Ratio

BENEFITS: Improved traffic flow and reduced congestion along an important signalized corridor within the region.





LT-15: PA-150 Traffic Signal Improvements

This figure has been redacted pursuant to 75 Pa. C.S. §3754 and 23 U.S.C. §409

LT-16: Sayre Traffic Signal Improvements

PROJECT DESCRIPTION AND SCOPE: Upgrade controllers at 5 signalized intersections along US 220 and Elmira Street near Sayre. Retime and improve coordination along the corridor.

STAKEHOLDERS: PennDOT 2-0 and 3-0; Northern Tier RPO

ESTIMATED SCHEDULE: 4+ years **ESTIMATED COSTS:**

Capital: \$210,000 Annual O&M: \$1,300

Life Cycle: 10-15 years

PROJECT TYPE: Deployment LEVEL OF EFFORT: Moderate

TECHNOLOGY COMPONENTS (if applicable): Traffic Signal Systems

PREREQUISITES AND DEPENDENCIES: N/A

PERFORMANCE MEASURES: Improved Travel Time Ratio

BENEFITS: Improved traffic flow and reduced congestion along an important signalized corridor within the region.





LT-17: PA-144 Truck Enforcement

PROJECT DESCRIPTION AND SCOPE: Install automated truck enforcement system on PA-144 near Centre Hall. Include Weigh-in-Motion detection to determine oversized vehicles. Consider addition of speed detection as well. Include portable CCTV to monitor as necessary.

STAKEHOLDERS: PennDOT 2-0; Centre County MPO; Pennsylvania State Police (PSP)

ESTIMATED SCHEDULE: 4+ years

ESTIMATED COSTS: Capital: \$730,000 Annual O&M: \$6,000

Life Cycle: 10-15 years

PROJECT TYPE: Deployment LEVEL OF EFFORT: Moderate

TECHNOLOGY COMPONENTS (if applicable): Automated Enforcement System;

PREREQUISITES AND DEPENDENCIES: This project will require legislative changes to allow for automated enforcement based on vehicle classification.

PERFORMANCE MEASURES: Reduction in Heavy Vehicle Usage

BENEFITS: Improved enforcement of truck ban on this state highway and improved on the route.

OTHER CONSIDERATIONS AND ISSUES: Coordinate with PSP Weigh Team. Project will require increased enforcement effort from PSP.





LT-17: PA-144 Truck Enforcement

This figure has been redacted pursuant to 75 Pa. C.S. §3754 and 23 U.S.C. §409

Appendix E. 2021 Interim Update

Introduction

Background

The Regional Operations Plan (ROP) completed for the Central Regional Traffic Management Center (RTMC) Region in 2018 was the first in a statewide initiative to increase implementation of Transportation Systems Management and Operations (TSMO) projects. This ROP, and subsequent plans developed for the Western and Eastern RTMC Regions, were compiled based on guidance from PennDOT Publication 851 (TSMO Guidebook, Part I: Planning).

This addendum provides an interim update to the 2018 Central RTMC ROP, including the status of existing projects, a discussion of emerging trends related to traffic operations, and identification of new ROP projects which have been proposed during the update process.

Update Process

This interim update was completed through an expedited schedule of approximately two months. A kickoff meeting was held on May 14, 2021, followed by individual stakeholder outreach meetings with each of the region's eight MPO/RPO planning partners. A separate meeting was also held with the District 2-0 County Maintenance Managers to gather additional feedback. The stakeholder outreach meetings were used to confirm existing project status and gain insight into new traffic operations needs in each respective area. This information was evaluated with the project steering committee – including PennDOT Bureau of Maintenance and Operations (BOMO) and PennDOT Districts 2-0, 3-0, and 9-0 – and a list of new ROP projects was confirmed. A final meeting of stakeholders was held on June 22, 2021.

This process does not supplant the extensive stakeholder outreach and data analysis completing during the 2018 ROP development. New projects identified within this update process should be considered alongside, and not in place of, previously confirmed projects when funding opportunities arise.

Status of Existing ROP Projects

In the initial 2018 Central RTMC ROP, 42 projects were identified, ranging from intelligent transportation systems (ITS) and traffic signal improvements to incident management and preventive safety technologies. Integrated Corridor Management (ICM) was also a key component of the ROP. These projects take a holistic approach, maximizing existing capacity of parallel routes and emphasizing multimodal approaches to congestion management. A table is attached which shows the status of each of these previously documented projects. Status updates fall into the following categories shown in **Table 1**.



TABLE 1: PROJECT STATUS DEFINITIONS

Project Status	Definition
Documented	Project has been included in the ROP.
Programmed	Project has been included in a planning document, such as a Transportation Improvement Program (TIP), Twelve Year Program (TYP), or Long-Range Transportation Plan (LRTP) and/or another a funding source has been secured. Specific funding sources are noted were applicable.
Partial Progress	Progress has been made on some component of the project. The "Notes" column provides more detail. For example, a project that might have included both traffic signal improvements and ITS devices could have seen the signal work progressed but not the ITS devices, or vice versa.
In Design	Project is currently in design.
In Construction	Project is currently in construction.
Complete	Project has been completed.

A number of ROP projects have progressed in the region, including a few which have been completed. Completed projects include traffic signal improvements along PA-56, near US 219 in Cambria County and retrofit of existing Dynamic Message Signs (DMS) in McKean County. A number of projects have seen partial progress of varying degrees. This includes partial completion of the scope of some traffic signal improvement projects as well as completion of some ITS installations that cover wider geographic areas.

Two major projects are currently under design: I-80 ICM (Exit 97 to 101) in DuBois and the Atherton Street (SR 3014) traffic signal improvement components of I-99/US 322 ICM in the State College area.

Emerging Trends

The stakeholder engagement process was also used to discuss noteworthy regional, industry, and technology-related trends in the region which could impact transportation operations. This discussion included discussion of some general trends, including:

- Funding challenges Transportation agencies throughout the country are grappling with growing gaps in transportation funding, brought on by reduced gas tax funds, as well as other factors. PennDOT is currently conducting the PennDOT Pathways Planning and Environmental Linkages (PEL) Study which is evaluating the near-term and long-term revenue options and strategies to mitigate this issue and ensure the Commonwealth's highways and bridges are maintained in a state of good repair. One outcome of this process could include an increased focus on TSMO projects prioritizing more efficient usage of existing capacity could decrease funding needs and ensure available funds are spent on projects that maximize potential benefits to safety and mobility.
- <u>Future of work</u> As the region shifts into a post-pandemic "new normal," some degree of long-term reduction in peak hour travel is anticipated. Given that capacity-adding projects are generally warranted through analysis of future peak periods, these changes should also result in an increased focus on TSMO solutions which produce improvements within the existing transportation network.



Regional Operations Plan (ROP) Central RTMC Region

The discussions also included specific planned developments and other location-specific trends, as discussed below.

Centre County MPO

In the State College area, a large amount of development has occurred over the last few years and is anticipated to continue. Substantial mixed-use development has occurred along College Avenue and Beaver Avenue in downtown State College near Penn State's University Park campus, including sizable student housing combined with ground floor retail. Student housing is also anticipated to spread east along College Avenue towards the US 322 interchange. Further east on this corridor, development is also occurring around the Nittany Mall site, with the possibility of a future casino.

This increasing density places an increased importance on prioritizing projects to improve mode share – reducing personal vehicle usage and increasing mobility opportunities for transit users, cyclists, and pedestrians. Centre Area Transportation Authority (CATA) is about to begin a System Reimagine Study and Transportation Development Plan. This will include a ground up evaluation of bus stop spacing and amenities, bus routes, access to transit, and connections to micromobility, microtransit, intercity buses and other services and modes. The study will also consider possibilities for Bus Rapid Transit, particularly along SR 3014 (Atherton St) and SR 0026 (College Ave/Beaver Ave) in State College and adjacent municipalities. Initiatives and projects stemming from this process should be strongly considered for future ROP updates.

Also in the State College area, the Borough of State College is partnering with Penn State University to pursue a significant bike share deployment with a major micromobility provider. The system is anticipated to have approximately 300 e-assist bicycles. The system would be dockless but will have established parking and deployment hubs arranged throughout the service area.

This system would fill the void of the previous system operated by Zagster, a company which ceased operations in 2020. Bike share, coupled with continued investments in both trails and on-street bike infrastructure, could greatly increase biking as a viable means of transportation for more residents and visitors and lead to positive impacts on congestion issues. Investments in bike share development and expansion, as well as introduction of e-assist bicycles to bike share fleets, have been included in other ROPs throughout the state. Future ROP updates should evaluate this anticipated bike share system and consider any additional needs which should be documented as ROP projects.

Elsewhere in Centre County, considerable development activity has occurred in Benner and Spring Townships along the PA-150 corridor between I-99 and Bellefonte. Multiple traffic impact studies have been completed for commercial and residential developments in the corridor.

North Central RPO

In Sandy Township (Clearfield County), development is progressing in the area between I-80, PA-255 and Industrial Drive. Long-term plans would likely extend Industrial Drive east to connect with PA-255 near I-80 Exit 101. Land uses in the development are primarily warehousing/logistics centers and would result in impactful traffic, particularly freight traffic, which should be considered in subsequent ROPs if the project moves forward.



Williamsport MPO

A county-owned property, previously used as a landfill, has been sold to build a manufacturing facility which will bring approximately 150 employees to the site, located on US 15 south of Williamsport. Another planned development within Williamsport is a proposed sports facility to be located north of I-180 and west of Maynard Street. A potential driveway onto Maynard Street, given the proximity to the I-180 ramps, could greatly disturb traffic operations.

Northern Tier RPO

Finally, in Bradford County, there is a planned development of a liquified natural gas plant near Wyalusing. Progress is stalled for now, however this proposal should be monitored as it would likely bring significant increases in truck traffic to the area.

New ROP Needs and Projects

During the stakeholder engagement process for this interim update, a number of new issues and needs were discussed. These locations were reviewed and, where applicable, new ROP projects have been drafted for consideration. These projects have not undergone the data-heavy prioritization process which was used during the major update in 2018. Therefore, these projects should be considered alongside, but not in lieu of, projects previously included.

In total, 16 new projects have been included in this interim ROP update. They are summarized in **Table 2**. The projects include additional ITS needs, traffic signal improvement corridors, fiber optic communications deployment, and safety systems such as variable speed displays and dynamic curve warning. Project summary sheets have also been included as attachments. Projects are numbered sequentially for referencing, but no hierarchy should be assumed from the order given. No quantitative or qualitative prioritization was completed during this interim update. Prioritization can be revisited during a subsequent major ROP update. One previously documented project, LT-11 (PA-54 Traffic Signal Improvements), has also been updated to include expanded scope. An updated project summary sheet has been included for this project, supplanting the previous summary provided in the 2018 ROP. Revisions to the original project scope are noted in red text. Cost estimates for this interim update generally follow the approach utilized in subsequent ROPs for the Western and Eastern Regions. This approach places projects into one of four cost categories, as outlined in **Figure 1**. One exception is IU.06 (PA-879 Signal Improvements) which has a more exact cost as it was recently submitted for Automated Red Light Enforcement (ARLE) funding.

FIGURE 1: COST ESTIMATE CATEGORIES

\$	\$\$	\$\$\$	\$\$\$\$		
<\$500k	\$500k - \$2M	\$2M - \$10M	\$10M+		



TABLE 2: INTERIM UPDATE ROP PROJECT ADDITIONS

	TABLE 2: INTE	IN OPDATE KOF FROJECT ADDITI					
Project #	Project	Stakeholders	Planned Improvements				
IU.01	PA-150 ICM	PennDOT 2-0; Centre MPO	Traffic Signal Improvements, CCTV, Type A DMS				
IU.02	College Twp. Signal Improvements	PennDOT 2-0; Centre MPO	Traffic Signal Improvements, CCTV, Type A DMS				
IU.03	DuBois Fiber Deployment	PennDOT 2-0; North Central RPO	Fiber Backbone				
IU.04	I-80 VSL Pilot	PennDOT 2-0; North Central RPO	Variable Speed Displays				
IU.05	North Central ITS	PennDOT 2-0; North Central RPO	CCTV, DMS, RWIS				
IU.06	PA-879 Signal Improvements	PA-879 Signal Improvements PennDOT 2-0; North Central RPO					
IU.07	PA-655 Signal Improvements	PennDOT 2-0; SEDA-COG MPO	Traffic Signal Improvements				
IU.08	US 220 Corridor ITS	PennDOT 2-0; SEDA-COG MPO	CCTV, Type A DMS				
IU.09	US 15 Corridor ITS	PennDOT 3-0; Northern Tier RPO	CCTV, DMS				
IU.10	CSVT Signal Improvements	PennDOT 3-0; SEDA-COG MPO	Traffic Signal Improvements				
IU.11	Middleburg Signal Improvements	PennDOT 3-0; SEDA-COG MPO	Traffic Signal Improvements				
IU.12	Montoursville Signal Improvements	Penniju i 3-u. Williamshort WPU					
IU.13	Third Street Signal Improvements	PennDOT 3-0; Williamsport MPO	Traffic Signal Improvements				
IU.14	I-70 Curve Warning	PennDOT 9-0; Southern Alleghenies RPO	Dynamic Curve Warning				
IU.15	I-70 ITS Gaps	PennDOT 9-0; Southern Alleghenies RPO	CCTV, DMS				
IU.16	Pleasantville ITS	Type A DMS					



Previous Project Status



		PennDOT	Planning					Estimated Cos	t			
Project #	Project Name	District(s)	Partner	Priority Area	Project Location	Planned Improvements	Stakeholders	(Capital)	Timing	Project Status	Funding Source	Notes
LT-01	I-80 ICM (Exit 232 to 241) + Parallel Corridor Improvements	3	SEDA-COG	Transportation System Safety	I-80/US 11/PA-42, Bloomsburg	DMS, Integrated Corridor Management, Traffic Signal Improvements	PennDOT 2-0/3-0; SEDA-COG MPO	\$ 4,402,0	00 Long-Term	Partial Progress		3 Signals being replaced on East St in Bloomsburg as part of the SR 11-114 Project which started in April of this year. These will be tied into the maxview. An ARLE has been granted to Bloomsburg to replace controller cabinets at the rest of the signals in Bloomsburg and tie them into Maxview. the design kickoff meeting for that will happen in mid June. Also looking at adding a CCTV and a DMS in the WB direction at exit 232 (Buckhorn interchange).
LT-02	I-80/I-99 Fiber Backbone	2,3,9	various	Communications Network	various	Fiber Backbone	PennDOT 2-0/3-0/9-0; Centre MPO; North Central RPO; SEDA-COG MPO; Altoona MPO; Southern Alleghenies RPO	\$ 41,600,0	00 Long-Term	Documented	MPMS 112320 MPMS 3142 MPMS 74910/109243 MPMS 112324 MPMS 112323 (included in 2021 SEDA-COG LRTF MPMS 112374/112376 MPMS 112374/112376	P)
LT-03	I-80 ICM (Exit 97 to 101) + Parallel Corridor Improvements	2	North Central	Transportation System Safety	I-80/US 219/PA-255, DuBois	DMS, Integrated Corridor Management, Traffic Signal Improvements	PennDOT 2-0; North Central RPO	\$ 604,00	00 Long-Term	In Design	TSMO Funding Initiative	
LT-04	I-180 Interchange Improvements	3	Williamsport	Transportation System Safety	I-180, Williamsport	Queue Detection, Traffic Signal Improvements	PennDOT 3-0; Williamsport MPO	\$ 76,00	00 Long-Term	Documented		D3 continuing to encourage municaplity to submit for funding
LT-05	I-99/US 322 ICM (Atherton Street)	2	Centre	Transportation System Safety	I-99/US 322/SR 3014, State College	Traffic Signal Improvements, CCTV, DMS, Integrated Corridor Management	PennDOT 2-0; Centre MPO	\$ 1,536,0	00 Long-Term	In Design	TSMO Funding Initiative	
LT-06	I-80 ICM (Exit 111 to 123)	2	North Central	Transportation System Safety	I-80/PA-153/US 322/PA- 879/PA-970	Integrated Corridor Management, DMS	PennDOT 2-0; North Central RPO	\$ 550,00	00 Long-Term	Programmed	HSIP MPMS 93330	Anticipated 2027 letting for SR 0153-N46
LT-07	I-80 ICM (Exit 173 to 185)	2	SEDA-COG	Transportation System Safety	I-80/PA-64/PA-477	Integrated Corridor Management	PennDOT 2-0; SEDA-COG MPO	\$ 1,169,0	00 Long-Term	Partial Progress		Four signals on PA-64 near I-80 were upgraded - just need to connecto to the network for UCC. Nearby CCTV to connect to for all 5 signals on PA-64.
LT-08	PA-56 Signal Improvements	9	Johnstown	Traffic Signals	PA-56, near US 219	Traffic Signal Improvements	PennDOT 2-0/9-0; Johnstown MPO	\$ 755,00	00 Long-Term	Complete	CMAQ	
LT-09	US 220-Business Signal Improvements	9	Altoona	Traffic Signals	US 220-Business/Plank Road	CCTV, Integrated Corridor Management, Traffic Signal Improvements	PennDOT 2-0/9-0; Altoona MPO	\$ 3,100,0	00 Long-Term	In Construction		
LT-10	Central Region Dynamic Curve Warning	2,3,9	various	Transportation System Safety	various	Dynamic Curve Warning	PennDOT 2-0/3-0/9-0; Centre MPO; SEDA- COG MPO; Altoona MPO; Johnstown MPO; Southern Alleghenies RPO	\$ 1,775,0	00 Long-Term	Documented		
LT-11	PA-54 Signal Improvements	3	SEDA-COG	Traffic Signals	PA-54, Danville	Traffic Signal Improvements, CCTV, DMS	PennDOT 2-0/3-0; SEDA-COG MPO	\$ 2,795,0	00 Long-Term	Partial Progress		Signal system retimed. Congestion still an issue. No ITS devices planned at this time. Consider extending signal improvement scope to include US 11 intersections with State Hospital Dr and with Woodbine Ln. Consider extending scope to include considering removal of existing signal at intersection of US-11 intersection with Mill St., conversion of Mill St. to Right-in/Right-out. Consider addition of CCTV cameras for US-11/PA 54 intersection and PA 54/SR 4001 intersection at south end of Danville River Bridge.
LT-12	Central Region DMS Gaps	2,3,9	various	Traveler Information	various	DMS	PennDOT 2-0/3-0/9-0; Centre MPO; SEDA- COG MPO; Altoona MPO; Southern Alleghenies RPO	\$ 3,774,0	00 Long-Term	Partial Progress	TSMO Funding Initiative I-70 MPMS 112704	TFI funded Altoona MPO and Southern Alleghenies RPO devices. I-70 DMS in construction Some boards will be added to Atherton project.
LT-13	PA-36 Signal Improvements	9	Altoona	Traffic Signals	PA-36, Roaring Spring to I-99	Traffic Signal Improvements	PennDOT 2-0/9-0; Altoona MPO	\$ 185,00	0 Long-Term	Documented		
LT-14	US 6 Corridor ITS	3	Northern Tier	Traveler Information	various	DMS, CCTV	PennDOT 2-0/3-0; Northern Tier RPO	\$ 2,581,0	00 Long-Term	Documented		
LT-15	PA-150 Signal Improvements	2	SEDA-COG	Traffic Signals	PA-150 (Hogan Blvd), near Mill Hall	Traffic Signal Improvements	PennDOT 2-0; SEDA-COG MPO	\$ 175,00	00 Long-Term	Documented		coordinate with current multimodal study
LT-16	Sayre Signal Improvements	3	Northern Tier	Traffic Signals	US 220 Ramps/SR 1069, Sayre	Traffic Signal Improvements	PennDOT 2-0/3-0; Northern Tier RPO	\$ 210,00	00 Long-Term	Partial Progress		Safety study is currently in progress to improve the SR220/4022 interchange. Looking at replacing the signal at 4022/1069 with a roundabout and changing on/off ramp geometrics.
LT-17	PA-144 Truck Enforcement	2	Centre	Transportation System Safety	PA-144, west of Centre Hall	Automated Truck Enforcement	PennDOT 2-0; Centre MPO; PA State Police	\$ 730,00	0 Long-Term	Documented		
ST-01	CSVT ICM	3	SEDA-COG	Transportation System Safety	US 11/US 15/PA-61/PA-147	Integrated Corridor Management, TIM Team	PennDOT 2-0/3-0; SEDA-COG MPO; Local Municipalities; Emergency Personnel	\$ 5,442,0	00 Short-Term	Programmed	TYP	anticipated 2027
ST-02	I-80/I-99 Existing CCTV Replacements	2,9	various	Traveler Information	various	сстv	PennDOT 2-0/9-0; Centre MPO; Altoona MPO	\$ 110,00	0 Short-Term	Partial Progress		D-9 portion completed.
ST-03	Breezewood ICM	9	Southern Alleghenies	Transportation System Safety	I-70/I-76 (PA Turnpike)/US 30	Integrated Corridor Management	PennDOT 2-0/9-0; Southern Alleghenies RPO	\$ 155,00	0 Short-Term	In Construction		
ST-04	I-80 ICM (Exit 147 to 158)	2	Centre	Transportation System Safety	I-80/PA-144/PA-150	Integrated Corridor Management, Variable Speed Displays	PennDOT 2-0; Centre MPO	\$ 3,679,0	00 Short-Term	Documented		

		D. DOT	Diam'r.		ı			F. C.				ı	
Project #	Project Name	PennDOT District(s)	Planning Partner	Priority Area	Project Location	Planned Improvements	Stakeholders	(Capit	ated Cost tal)	Timing	Project Status	Funding Source	Notes
ST-05	US 22 Queue Detection	9	Johnstown	Transportation System Safety	US 22 Eastbound, near US 219	Queue Detection	PennDOT 2-0/9-0; Johnstown MPO	\$		Short-Term	Documented		Existing Queue preemption was removed. Traffic signal equipment at US 22 and Mini Mall Rd was replaced. New stop bar radar detection and advanced radar detection were installed. New signal timing was also implemented and signal is operating efficiently. Monitor crash data to determine continued project need.
ST-06	I-80 CCTV Gaps	2,3	SEDA-COG	Traveler Information	various	ССТУ	PennDOT 2-0/3-0; SEDA-COG MPO	\$	245,000	Short-Term	Partial Progress		CCTV to be installed at the Danville interchange along with highway lighting. Let date sometime in 2022.
ST-07	I-80 TIM Team	2,3	various	Incident and Emergency Management	I-80 corridor	TIM Team	PennDOT 2-0/3-0; Centre MPO; North Central RPO; SEDA-COG MPO; Local Municipalities; Emergency Personnel	\$	20,000	Short-Term	Partial Progress		Stage 1 complete - meeting with PSP and emergency responders (Clearfield County)
ST-08	US 219/Elton Road Queue Preemption	9	Johnstown	Traffic Signals	US 219 SB Off-Ramp at Elton Road	Traffic Signal Improvements	PennDOT 2-0/9-0; Johnstown MPO	\$	60,000	Short-Term	Documented		Other issues along Elton Rd - recent study completed. Refer to study and ensure TSMO-related recommendations are accounted for in ROP project.
ST-09	Philipsburg Signal Improvements	2	Centre	Traffic Signals	Philipsburg Borough	Traffic Signal Improvements	PennDOT 2-0; Centre MPO	\$	325,000	Short-Term	Partial Progress		In construction for 3 of 5 intersections. Will have Unified Command/Control
ST-10	I-80 Existing HAR Replacements	2	various	Traveler Information	various	Replace HAR	PennDOT 2-0; Centre MPO; North Central RPO; SEDA-COG MPO	\$	1,100,000	Short-Term	Partial Progress		Received upgraded parts from PTC. Mntc contract looking into solutions. Working with Central Office/511 on future information dissemination.
ST-11	Existing DMS Retrofit - Centre County	2	Centre	Traveler Information	I-99/US 322, Port Matilda	DMS	PennDOT 2-0; Centre MPO	\$	105,000	Short-Term	Documented		DMS 3 will be completed 114393. DMS 4 - hoping to get antiquated funding for next year
ST-12	US 322, Philipsburg to I-99 ITS	2	Centre	Traveler Information	US 322, west of I-99	Variable Speeds, CCTV, RWIS	PennDOT 2-0; Centre MPO	\$	2,300,000	Short-Term	Documented		
ST-13	I-80 Slow Vehicle Warning	2	North Central	Transportation System Safety	I-80 MM 120 to 111	Slow Vehicle Warning	PennDOT 2-0; North Central RPO	\$	1,010,000	Short-Term	Documented		
ST-14	I-99 TIM Team	2,9	various	Incident and Emergency Management	I-99 corridor	TIM Team	PennDOT 2-0/9-0; Centre MPO; Altoona MPO; Southern Alleghenies MPO; Local Municipalities; Emergency Personnel	\$	20,000	Short-Term	Documented		
ST-15	US 322 Slow Vehicle Warning	2	SEDA-COG	Transportation System Safety	US 322, Seven Mountains	Slow Vehicle Warning	PennDOT 2-0; SEDA-COG MPO	\$	342,000	Short-Term	Documented		
ST-16	I-99 CCTV Gaps	2	Centre	Traveler Information	various	ссту	PennDOT 2-0; Centre MPO	\$	700,000	Short-Term	Documented		some antiquated funding has been available. CCTV 1 (Bald Eagle) was captured.
ST-17	Existing Bridge De-Icing Retrofit	2	various	Transportation System Safety	various	Bridge De-icing	PennDOT 2-0; Centre MPO; North Central RPO	\$	610,000	Short-Term			Maintenance recently completed. Likely upgrading parts on existing systems. Long-term plan to possibly replace systems.
ST-18	I-99 RWIS	2	Centre	Traveler Information	I-99 at Skytop	CCTV, RWIS	PennDOT 2-0; Centre MPO	\$	245,000	Short-Term	Documented		existing power/comm is available at location.
ST-19	US 15 to I-180 Dynamic Curve Warning	3	Williamsport	Transportation System Safety	US 15 SB, prior to I-180	Dynamic Curve Warning	PennDOT 2-0/3-0; Williamsport MPO	\$	262,000	Short-Term	Documented		Recently had a string of truck crashes which has put this back on the radar. Internally, traffic has been looking at adding a DMS with radar and speed display system and sequential curve warning system.
ST-20	Central Region CCTV Gaps	2,9	various	Traveler Information	various	ССТУ	PennDOT 2-0/9-0; North Central RPO; Altoona MPO	\$	462,000	Short-Term	Documented		
ST-21	Existing DMS Retrofit - District 9-0	9	various	Traveler Information	various	DMS	PennDOT 2-0/9-0; Altoona MPO; Johnstown MPO; Southern Alleghenies RPO	\$	352,000	Short-Term	In Construction	TSMO Funding Initiative (MPMS 112704)/ Antiquated Devices (MPMS 114493)	TFI funded Southern Alleghenies RPO devices (now complete). Altoona devices complete.
ST-22	Existing DMS Retrofit - McKean County	2	North Central	Traveler Information	US 219, near Bradford	DMS	PennDOT 2-0; North Central RPO	\$	105,000	Short-Term	Complete	Antiquated Device funding	
ST-23	US 22/322 RWIS	2	SEDA-COG	Traveler Information	US 22/322, near Thompsontown	RWIS	PennDOT 2-0; SEDA-COG MPO	\$	135,000		Documented		
ST-24	PA-350 RWIS	2	Centre	Traveler Information	PA-350, west of Bald Eagle	RWIS	PennDOT 2-0; Centre MPO	\$	135,000	Short-Term	Documented		
ST-25	Special Event Use of Portable DMS	2,3,9	various	Traveler Information	various	Portable DMS	PennDOT 2-0/3-0/9-0; Centre MPO; North Central RPO; SEDA-COG MPO; Altoona MPO	\$	250,000	Short-Term	Documented		

Updated ROP Projects



LT-11: PA-54 Traffic Signal Improvements

PROJECT DESCRIPTION AND SCOPE: This signal improvement project includes upgrades at 9 signalized intersections along US 11 and PA-54 in Danville. This will include full replacements of signal equipment at each intersection, including upgraded signal controllers to allow for command/control functionality. This project also includes 2 HD CCTV cameras, 1 full-color standard DMS, and 1 full-color Type A DMS. Study potential conversion of Mill St. to right-in/right-out at US 11 with removal of the traffic signal or use of blank-out signs. Consider development of local signing district to improve wayfinding to medical, educational, industrial, and commercial destinations in the Danville area.

STAKEHOLDERS: PennDOT 2-0 and 3-0; SEDA-COG MPO

Life Cycle: 10-15 years

PROJECT TYPE: Deployment LEVEL OF EFFORT: Moderate

TECHNOLOGY COMPONENTS (if applicable): Traffic Signal Systems; DMS System; CCTV System

Prerequisites and Dependencies: N/A

PERFORMANCE MEASURES: Improved Travel Time Ratio; Reduced Bottleneck Delay Surrogate; Improved Incident Response Time

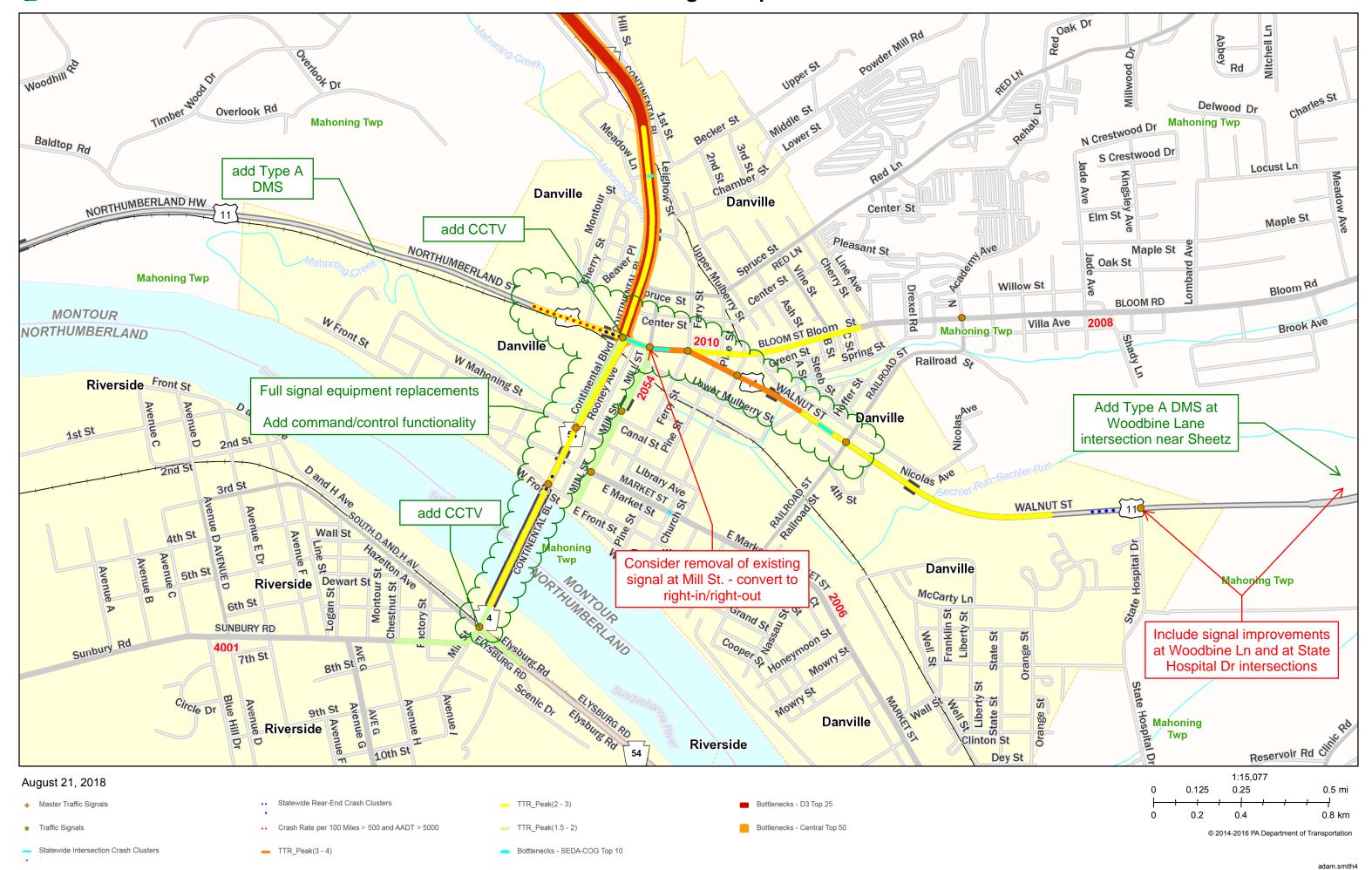
BENEFITS: Improved traffic flow and reduced congestion along an important arterial running through Danville.

OTHER CONSIDERATIONS AND ISSUES: Green Light-Go application submitted to improve US 11/State Hospital Dr intersection and extend Liberty St to US 11, adding an additional traffic signal. This work is related to Danville Area School District plan to relocate middle school operations.

For potential signal removal at US 11/Mill St., consider operational effects during closures in adjacent Continental Blvd.



LT-11: PA-54 Traffic Signal Improvements



New ROP Projects



IU-01: PA-150 ICM

PROJECT DESCRIPTION AND SCOPE: Upgrade traffic signal controllers as necessary in order to allow for command/control functionality and performance measures at five intersections along the PA-150 corridor in Benner and Spring Townships between I-99 and Bellefonte. Also consider installation of CCTV cameras and Type A DMS, as needed.

STAKEHOLDERS: PennDOT 2-0; Centre County MPO

ESTIMATED SCHEDULE: 1-3 years **ESTIMATED COSTS:** \$\$

Life Cycle: 10-15 years

PROJECT TYPE: Deployment LEVEL OF EFFORT: Moderate

TECHNOLOGY COMPONENTS (if applicable): CCTV System; DMS System; Traffic Signal Systems

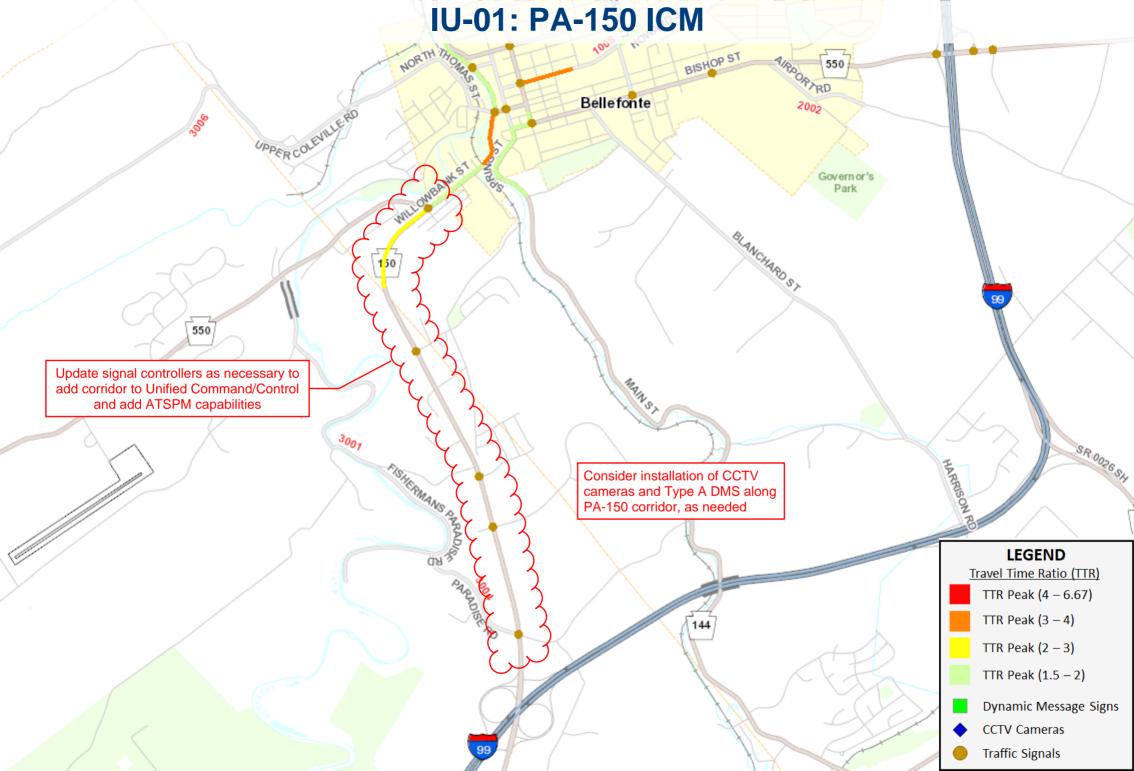
PREREQUISITES AND DEPENDENCIES: N/A

PERFORMANCE MEASURES: Improved Travel Time Ratio; Reduced Bottleneck Delay Surrogate; Reduced Rear End Crash Rate

BENEFITS: Improved traffic flow and reduced congestion along an important signalized corridor within the region.

OTHER CONSIDERATIONS AND ISSUES: Considerable development activity, including retail and housing, has occurred along the PA-150 corridor. Multiple traffic impact studies have been completed for commercial and residential developments in the corridor. Traffic volume and congestion levels are expected to increase and impact traffic signal operations.





IU-02: College Twp. Signal Improvements

PROJECT DESCRIPTION AND SCOPE: Upgrade traffic signal controllers as necessary in order to allow for command/control functionality and performance measures along the PA-26 and PA-150 corridors in College Township (11 intersections). Consider installation of ramp preemption at the PA-26 interchange with US 322. Also consider installation of CCTV cameras and Type A DMS, as needed.

STAKEHOLDERS: PennDOT 2-0; Centre County MPO

ESTIMATED SCHEDULE: 1-3 years **ESTIMATED COSTS:** \$\$

Life Cycle: 10-15 years

PROJECT TYPE: Deployment **LEVEL OF EFFORT:** Moderate

TECHNOLOGY COMPONENTS (if applicable): CCTV System; DMS System; Traffic Signal Systems

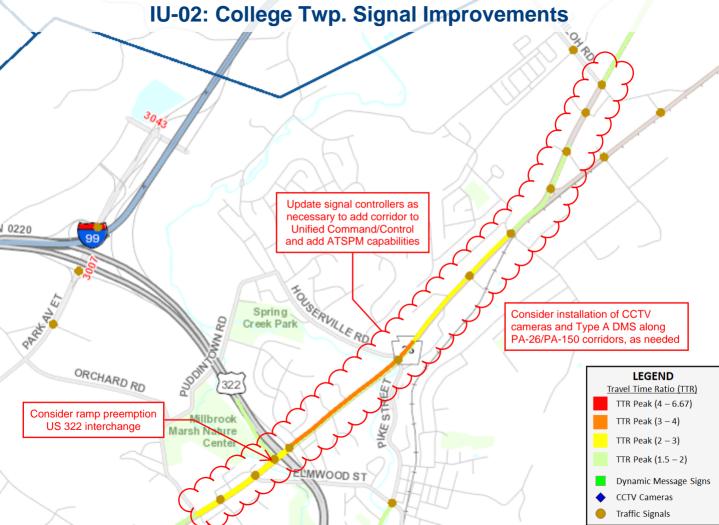
PREREQUISITES AND DEPENDENCIES: N/A

PERFORMANCE MEASURES: Improved Travel Time Ratio; Reduced Bottleneck Delay Surrogate; Reduced Rear End Crash Rate

BENEFITS: Improved traffic flow and reduced congestion along an important signalized corridor within the region.

OTHER CONSIDERATIONS AND ISSUES: Considerable development activity has occurred along the PA-26 corridor. Traffic volume and congestion levels are expected to increase and impact traffic signal operations. Large casino development planned for former mall site in 2022.





IU-03: DuBois Fiber Deployment

PROJECT DESCRIPTION AND SCOPE: Installation of fiber optic backbone along the US 219/PA-255 corridors through the DuBois area.

STAKEHOLDERS: PennDOT 2-0; North Central RPO

ESTIMATED SCHEDULE: 4+ years

ESTIMATED COSTS: \$\$\$

Life Cycle: 10-15 years

PROJECT TYPE: Deployment LEVEL OF EFFORT: Complex

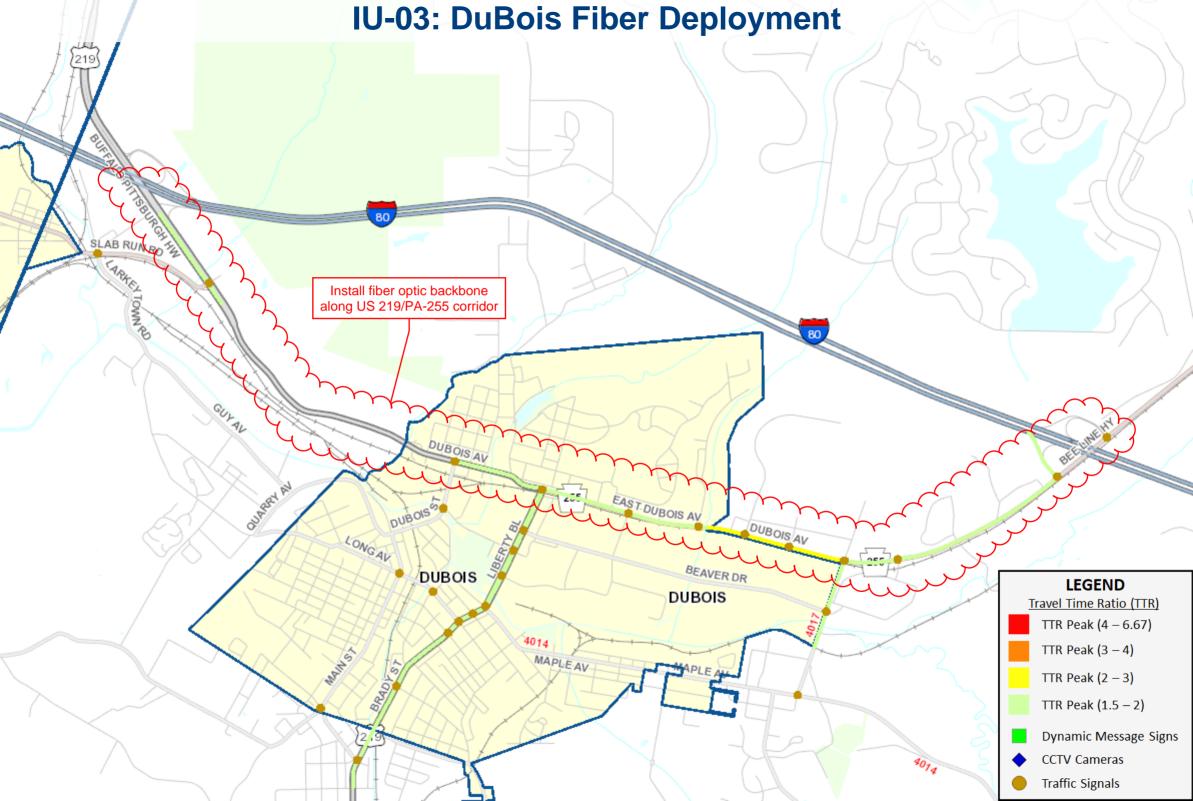
TECHNOLOGY COMPONENTS (if applicable): Communications Infrastructure

PREREQUISITES AND DEPENDENCIES: Project LT-03 is currently under design and will install ITS and signal improvements along these corridors. Project should also be coordinated with LT-02 (I-80/I-99 Fiber Backbone) as this project would install fiber west along I-80 to DuBois.

PERFORMANCE MEASURES: Number of Miles of Installed Fiber Optic Cable

BENEFITS: A fiber optic backbone along this key corridor would increase connectivity and greatly increase the ability of the Department to expand their deployment of ITS, connected vehicles, and other emerging transportation technology.





IU-04: I-80 VSL Pilot

PROJECT DESCRIPTION AND SCOPE: Install Variable Speed Displays along I-80 between Mile Markers 111-120. This would serve as a pilot for further Variable Speed deployment along the I-80 corridor.

ESTIMATED SCHEDULE: 4+ years

ESTIMATED COSTS: \$\$\$

Life Cycle: 10-15 years

PROJECT TYPE: Deployment

LEVEL OF EFFORT: Moderate

TECHNOLOGY COMPONENTS (if applicable): Variable Speed Limit System

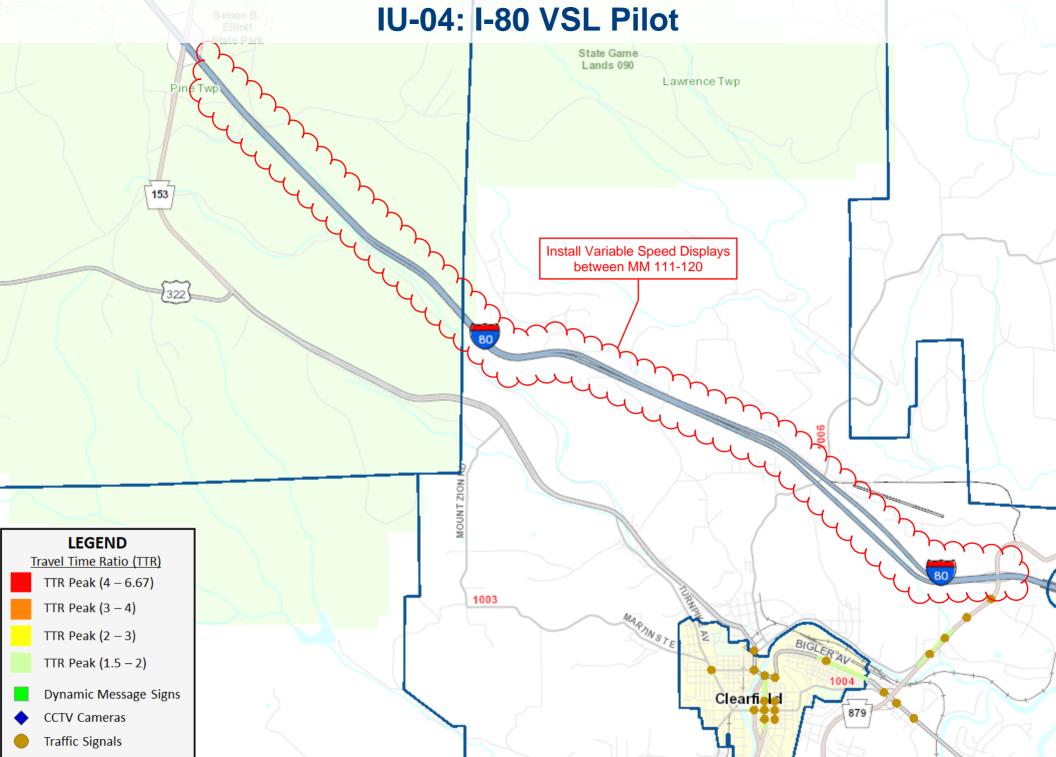
PREREQUISITES AND DEPENDENCIES: N/A

PERFORMANCE MEASURES: Improved Travel Time Ratio; Reduced Rear End Crash Rate

BENEFITS: Improved traffic flow and reduced congestion along an important interstate corridor within the region.

OTHER CONSIDERATIONS AND ISSUES: N/A





IU-05: North Central ITS

PROJECT DESCRIPTION AND SCOPE: Install/upgrade the following ITS devices in the North Central RPO region:

- Install CCTV camera on PA-153 at Boone Mountain
- Install CCTV camera at Lantz Corners (US 219/US 6 intersection)
- Install CCTV cameras and possible DMS at PA-255/PA-153 intersection
- Install DMS on US 322 westbound approaching US 219 (prior to Shaffer Rd)
- Upgrade existing RWIS at I-80 MM 111 to include grit factor measurement capability

ESTIMATED SCHEDULE: 1-3 years

ESTIMATED COSTS: \$\$

Life Cycle: 10-15 years

PROJECT TYPE: Deployment

LEVEL OF EFFORT: Moderate

TECHNOLOGY COMPONENTS (if applicable): CCTV System; DMS System; RWIS System

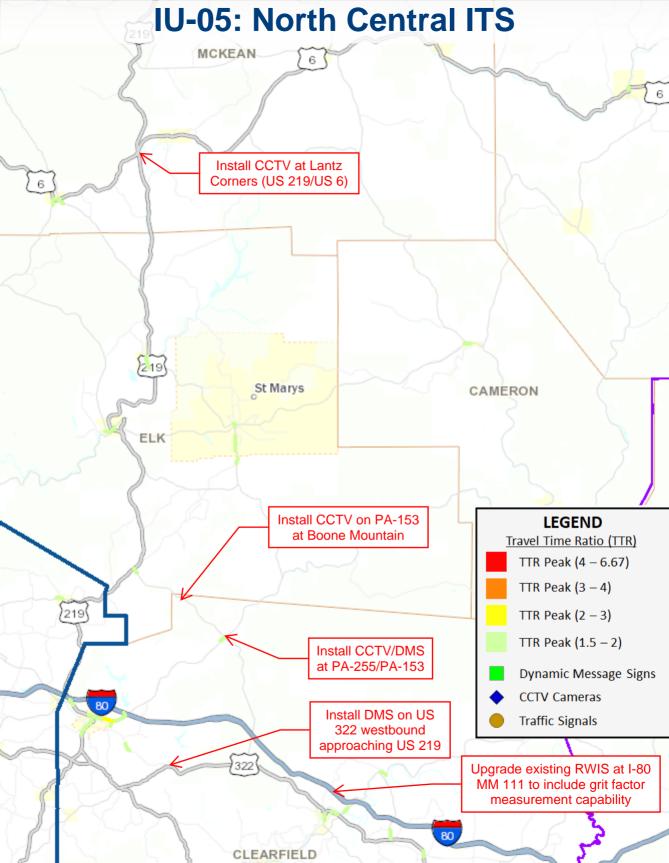
PREREQUISITES AND DEPENDENCIES: N/A

PERFORMANCE MEASURES: Improved Incident Response Time; Improved Travel Time Ratio

BENEFITS: Fill in gaps in camera coverage and traveler information to improve incident response and congestion monitoring from the RTMC at key locations in the North Central region.

OTHER CONSIDERATIONS AND ISSUES: N/A





IU-06: PA-879 Signal Improvements

PROJECT DESCRIPTION AND SCOPE: South of I-80 in Lawrence Township, connect four traffic signals along PA-879 to the command and control network via existing CCTV camera at I-80 Exit 120 interchange. Upgrade signal controllers as necessary. Upgrade detection to infrared video.

STAKEHOLDERS: PennDOT 2-0; North Central RPO

ESTIMATED SCHEDULE: 1-3 years **ESTIMATED COSTS:** \$300,000

Life Cycle: 10-15 years

PROJECT TYPE: Deployment **LEVEL OF EFFORT:** Moderate

TECHNOLOGY COMPONENTS (if applicable): Traffic Signal Systems

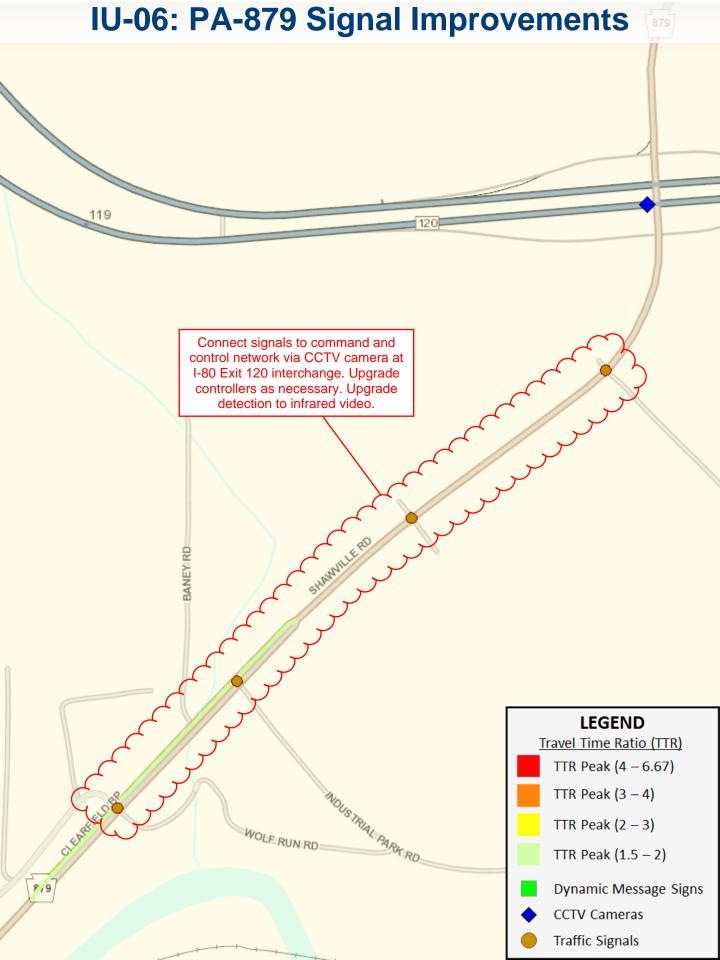
PREREQUISITES AND DEPENDENCIES: N/A

PERFORMANCE MEASURES: Improved Travel Time Ratio

BENEFITS: Improved traffic flow and reduced congestion along important signalized corridor in Lawrence Township.

OTHER CONSIDERATIONS AND ISSUES: Important corridor for I-80 detours. Potential landfill development occurring near corridor which would bring increased traffic.





IU-07: PA-655 Signal Improvements

PROJECT DESCRIPTION AND SCOPE: In Brown Township, connect four signalized intersections along PA-655 to the command and control network via an existing CCTV camera at the US 322 interchange. Upgrade signal controllers at the westbound US 322 ramps and at SR 1005 (Tea Creek Road) in order to allow for command and control functionality.

STAKEHOLDERS: PennDOT 2-0; SEDA-COG MPO

ESTIMATED SCHEDULE: 1-3 years

ESTIMATED COSTS: \$\$

Life Cycle: 10-15 years

PROJECT TYPE: Deployment LEVEL OF EFFORT: Moderate

TECHNOLOGY COMPONENTS (if applicable): Traffic Signal Systems

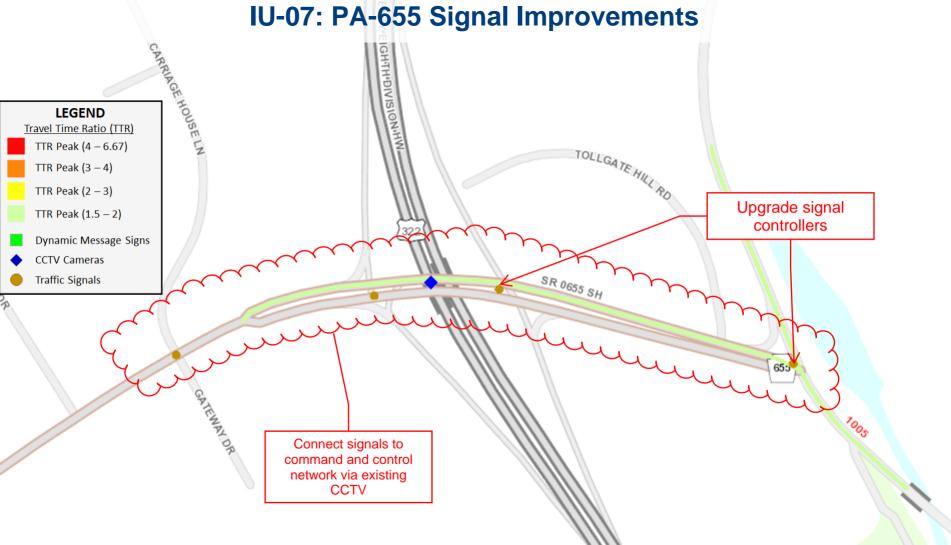
Prerequisites and Dependencies: N/A

PERFORMANCE MEASURES: Improved Travel Time Ratio

BENEFITS: Improved traffic flow and reduced congestion along important signalized corridor in Brown Township.

OTHER CONSIDERATIONS AND ISSUES: Increased development – Geisinger and Kish Bank.





IU-08: US 220 Corridor ITS

PROJECT DESCRIPTION AND SCOPE: Install CCTV cameras and Type A DMS along US 220 corridor, north and south of Mill Hall. CCTV cameras should be mounted onto the DMS.

STAKEHOLDERS: PennDOT 2-0; SEDA-COG MPO

ESTIMATED SCHEDULE: 1-3 years

Life Cycle: 10-15 years

PROJECT TYPE: Deployment

LEVEL OF EFFORT: Moderate

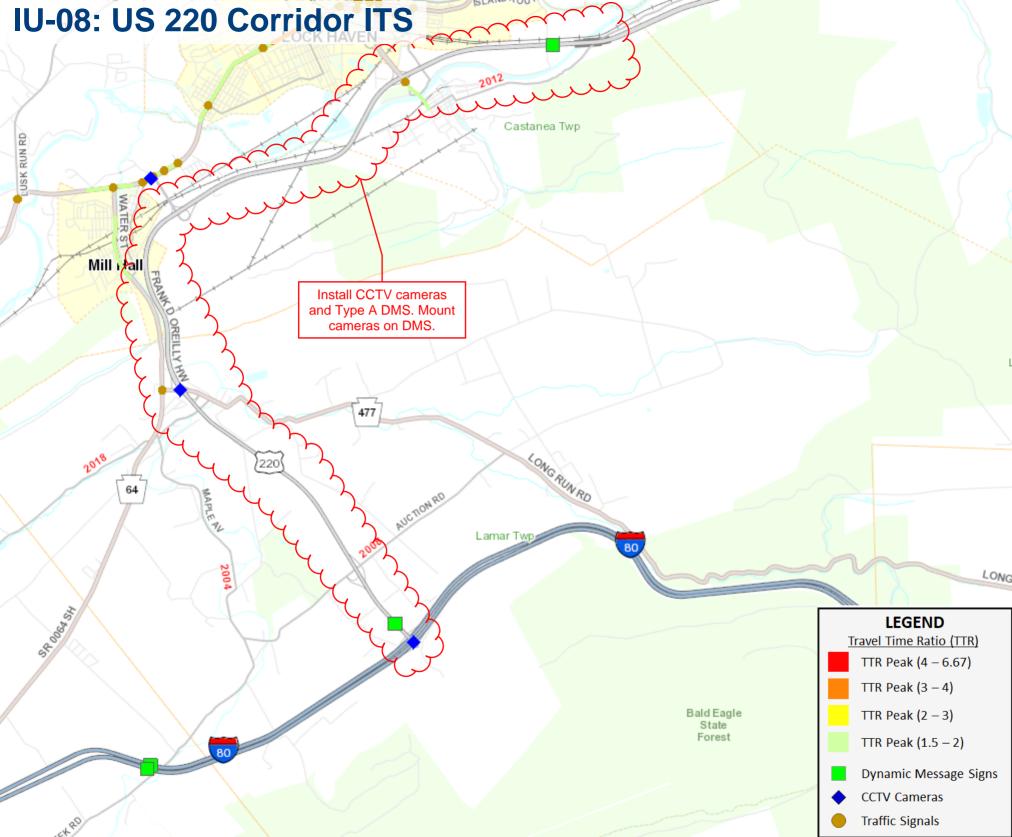
TECHNOLOGY COMPONENTS (if applicable): CCTV System; DMS System

PREREQUISITES AND DEPENDENCIES: N/A

PERFORMANCE MEASURES: Improved Incident Response Time; Improved Travel Time Ratio

BENEFITS: Fill in gaps in camera coverage and traveler information to improve incident response and congestion monitoring from the RTMC at key locations on the US 220 corridor.





IU-09: US 15 Corridor ITS

PROJECT DESCRIPTION AND SCOPE: Install CCTV cameras and Dynamic Message Signs at key locations along the US 15 corridor, between US 6 and Williamsport.

ESTIMATED SCHEDULE: 1-3 years

Life Cycle: 10-15 years

ESTIMATED Costs: \$\$

PROJECT TYPE: Deployment LEVEL OF EFFORT: Moderate

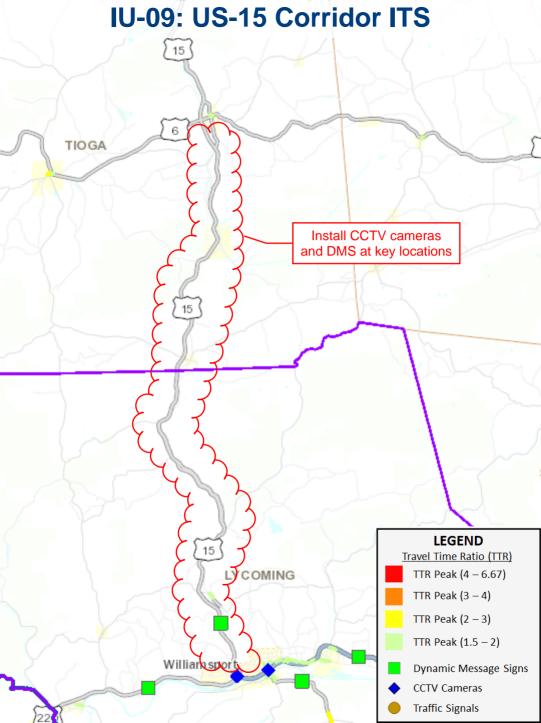
TECHNOLOGY COMPONENTS (if applicable): CCTV System; DMS System

PREREQUISITES AND DEPENDENCIES: N/A

PERFORMANCE MEASURES: Improved Incident Response Time; Improved Travel Time Ratio

BENEFITS: Fill in gaps in camera coverage and traveler information to improve incident response and congestion monitoring from the RTMC at key locations on the US 15 corridor.





IU-10: CSVT Signal Improvements

PROJECT DESCRIPTION AND SCOPE: Evaluate traffic signal operations along two corridors and complete retiming if necessary:

• US 15 – Smoketown Road/Moore Avenue to Ziegler Road (Lewisburg)

• US 11 – Duke Street to King Street (Northumberland)

ESTIMATED SCHEDULE: 1-3 years

Life Cycle: 10-15 years

PROJECT TYPE: Deployment

LEVEL OF EFFORT: Moderate

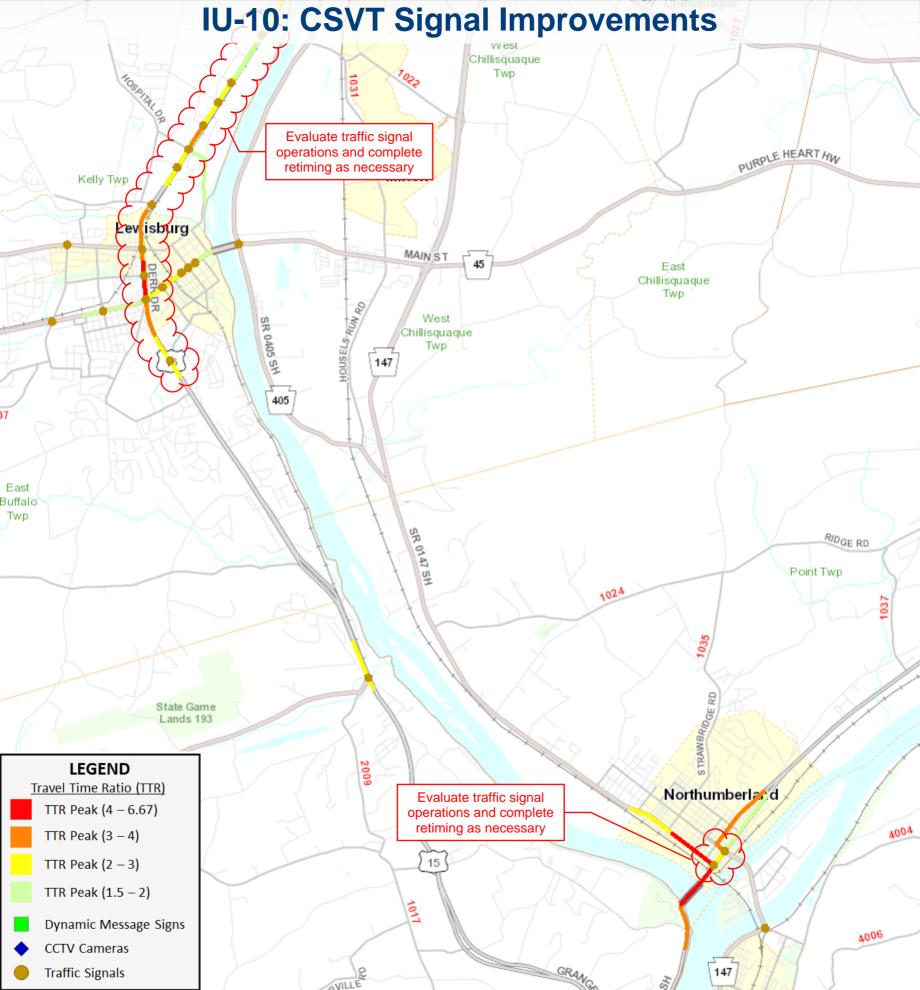
TECHNOLOGY COMPONENTS (if applicable): Traffic Signal Systems

PREREQUISITES AND DEPENDENCIES: N/A

PERFORMANCE MEASURES: Improved Travel Time Ratio

BENEFITS: Improved traffic flow and reduced congestion along important signalized corridors in the region. Mitigate potential effects of ongoing CSVT construction project.





IU-11: Middleburg Signal Improvements

PROJECT DESCRIPTION AND SCOPE: At the US 522/PA-104 intersection, upgrade traffic signal controller and detection to connect to Unified Command and Control network and allow for Automated Traffic Signal Performance Measures

ESTIMATED SCHEDULE: 1-3 years

Life Cycle: 10-15 years

PROJECT TYPE: Deployment

LEVEL OF EFFORT: Moderate

TECHNOLOGY COMPONENTS (if applicable): Traffic Signal Systems

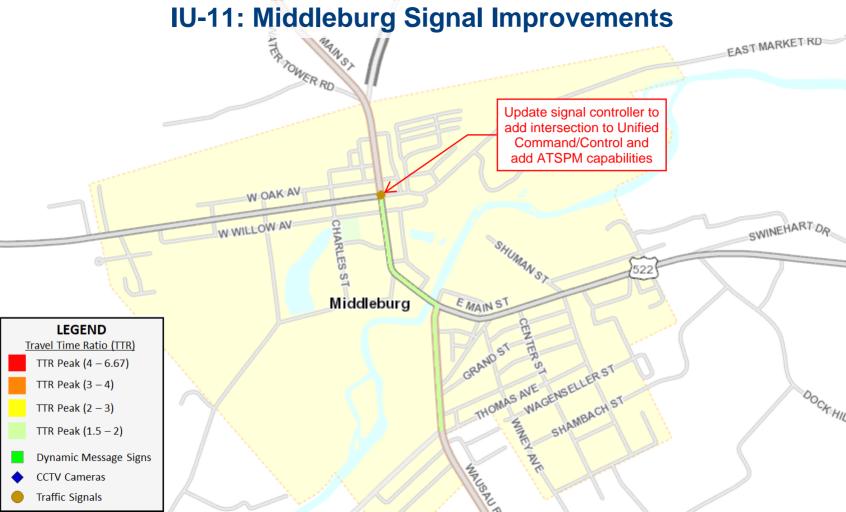
PREREQUISITES AND DEPENDENCIES: N/A

PERFORMANCE MEASURES: Improved Travel Time Ratio

BENEFITS: Improved traffic flow and reduced congestion through this key intersection in the region.

OTHER CONSIDERATIONS AND ISSUES: N/A





IU-12: Montoursville Signal Improvements

PROJECT DESCRIPTION AND SCOPE: Full equipment upgrade at the SR 2014 (Broad Street) intersections with Walnut Avenue and with Willow Street. Add corridor to the Unified Command/Control network.

STAKEHOLDERS: PennDOT 3-0; Williamsport MPO

ESTIMATED SCHEDULE: 1-3 years **ESTIMATED COSTS:** \$\$

Life Cycle: 10-15 years

PROJECT TYPE: Deployment LEVEL OF EFFORT: Moderate

TECHNOLOGY COMPONENTS (if applicable): Traffic Signal Systems

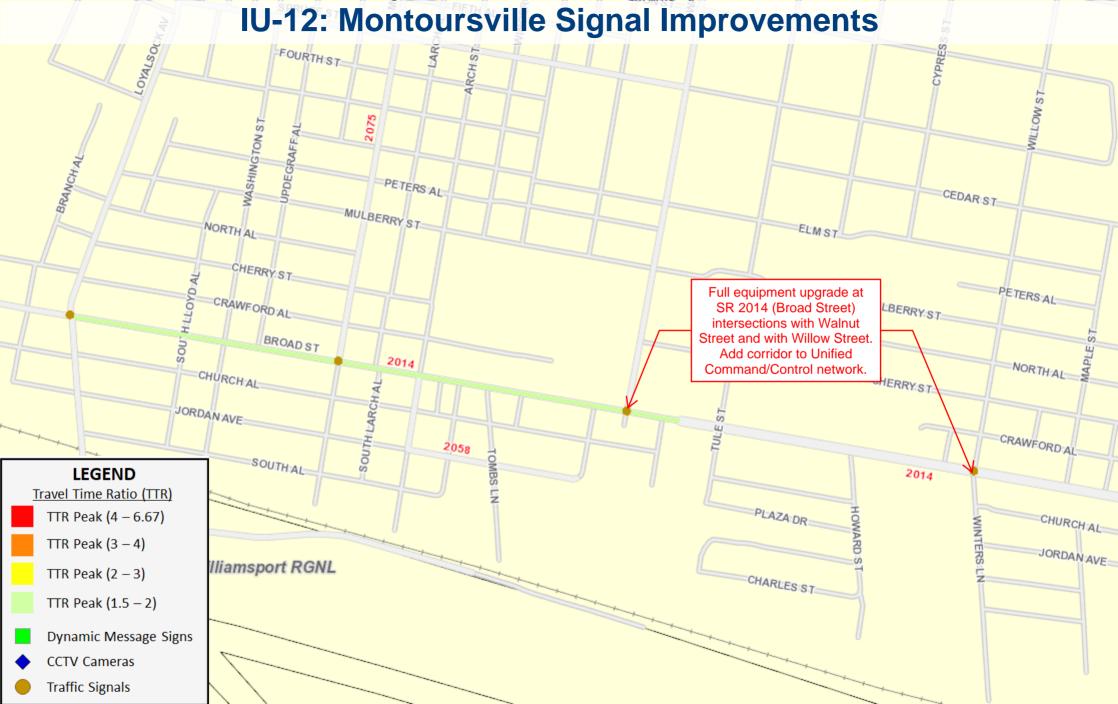
Prerequisites and Dependencies: N/A

PERFORMANCE MEASURES: Improved Travel Time Ratio

BENEFITS: Improved traffic flow and reduced congestion along an important signalized corridor within the region.

OTHER CONSIDERATIONS AND ISSUES: Coordinate with Montour Street Airport connector project (ECMS 110772).





IU-13: Third Street Signal Improvements

PROJECT DESCRIPTION AND SCOPE: Full signal equipment replacement and retiming along SR 2014 (Third St.) in Loyalsock Township. This includes seven intersections spanning from Country Club Road to Northway Road. In addition, also retime signal at Third St. and Shiffler Ave. Consider installation of CCTV cameras at Faxon interchange (I-180 Exit 25) and connection of traffic signals to the Unified Command and Control network via this camera.

STAKEHOLDERS: PennDOT 3-0; Williamsport MPO

ESTIMATED SCHEDULE: 1-3 years **ESTIMATED COSTS:** \$\$

Life Cycle: 10-15 years

PROJECT TYPE: Deployment **LEVEL OF EFFORT:** Moderate

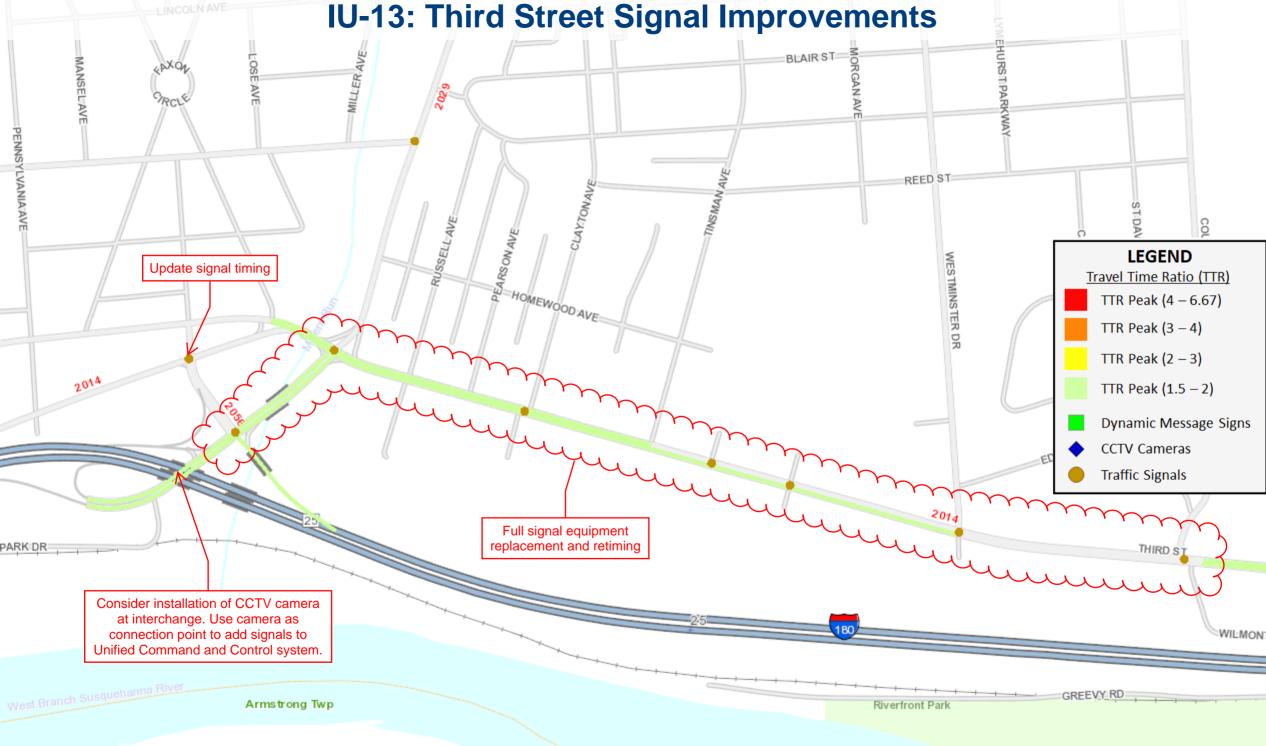
TECHNOLOGY COMPONENTS (if applicable): CCTV System; Traffic Signal Systems

Prerequisites and Dependencies: N/A

PERFORMANCE MEASURES: Improved Incident Response Time; Improved Travel Time Ratio

BENEFITS: Improved traffic flow and reduced congestion along an important signalized corridor within the region. Fill in gap in camera coverage to improve incident response and congestion monitoring from the RTMC at a key location on the I-180 corridor.





IU-14: I-70 Curve Warning

PROJECT DESCRIPTION AND SCOPE: Install Dynamic Curve Warning systems at the following noted curved road problem areas along I-70:

- Westbound at PA-643 overpass (Exit 156)
- Eastbound before and after PA-915 interchange (Exit 151)

Curve warning alerts will be broadcast via Dynamic Message Signs installed upstream of the curve locations.

ESTIMATED SCHEDULE: 1-3 years

Life Cycle: 10-15 years

PROJECT Type: Deployment

LEVEL OF EFFORT: Moderate

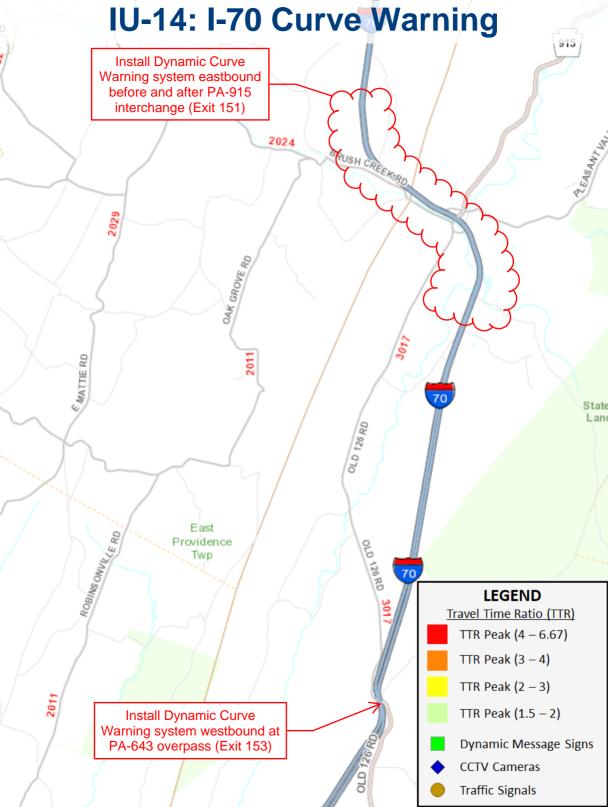
TECHNOLOGY COMPONENTS (if applicable): Dynamic Curve Warning System; DMS System

PREREQUISITES AND DEPENDENCIES: N/A

PERFORMANCE MEASURES: Reduced Curved Road Crashes

BENEFITS: Reduce crashes, particularly at high speeds, in the area of some of the most dangerous curves on the I-70 corridor.





IU-15: I-70 ITS Gaps

PROJECT DESCRIPTION AND SCOPE: Install CCTV cameras and Dynamic Message Signs along the I-70 corridor between the Maryland state line and Breezewood at key locations to be determined.

STAKEHOLDERS: PennDOT 9-0; Southern Alleghenies RPO

ESTIMATED SCHEDULE: 1-3 years **ESTIMATED COSTS:** \$\$

Life Cycle: 10-15 years

PROJECT TYPE: Deployment LEVEL OF EFFORT: Moderate

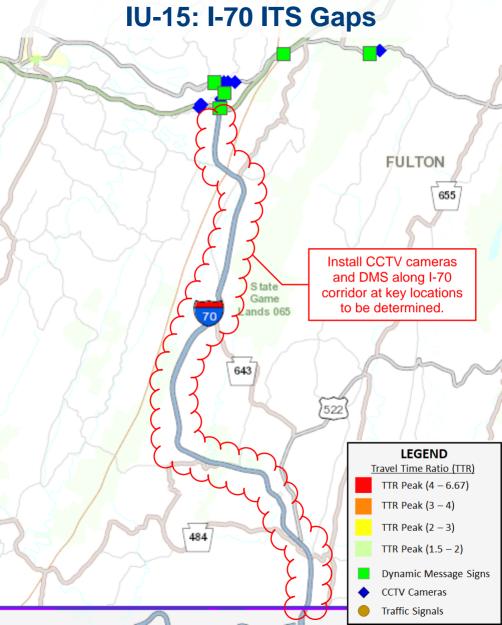
TECHNOLOGY COMPONENTS (if applicable): CCTV System; DMS System

PREREQUISITES AND DEPENDENCIES: N/A

PERFORMANCE MEASURES: Improved Travel Time Ratio; Improved Incident Response Time

BENEFITS: Improve incident response, congestion monitoring, and traveler information along I-70 Corridor. Improve monitoring of weather and roadway conditions.





IU-16: Pleasantville ITS

PROJECT DESCRIPTION AND SCOPE: Install Type A DMS westbound on PA-56 prior to PA-96 (Pleasantville Borough).

ESTIMATED SCHEDULE: 1-3 years

ESTIMATED COSTS: \$

Life Cycle: 10-15 years

PROJECT TYPE: Deployment

LEVEL OF EFFORT: Moderate

TECHNOLOGY COMPONENTS (if applicable): DMS System

PREREQUISITES AND DEPENDENCIES: N/A

PERFORMANCE MEASURES: Improved Travel Time Ratio

BENEFITS: Fill an important gap in traveler information in the region.

OTHER CONSIDERATIONS AND ISSUES: N/A



